

Expansion of Hong Kong International Airport into a Three-Runway System

Construction Phase Monthly EM&A Report No. 82 (For October 2022)

November 2022

Airport Authority Hong Kong

Mott MacDonald 3/F Manulife Place 348 Kwun Tong Road Kwun Tong Kowloon Hong Kong

T +852 2828 5757 mottmac.hk

Expansion of Hong Kong International Airport into a Three-Runway System

Construction Phase Monthly EM&A Report No. 82 (For October 2022)

November 2022

This Monthly EM&A Report No. 82 has been reviewed and certified by

the Environmental Team Leader (ETL) in accordance with

Condition 3.5 of Environmental Permit No. EP-489/2014.

In Kory

Certified by:

Terence Kong Environmental Team Leader (ETL) Mott MacDonald Hong Kong Limited

Date

14 November 2022



AECOM 12/F, Grand Central Plaza, Tower +852 3922 9797 fax 2, 138 Shatin Rural Committee Road, Shatin, Hong Kong 香港新界沙田鄉事會路138號新城 市中央廣場第2座12樓 www.aecom.com

+852 3922 9000 tel

Our Ref : 60440482/C/RMKY221114

By Email

Airport Authority Hong Kong HKIA Tower, 1 Sky Plaza Road Hong Kong International Airport Lantau, Hong Kong

Attn: Mr. Lawrence Tsui, Principal Manager, Environmental Compliance

14 November 2022

Dear Sir,

Contract No. 3102 **3RS Independent Environmental Checker Consultancy Services**

Submission of Monthly EM&A Report No. 82 (October 2022)

Reference is made to the Environmental Team's submission of the Monthly EM&A Report No. 82 under Condition 3.5 of the Environmental Permit No. EP-489/2014 certified by the ET Leader on 14 November 2022.

We would like to inform you that we have no adverse comment and verify the captioned submission in accordance with the requirement stipulated in Condition 3.5 of EP-489/2014.

Should you have any query, please feel free to contact the undersigned at 3922 9141.

Yours faithfully, AECOM Asia Co. Ltd.

Koyiji

Roy Man Independent Environmental Checker

Contents

Abb	oreviat	ions	1
Exe	ecutive	summary	3
1	Intro	duction	8
	1.1	Background	8
	1.2	Scope of this Report	8
	1.3	Project Organisation	8
	1.4	Summary of Construction Works	12
	1.5	Summary of EM&A Programme Red	quirements 12
2	Air (Quality Monitoring	16
	2.1	Action and Limit Levels	16
	2.2	Monitoring Equipment	16
	2.3	Monitoring Methodology	16
		2.3.1 Measuring Procedure	16
		2.3.2 Maintenance and Calibra	tion 17
	2.4	Summary of Monitoring Results	17
	2.5	Conclusion	17
3	Nois	e Monitoring	18
	3.1	Action and Limit Levels	18
	3.2	Monitoring Equipment	18
	3.3	Monitoring Methodology	19
		3.3.1 Monitoring Procedure	19
		3.3.2 Maintenance and Calibra	tion 19
	3.4	Summary of Monitoring Results	19
	3.5	Conclusion	20
4	Wat	er Quality Monitoring	21
	4.1	Action and Limit Levels	22
	4.2	Monitoring Equipment	22
	4.3	Monitoring Methodology	23
		4.3.1 Measuring Procedure	23
		4.3.2 Maintenance and Calibra	tion 23
		4.3.3 Laboratory Measurement	/ Analysis 24
	4.4	Summary of Monitoring Results	24
	4.5	Conclusion	24
5	Was	te Management	25
	5.1	25	

	5.2	Waste Management Status	25
	5.3	Marine Sediment Management	26
6	Chir	nese White Dolphin Monitoring	27
	6.1	Action and Limit Levels	27
	6.2	CWD Monitoring Transects and Stations	27
		6.2.1 Small Vessel Line-transect Survey	27
		6.2.2 Land-based Theodolite Tracking Survey	29
	6.3	CWD Monitoring Methodology	29
		6.3.1 Small Vessel Line-transect Survey	29
		6.3.2 Photo Identification	30
		6.3.3 Land-based Theodolite Tracking Survey	30
	6.4	Monitoring Results and Observations	31
		6.4.1 Small Vessel Line-transect Survey	31
		6.4.2 Photo Identification	34
		6.4.3 Land-based Theodolite Tracking Survey	34
	6.5	Progress Update on Passive Acoustic Monitoring	34
	6.6	Site Audit for CWD-related Mitigation Measures	35
	6.7	Timing of reporting CWD Monitoring Results	35
	6.8	Summary of CWD Monitoring	35
7	Env	ironmental Site Inspection and Audit	36
	7.1	Environmental Site Inspection	36
	7.2	Landscape and Visual Mitigation Measures	36
	7.3	Land Contamination Assessment	42
	7.4	Audit of SkyPier High Speed Ferries	42
	7.5	Audit of Construction and Associated Vessels	43
	7.6	Implementation of Dolphin Exclusion Zone	43
	7.7	Status of Submissions under Environmental Permits	43
	7.8	Compliance with Other Statutory Environmental Requirements	44
	7.9	Analysis and Interpretation of Complaints, Notification of Summons and	4.4
		Status of Prosecutions	44
		7.9.1 Complaints	44
		7.9.2 Notifications of Summons or Status of Prosecution	45
		7.9.3 Cumulative Statistics	45
8	Futu	Ire Key Issues and Other EIA & EM&A Issues	46
	8.1	Construction Programme for the Coming Reporting Period	46
	8.2	Key Environmental Issues for the Coming Reporting Period	48
	8.3	Monitoring Schedule for the Coming Reporting Period	48
	8.4	Review of the Key Assumptions Adopted in the EIA Report	48
9	Con	clusion and Recommendation	49

Tables

Table 1.1: Contact Information of Key Personnel	8
Table 1.2: Summary of Status of All Environmental Aspects under the Updated EM&A	
Manual	12
Table 2.1: Locations of Impact Air Quality Monitoring Stations	16
Table 2.2: Action and Limit Levels of Air Quality Monitoring	16
Table 2.3: Air Quality Monitoring Equipment	16
Table 2.4: Summary of Air Quality Monitoring Results	17
Table 3.1: Locations of Impact Noise Monitoring Stations	18
Table 3.2: Action and Limit Levels for Noise Monitoring	18
Table 3.3: Noise Monitoring Equipment	19
Table 3.4: Summary of Construction Noise Monitoring Results	20
Table 4.1: Monitoring Locations of Impact Water Quality Monitoring	21
Table 4.2: Action and Limit Levels for General Water Quality Monitoring	22
Table 4.3: The Control and Impact Stations during Flood Tide and Ebb Tide for General	
Water Quality Monitoring	22
Table 4.4: Water Quality Monitoring Equipment	23
Table 4.5: Other Monitoring Equipment	23
Table 4.6: Laboratory Measurement/ Analysis of SS	24
Table 5.1: Action and Limit Levels for Construction Waste	25
Table 5.2: Construction Waste Statistics	25
Table 6.1: Derived Values of Action and Limit Levels for Chinese White Dolphin Monitoring	27
Table 6.2: Coordinates of Transect Lines in NEL, NWL, AW, WL and SWL Survey Areas	28
Table 6.3: Land-based Theodolite Survey Station Details	29
Table 6.4: Comparison of CWD Encounter Rates of the Whole Survey Area with Action	
Levels	33
Table 6.5: Summary of Photo Identification	34
Table 6.6: Summary of Survey Effort and CWD Group of Land-based Theodolite Tracking	34
Table 7.1: Landscape and Visual – Construction Phase Audit Summary	37
Table 7.2: Examples of Landscape and Visual Mitigation Measures in the Reporting	
Periods	38
Table 7.3: Monitoring Programme for Landscape and Visual	39
Table 7.4: Event and Action Plan for Landscape and Visual	39
Table 7.5: Summary of the Number of Retained, Transplanted and To-be-transplanted	
Trees in the Reporting Period	40
Table 7.6: Summary of the Transplanted Trees Updated in the Reporting Period	41
Table 7.7: Summary of Key Audit Findings against the SkyPier Plan	43
Table 7.8: Status of Submissions under Environmental Permit	44

Figures

Figure 1.1	Locations of Key Construction Activities
Figure 2.1	Locations of Air and Noise Monitoring Stations and Chek Lap Kok Wind Station
Figure 4.1	Water Quality Monitoring Stations
Figure 6.1	Vessel based Dolphin Monitoring Transects in Construction, Post- construction and Operation Phases
Figure 6.2	Land based Dolphin Monitoring in Baseline and Construction Phases
Figure 6.3	Sightings Distribution of Chinese White Dolphins
Figure 6.4	Location for Autonomous Passive Acoustic Monitoring

Appendices

Appendix A	Environmental Mitigation Implementation Schedule (EMIS) for Construction Phase
Appendix B	Monitoring Schedule
Appendix C	Monitoring Results
Appendix D	Calibration Certificates
Appendix E	Status of Environmental Permits and Licences
Appendix F	Cumulative Statistics on Exceedances, Environmental Complaints, Notification of Summons and Status of Prosecutions

Abbreviations

3RS	Three-Runway System		
ААНК	Airport Authority Hong Kong		
AECOM	AECOM Asia Company Limited		
AFCD	Agriculture, Fisheries and Conservation Department		
AIS	Automatic Information System		
ANI	Encounter Rate of Number of Dolphins		
АРМ	Automated People Mover		
AW	Airport West		
BHS	Baggage Handling System		
C&D	Construction and Demolition		
САР	Contamination Assessment Plan		
CAR	Contamination Assessment Report		
CTCC	Construction Traffic Control Centre		
CWD	Chinese White Dolphin		
DCM	Deep Cement Mixing		
DEZ	Dolphin Exclusion Zone		
DO	Dissolved Oxygen		
EIA	Environmental Impact Assessment		
EM&A	Environmental Monitoring & Audit		
EP	Environmental Permit		
EPD	Environmental Protection Department		
EPSS	Emergency Power Supply Systems		
ET Environmental Team			
FCZ	Fish Culture Zone		
HKBCF	Hong Kong-Zhuhai-Macao Bridge Hong Kong Boundary		
	Crossing Facilities		
HKIA	Hong Kong International Airport		
HOKLAS	Hong Kong Laboratory Accreditation Scheme		
HSF	High Speed Ferry		
HVS	High Volume Sampler		
IEC	Independent Environmental Checker		
LKC	Lung Kwu Chau		
MMHK	Mott MacDonald Hong Kong Limited		
MMWP	Marine Mammal Watching Plan		
MSS	Maritime Surveillance System		
MTRMP-CAV	Marine Travel Routes and Management Plan for		
	Construction and Associated Vessel		
NEL	Northeast Lantau		
NWL	Northwest Lantau		
PAM	Passive Acoustic Monitoring		
PM	Project Manager		
SC	Sha Chau		
SCZ	Speed Control Zone		
SCLKCMP	Sha Chau and Lung Kwu Chau Marine Park		
SS	Suspended Solids		
SSSI	Site of Special Scientific Interest		
STG	Encounter Rate of Number of Dolphin Sightings		

SWL	Southwest Lantau	
T2	Terminal 2	
The Project	The Expansion of Hong Kong International Airport into a	
	Three-Runway System	
The SkyPier Plan	Marine Travel Routes and Management Plan for High	
	Speed Ferries of SkyPier	
The Manual	The Updated EM&A Manual	
TSP	Total Suspended Particulates	
WL	West Lantau	
WMP	Waste Management Plan	

Executive summary

The "Expansion of Hong Kong International Airport into a Three-Runway System" (the Project) serves to meet the future air traffic demands at Hong Kong International Airport (HKIA). On 7 November 2014, the Environmental Impact Assessment (EIA) Report (Register No.: AEIAR-185/2014) for the Project was approved and an Environmental Permit (EP) (Permit No.: EP-489/2014) was issued for the construction and operation of the Project.

Airport Authority Hong Kong (AAHK) commissioned Mott MacDonald Hong Kong Limited (MMHK) to undertake the role of Environmental Team (ET) for carrying out the Environmental Monitoring & Audit (EM&A) works during the construction phase of the Project in accordance with the Updated EM&A Manual (the Manual).

This is the 82nd Construction Phase Monthly EM&A Report for the Project which summarises the monitoring results and audit findings of the EM&A programme during the reporting period from 1 to 31 October 2022.

Key Activities in the Reporting Period

The key activities of the Project carried out in the reporting period are located in reclamation areas and existing airport island respectively. Works in the reclamation areas included filling and landbased ground improvement works, together with taxiways, concourse and associated works. Land-based works on existing airport island involved mainly airfield works, Terminal 2 expansion works, modification and tunnel work for Automated People Mover (APM) and Baggage Handling System (BHS), and preparation work for utilities, with activities include road and drainage works, cable ducting, demolition, piling, and excavation works.

EM&A Activities Conducted in the Reporting Period

The monthly EM&A programme was undertaken in accordance with the Manual of the Project. Summary of the monitoring activities during this reporting period is presented as below:

Monitoring Activities	Number of Sessions
1-hour Total Suspended Particulates (TSP) air quality monitoring	30
Noise monitoring	18
Water quality monitoring	12
Vessel line-transect surveys for Chinese White Dolphin (CWD) monitoring	2
Land-based theodolite tracking survey effort for CWD monitoring	2

Environmental auditing works, including weekly site inspections of construction works conducted by the ET and bi-weekly site inspections conducted by the Independent Environmental Checker (IEC), audit of SkyPier High Speed Ferries (HSF), audit of construction and associated vessels, and audit of implementation of Marine Mammal Watching Plan (MMWP) and Dolphin Exclusion Zone (DEZ) Plan, were conducted in the reporting period. Based on the information including ET's observations, records of Maritime Surveillance System (MSS), and contractors' site records, it is noted that environmental pollution control and mitigation measures were properly implemented and construction activities of the Project in the reporting period did not introduce adverse impacts to the sensitive receivers.

Snapshots of EM&A Activities in the Reporting Period



4

Results of Impact Monitoring

The monitoring works for construction dust, construction noise, water quality, construction waste, landscape & visual, and CWD were conducted during the reporting period in accordance with the Manual.

Monitoring results of construction dust, construction noise, water quality, construction waste and CWD did not trigger the corresponding Action and Limit Levels in the reporting period.

Summary of Upcoming Key Issues

Reclamation Works:

Contract 3206 Main Reclamation Works

- Seawall construction; and
- Backfilling works.

Airfield Works

Contract 3302 Eastern Vehicular Tunnel Advance Works

- Construction of tunnel structure;
- Pipe and drainage diversion works;
- Utilities and backfilling works; and
- Stockpiling.

Contract 3303 Third Runway and Associated Works

- Excavation and concreting works;
- Cable laying and ducting works; and
- Pavement work.

Contract 3305 Airfield Ground Lighting System

Software development.

Contract 3306 Observation Facility Control System Supporting Interim 2RS and 3RS

• Equipment installation.

Contract 3307 Fire Training Facility

- Architectural, builder's and finishing works;
- Drainage and utilities works; and
- Building construction.

Contract 3308 Foreign Object Debris Detection System

Rectification work for handover sensor system.

Contract 3310 North Runway Modification Works

- Architectural, builder's work and finishing works;
- Excavation works;
- Seawall construction;
- Construction of stormwater drainage;
- Construction of walls and slabs;
- Installation of pipe piles; and
- Backfilling works.

Third Runway Concourse:

Contract 3403 New Integrated Airport Centres Building and Civil Works

- Roofing installation and steel frame erection of covered walkway; and
- Alterations and additions works.

Contract 3404 Integrated Airport Control System

• System maintenance.

Contract 3405 Third Runway Concourse Foundation and Substructure Works

- Bored piling;
- Structure works;
- Excavation; and
- Road formation.

Contract 3408 Third Runway Concourse and Apron Works

- Reinforced concrete works;
- Site setup works;
- Excavation; and
- Building construction.

Terminal 2 Expansion:

Contract 3508 Terminal 2 Expansion Works

- Excavation and footing construction;
- Viaduct pier and temporary road construction;
- Pump station and electrical station construction;
- Demolition works; and
- Architectural, builder's work and finishing works.

Automated People Mover (APM) and Baggage Handling System (BHS):

Contract 3601 New Automated People Mover System (TRC Line)

• Guidebeam installation.

Contract 3602 Existing APM System Modification Works

- Erection and fixing of power rail; and
- Concrete plinth construction.

Contract 3603 Baggage Handling System (BHS)

BHS installation.

Construction Support (Facilities):

Contract 3721 Construction Support Infrastructure Works

• Watermain connection works.

Contract 3723 Construction Support Facilities

Clearance works.

Airport Support Infrastructure:

Contract 3801 APM and BHS Tunnels on Existing Airport Island

- Ventilation ducts construction;
- Rebar fixing and concreting;
- Erection of scaffolding and falseworks; and
- Mass concreting.

Contract 3802 APM and BHS Tunnels and Related Works

- Demolition works;
- Excavation and lateral supports; and
- Tunnel construction.

Construction Support (Services / Licences):

Contract 3901A Concrete Batching Facility

• Operation of concrete batching plant and material conveyor belt.

Contract 3901B Concrete Batching Facility

• Operation of concrete batching plant and material conveyor belt.

Contract 3913 Asphalt Batching Plant

• Operation of asphalt batching plant.

Summary Table

The following table summarises the key findings of the EM&A programme during the reporting period:

	Yes	No	Details	Analysis / Recommendation / Remedial Actions
Breach of Limit Level^		\checkmark	No breach of Limit Level was recorded.	Nil
Breach of Action Level^		\checkmark	No breach of Action Level was recorded.	Nil
Complaint Received	V		A complaint regarding dust issue at Tuen Mun Public Cargo Working Area (TMPCWA) was received on 3 October 2022.	ET requested the relevant contractor to provide information related to the complaint. During regular site inspections and ad-hoc site inspections, wheel washing facility was observed malfunctioning at Western Quay and manual wheel washing with high pressure water jet for vehicles was deployed. The contractor was reminded to repair the wheel washing facility and also to ensure the cleanliness of the deck of RoRo barge. During an off-site inspections at TMPCWA, it was observed the wheels of disembarking vehicles from 3RS RoRo barges were noted washed and the general condition of TMPCWA was dusty. Nevertheless, all 3RS contractors were reminded to ensure the wheels and body of their vehicles are washed before leaving their respective site boundaries. Hence, the case was considered closed.
Notification of any summons and status of prosecutions		\checkmark	No notification of summons nor prosecution was received.	Nil
Change that affect the EM&A		\checkmark	There was no change to the construction works that may affect the EM&A.	Nil

Note:

^ Only triggering of Action or Limit Level found related to Project works is counted as Breach of Action or Limit Level.

1 Introduction

1.1 Background

On 7 November 2014, the Environmental Impact Assessment (EIA) Report (Register No.: AEIAR-185/2014) for the "Expansion of Hong Kong International Airport into a Three-Runway System" (the Project) was approved and an Environmental Permit (EP) (Permit No.: EP-489/2014) was issued for the construction and operation of the Project.

Airport Authority Hong Kong (AAHK) commissioned Mott MacDonald Hong Kong Limited (MMHK) to undertake the role of Environmental Team (ET) for carrying out the Environmental Monitoring & Audit (EM&A) works during the construction phase of the Project in accordance with the Updated EM&A Manual (the Manual) submitted under EP Condition 3.1¹. AECOM Asia Company Limited (AECOM) was employed by AAHK as the Independent Environmental Checker (IEC) for the Project.

The Project covers the expansion of the existing airport into a three-runway system (3RS) with key project components comprising land formation of about 650 ha and all associated facilities and infrastructure including taxiways, aprons, aircraft stands, a passenger concourse, an expanded Terminal 2, all related airside and landside works and associated ancillary and supporting facilities. The submarine aviation fuel pipelines and submarine power cables also require diversion as part of the works.

Construction of the Project is to proceed in the general order of diversion of the submarine aviation fuel pipelines, diversion of the submarine power cables, land formation, and construction of infrastructure, followed by construction of superstructures.

The summary of construction works programme can be referred to Section 1.4.

1.2 Scope of this Report

This is the 82nd Construction Phase Monthly EM&A Report for the Project which summarises the key findings of the EM&A programme during the reporting period from 1 to 31 October 2022.

1.3 Project Organisation

The Project's organisation structure presented in Appendix B of the Construction Phase Monthly EM&A Report No.1 remained unchanged during the reporting period. Contact details of the key personnel are presented in **Table 1.1**.

Party	Position	Name	Telephone
Project Manager's Representative (Airport Authority Hong Kong)	Principal Manager, Environmental Compliance, Sustainability	Lawrence Tsui	2183 2734
Environmental Team (ET) (Mott MacDonald Hong Kong Limited)	Environmental Team Leader	Terence Kong	2828 5919

Table 1.1: Contact Information of Key Personnel

¹ The Manual is available on the Project's dedicated website (accessible at: <u>http://env.threerunwaysystem.com/en/index.html</u>).

Party	Position	Name	Telephone
	Deputy Environmental Team Leaders	Heidi Yu	2828 5704
		Ken Wong	2828 5817
Independent Environmental Checker (IEC) (AECOM Asia Company Limited)	Independent Environmental Checker	Roy Man	3922 9141
	Deputy Independent Environmental Checker	Jackel Law	3922 9376

Reclamation Works:

Party	Position	Name	Telephone
Contract 3206 Main Reclamation Works (ZHEC-CCCC-CDC Joint	Project Manager	Alan Mong	3763 1352
Venture)	Environmental Officer	Zhang Bin Wang	3763 1525

Airfield Works:

Party	Position	Name	Telephone
Contract 3302 Eastern Vehicular Tunnel Advance Works	Project Manager	Dickey Yau	5699 4503
(China Road and Bridge Corporation)	Environmental Officer	Dennis Ho	5645 0563
Contract 3303 Third Runway and Associated	Project Manager	Andrew Keung	6277 6628
Works (SAPR Joint Venture)	Environmental Officer	Gabriel Wong	6114 9590
Contract 3305 Airfield Ground Lighting System	Project Manager	Allam Al-Turk	2944 9725
(ADB Safegate Hong Kong Limited)	Environmental Officer	Calvin Sze	9205 9277
Contract 3306 Observation Facility Control System	Project Director	Dennis Yam	9551 9920
Supporting Interim 2RS and 3RS (Chinney Alliance Engineering Limited)	Environmental Officer	Richard Liu	9216 8990
Contract 3307 Fire Training Facility	Project Manager	Ken Tang	9640 5397
(Paul Y. Construction Company Limited)	Environmental Officer	Ferddy Leung	5585 6746
Contract 3308 Foreign Object Debris Detection System (DAS Aviation Services Group)	Project Manager	Jeffrey Yau	9873 7422
Contract 3310 North Runway Modification	Project Manager	Kingsley Chiang	9424 8437
Works (China State Construction Engineering (Hong Kong) Ltd.)	Environmental Officer	Federick Wong	9842 2703

Third Runway Concourse:

Party	Position	Name	Telephone
Contract 3402 New Integrated Airport Centres Enabling Works	Project Manager	Wyman Lau	6112 9753
(Wing Hing Construction Co., Ltd.)	Health Safety Environmental Manager	Mike Leung	6625 2550
Contract 3403 New Integrated Airport Centres Building and Civil Works	Project Manager	Alice Leung	9220 3162
(Sun Fook Kong Construction Limited)	Environmental Officer	Ray Cheung	9785 1566
Contract 3404 Integrated Airport Control System (Shun Hing Systems	Project Manager	Andy Ng	9102 2739
Integration Co., Ltd.)	Safety Officer	Keith Chau	9620 7515
Contract 3405 Third Runway Concourse Foundation and	Project Manager	Francis Choi	9423 3469
Substructure Works (China Road and Bridge Corporation – Bachy Soletanche Group Limited – LT Sambo Co., Ltd. Joint Venture)	Environmental Officer	Jacky Lai	9028 8975
Contract 3408 Third Runway Concourse and Apron Works (Beijing Urban	Assistant Project Manager	Qian Zhang	5377 7976
Construction Group Company Limited and Chevalier (Construction) Company Limited Joint Venture)	Environmental Officer	Malcolm Leung	7073 7559

Terminal 2 (T2) Expansion:

Party	Position	Name	Telephone
Contract 3508 Terminal 2 Expansion Works	orks	Richard Ellis	6201 5637
(Gammon Engineering & Construction Company Limited)	Environmental Officer	Fanny Law	6184 4650

Automated People Mover (APM) and Baggage Handling System (BHS):

Party	Position	Name	Telephone
Contract 3601 New Automated People Mover System (TRC Line) (CRRC Puzhen	Project Manager	Hongdan Wei	158 6180 9450
Bombardier Transportation Systems Limited and CRRC Nanjing Puzhen Co., Ltd. Joint Venture)	Environmental Officer	H Y Yue	9185 8186

Party	Position	Name	Telephone
Contract 3602 Existing APM System Modification	Project Manager	Kunihiro Tatecho	9755 0351
Works (Niigata Transys Co., Ltd.)	Environmental Officer	Y M Tong	5316 9801
Contract 3603 3RS Baggage Handling System	Project Manager	K C Ho	9272 9626
(VISH Consortium)	Environmental Officer	Richard Ng	9802 9577

Construction Support (Facilities):

Party	Position	Name	Telephone
Contract 3721 Construction Support Infrastructure Works (China State Construction	Site Agent	Thomas Lui	9011 5340
Engineering (Hong Kong) Ltd.)	Environmental Officer	John Mak	6273 8703
Contract 3723 Eastern Support Area – Construction Support	Deputy Project Director	Philip Kong	9337 8700
Facilities (Tapbo Construction Company Limited and Konwo Modular House Ltd. Joint Venture.)	Environmental Officer	Eddie Suen	6338 8862
Contract 3728 Minor Site Works	Contract Manager	C K Liu	9194 8739
(Shun Yuen Construction Company Limited)	Environmental Officer	Dan Leung	6856 5899

Contract 3733 Emergency Repair Service	Project Manager	Michael Kan	9206 0550
(Wing Hing Construction Co., Ltd.)	SHE Manager	Mike Leung	6625 2550

Airport Support Infrastructure:

Party	Position	Name	Telephone
Contract 3801 APM and BHS Tunnels on Existing Airport Island	Project Manager	Kingsley Chiang	9424 8437
(China State Construction Engineering (Hong Kong) Ltd.)	Environmental Officer	Eunice Kwok	9243 1331

Contract 3802 APM and BHS Tunnels and Related Works	Project Director	John Adams	6111 6989
(Gammon Construction Limited)	Environmental Officer	Phoebe Ng	9869 1105

Party	Position	Name	Telephone
Contract 3901A Concrete Batching Facility	Project Manager	Benedict Wong	9553 2806
(K. Wah Concrete Company Limited)	Environmental Officer	C P Fung	9874 2872
Contract 3901B Concrete Batching Facility	General Manager	Gabriel Chan	2435 3260
(Gammon Construction Limited)	Environmental Officer	Rex Wong	2695 6319
Contract 3913 Asphalt Batching Plant	Project Manager	Xie Yi Sheng	6580 6005
(SPR Joint Venture)	Environmental Officer	Kenneth Chan	9300 2182

Construction Support (Services / Licences):

1.4 Summary of Construction Works

The key activities of the Project carried out in the reporting period are located in reclamation areas and existing airport island respectively. Works in the reclamation areas included filling and ground improvement works, together with taxiways, concourse and associated works. Land-based works on existing airport island involved mainly airfield works, Terminal 2 expansion works, modification and tunnel work for Automated People Mover (APM) and Baggage Handling System (BHS), and preparation work for utilities, with activities include road and drainage works, cable ducting, demolition, piling, and excavation works.

The locations of key construction activities are presented in Figure 1.1.

1.5 Summary of EM&A Programme Requirements

The status for all environmental aspects are presented in **Table 1.2**. The EM&A requirements remained unchanged during the reporting period.

Parameters	EM&A Requirements	Status
Air Quality		
Baseline Monitoring	At least 14 consecutive days before commencement of construction work	The baseline air quality monitoring result was reported in Baseline Monitoring Report and submitted to EPD under EP Condition 3.4.
Impact Monitoring	At least 3 times every 6 days	On-going
Noise		
Baseline Monitoring	Daily for a period of at least two weeks prior to the commencement of construction works	The baseline noise monitoring result was reported in Baseline Monitoring Report and submitted to EPD under EP Condition 3.4.
Impact Monitoring	Weekly	On-going
Water Quality		
General Baseline Water Quality Monitoring for reclamation, water jetting and field joint works	Three days per week, at mid-flood and mid-ebb tides, for at least four weeks prior to the commencement of marine works.	The baseline water quality monitoring result was reported in Baseline Water Quality Monitoring Report and submitted to EPD under EP Condition 3.4.
General Impact Water Quality Monitoring for reclamation, water jetting and field joint works	Three days per week, at mid-flood and mid-ebb tides.	On-going for reclamation works. General impact water quality monitoring for water jetting works was completed on 23 May 2017.

Table 1.2: Summary of Status of All Environmental Aspects under the Updated EM&A Manual

Parameters	EM&A Requirements	Status
Initial Intensive Deep Cement Mixing (DCM) Water Quality Monitoring	At least four weeks	The Initial Intensive DCM Monitoring Report was submitted and approved by EPD in accordance with the Detailed Plan on DCM.
Regular DCM Water Quality Monitoring	Three times per week until completion of DCM works.	Due to the completion of all marine-based DCM works within April 2022, regular DCM monitoring was ceased at all monitoring stations starting from 28 April 2022 and would be resumed if there are marine-based DCM works in the coming future.
Sewerage and Sewage Tre	eatment	
Methodology for carrying out annual sewage flow monitoring for concerned gravity sewer	Methodology to be prepared and submitted to EPD one year before the scheduled commencement of operation of the proposed third runway	The proposed methodology of the annual sewage flow monitoring was approved by EPD. The annual flow monitoring has been started since June 2021.
Details of the routine H_2S monitoring system for the sewerage system of 3RS	Details to be prepared and submitted to EPD at least one year before commencement of the operation of 3RS	The details of the routine H_2S monitoring system will be prepared and submitted to EPD at least one year before commencement of operation of 3RS.
Waste Management		
Waste Monitoring	At least weekly	On-going
Land Contamination		
Supplementary Contamination Assessment Plan (CAP)	At least 3 months before commencement of any soil remediation works.	The Supplementary CAP was submitted and approved by EPD under EP Condition 2.20.
Contamination Assessment Report (CAR) for Golf Course	CAR to be submitted for golf course	The CAR for Golf Course was submitted and accepted by EPD.
Contamination Assessment Reports (CAR) for Terminal 2 Emergency Power Supply Systems	CAR to be submitted for Terminal 2 Emergency Power Supply Systems	The CARs for Terminal 2 Emergency Power Supply Systems were submitted and accepted by EPD.
Terrestrial Ecology		
Pre-construction Egretry Survey Plan	Once per month in the breeding season between April and July, prior to the commencement of HDD drilling works.	The Egretry Survey Plan was submitted and approved by EPD under EP Condition 2.14.
Ecological Monitoring	Monthly monitoring during the HDD construction works period from August to March.	The terrestrial ecological monitoring at Sheung Sha Chau was completed in January 2019.
Marine Ecology		
Pre-Construction Phase Coral Dive Survey	Prior to marine construction works	The Coral Translocation Plan was submitted and approved by EPD under EP Condition 2.12.
Coral Translocation	-	The coral translocation was completed.
Post-Translocation Coral Monitoring	As per an enhanced monitoring programme based on the Coral Translocation Plan	The post-translocation monitoring programme according to the Coral Translocation Plan was completed in April 2018.
Chinese White Dolphins (CWD)	
Baseline Monitoring	6 months of baseline surveys before the commencement of land formation related construction works. Vessel line transect surveys: Two full surveys per month; Land-based theodolite tracking surveys: Two days per month at the Sha Chau	Baseline CWD results were reported in the CWD Baseline Monitoring Report and submitted to EPD in accordance with EP Condition 3.4.
	Two days per month at the Sha Chau station and two days per month at the Lung Kwu Chau station; and	

Parameters	EM&A Requirements	Status
	Passive Acoustic Monitoring (PAM): For the whole duration of baseline period.	
Impact Monitoring	Vessel line transect surveys: Two full surveys per month; Land-based theodolite tracking surveys: One day per month at the Sha Chau station and one day per month at the Lung Kwu Chau station; and PAM: For the whole duration for land formation related construction works.	On-going
Landscape & Visual		
Landscape & Visual Plan	At least 3 months before the commencement of construction works on the formed land of the Project.	The Landscape & Visual Plan was submitted and approved by EPD under EP Condition 2.18
Baseline Monitoring	One-off survey within the Project site boundary prior to commencement of any construction works	The baseline landscape & visual monitoring result was reported in Baseline Monitoring Report and submitted to EPD under EP Condition 3.4.
Impact Monitoring	Weekly	On-going
Environmental Auditing		
Regular site inspection	Weekly	On-going
Marine Mammal Watching Plan (MMWP) implementation measures	Monitor and check	On-going
Dolphin Exclusion Zone (DEZ) Plan implementation measures	Monitor and check	On-going
SkyPier High Speed Ferries (HSF) implementation measures	Monitor and check	On-going
Construction and Associated Vessels Implementation measures	Monitor and check	On-going
Silt Curtain Deployment Plan implementation measures	Monitor and check	On-going
Spill Response Plan implementation measures	Monitor and check	On-going
Complaint Hotline and Email channel	Construction phase	On-going
Environmental Log Book	Construction phase	On-going

Taking into account the construction works in this reporting period, impact monitoring of air quality, noise, water quality, waste management, landscape & visual, and CWD were carried out in the reporting period.

The EM&A programme also involved weekly site inspections and related auditing conducted by the ET for checking the implementation of the required environmental mitigation measures recommended in the approved EIA Report. To promote the environmental awareness and enhance the environmental performance of the contractors, regular environmental management meetings were conducted during the reporting period, which are summarised as below:

• Eighteen environmental management meetings for EM&A review with works contracts: 5, 7, 10, 11, 17, 18, 19, 21, 25, 26 and 31 October 2022.

The EM&A programme has been following the recommendations presented in the approved EIA Report and the Manual. A summary of implementation status of the environmental mitigation

measures for the construction phase of the Project during the reporting period is provided in **Appendix A**.

2 Air Quality Monitoring

Air quality monitoring of 1-hour Total Suspended Particulates (TSP) was conducted three times every six days at two representative monitoring stations in the vicinity of air sensitive receivers in Tung Chung and villages in North Lantau in accordance with the Manual. **Table 2.1** describes the details of the monitoring stations. **Figure 2.1** shows the locations of the monitoring stations.

Table 2.1: Locations of Impact Air Quality Monitoring Stations

Monitoring Station	Location	
AR1A	Man Tung Road Park	
AR2	Village House at Tin Sum	

2.1 Action and Limit Levels

In accordance with the Manual, baseline air quality monitoring of 1-hour TSP levels at the two air quality monitoring stations were established as presented in the Baseline Monitoring Report. The Action and Limit Levels of the air quality monitoring stipulated in the EM&A programme for triggering the relevant investigation and follow-up procedures under the programme are provided in **Table 2.2**.

Table 2.2: Action and Limit Levels of Air Quality Monitoring

Monitoring Station	Action Level (μg/m ³)	Limit Level (µg/m³)
AR1A	306	500
AR2	298	

2.2 Monitoring Equipment

Portable direct reading dust meter was used to carry out the air quality monitoring. Details of equipment used in the reporting period are given in **Table 2.3**.

Table 2.3: Air Quality Monitoring Equipment

Equipment	Brand and Model	Last Calibration Date	Calibration Certificate Provided in
Portable direct reading dust meter (Laser dust monitor)	SIBATA LD-3B-1 (Serial No. 597337)	11 May 2022	Monthly EM&A Report No. 77, Appendix D

2.3 Monitoring Methodology

2.3.1 Measuring Procedure

The measurement procedures involved in the impact air quality monitoring can be summarised as follows:

- a. The portable direct reading dust meter was mounted on a tripod at a height of 1.2m above the ground.
- b. Prior to the measurement, the equipment was set up for 1 minute span check and 6 second background check.
- c. The one hour dust measurement was started. Site conditions and dust sources at the nearby area were recorded on a record sheet.

d. When the measurement completed, the "Count" reading per hour was recorded for result calculation.

2.3.2 Maintenance and Calibration

The portable direct reading dust meter is calibrated every year against high volume sampler (HVS) to check the validity and accuracy of the results measured by direct reading method. The calibration record of the HVS provided in Appendix D of the Monthly EM&A Report No. 77 and the calibration certificates of portable direct reading dust meters listed in **Table 2.3** are valid in the reporting period.

2.4 Summary of Monitoring Results

The air quality monitoring schedule involved in the reporting period is provided in **Appendix B**.

The air quality monitoring results in the reporting period are summarised in **Table 2.4**. Detailed impact monitoring results are presented in **Appendix C**.

Table 2.4: Summary of Air Quality Monitoring Results

Monitoring Station	1-hr TSP Concentration Range (μg/m³)	Action Level (μg/m³)	Limit Level (µg/m³)
AR1A	15 - 26	306	500
AR2	22 - 39	298	

The monitoring results were within the corresponding Action and Limit Levels at all monitoring stations in the reporting period.

General meteorological conditions throughout the impact monitoring period were recorded. Wind data including wind speed and wind direction for each monitoring day were collected from the Chek Lap Kok Wind Station.

2.5 Conclusion

No dust emission source was observed at the monitoring stations during the monitoring sessions. As the sensitive receivers were far away from the construction activities, with the implementation of dust control measures, there was no adverse impact at the sensitive receivers attributable to the works of the Project.

3 Noise Monitoring

Noise monitoring in the form of 30-minute measurements of L_{eq} , L_{10} , and L_{90} levels was conducted once per week between 0700 and 1900 on normal weekdays at four representative monitoring stations in the vicinity of noise sensitive receivers in Tung Chung and villages in North Lantau in accordance with the Manual. **Table 3.1** describes the details of the monitoring stations. **Figure 2.1** shows the locations of the monitoring stations.

Location	Type of measurement
Man Tung Road Park	Free field
Tung Chung West Development	To be determined
Site Office	Facade
Ching Chung Hau Po Woon Primary School	Free field
Village House in Tin Sum	Free field
House No. 1, Sha Lo Wan	Free field
	Man Tung Road Park Tung Chung West Development Site Office Ching Chung Hau Po Woon Primary School Village House in Tin Sum

Table 3.1: Locations of Impact Noise Monitoring Stations

Notes:

 As described in Section 4.3.3 of the Manual, noise monitoring at NM2 will only commence after occupation of the future Tung Chung West Development.

(2) According to Section 4.3.3 of the Manual, the noise monitoring at NM3A was temporarily suspended starting from 1 September 2018 and would be resumed with the completion of the Tung Chung East Development.

3.1 Action and Limit Levels

In accordance with the Manual, baseline noise levels at the noise monitoring stations were established as presented in the Baseline Monitoring Report. The Action and Limit Levels of the noise monitoring stipulated in the EM&A programme for triggering the relevant investigation and follow-up procedures under the programme are provided in **Table 3.2**.

Table 3.2: Action and Limit Levels for Noise Monitoring

Monitoring Stations	Time Period	Action Level	Limit Level, L _{eq(30mins)} dB(A)
NM1A, NM2, NM3A, NM4, NM5 and NM6	0700-1900 hours on normal weekdays	When one documented complaint is received from any one of the sensitive receivers	75dB(A) ⁽¹⁾

Note:

 The Limit Level for NM4 is reduced to 70dB(A) for being an educational institution. During school examination period, the Limit Level is further reduced to 65dB(A).

3.2 Monitoring Equipment

Noise monitoring was performed using sound level meter at each designated monitoring station. The sound level meters deployed comply with the International Electrotechnical Commission Publications 651:1979 (Type 1) and 804:1985 (Type 1) specifications. Acoustic calibrator was used to check the sound level meters by a known sound pressure level for field measurement. Details of equipment used in the reporting period are given in **Table 3.3**.

Table 3.3: Noise Monitoring Equipment

Equipment	Brand and Model	Last Calibration Date	Calibration Certificate Provided in
Integrated Sound Level Meter	Rion NL-52 (Serial No. 00998505)	22 Mar 2022	Monthly EM&A Report No. 75, Appendix D
Integrated Sound Level Meter	Rion NL-52 (Serial No. 01287679)	10 Oct 2022	Appendix D
Acoustic Calibrator	Castle GA607 (Serial No. 040162)	22 Mar 2022	Monthly EM&A Report No. 75, Appendix D

3.3 Monitoring Methodology

3.3.1 Monitoring Procedure

The monitoring procedures involved in the noise monitoring can be summarised as follows:

- a. The sound level meter was set on a tripod at least a height of 1.2m above the ground for free-field measurements at monitoring stations NM1A, NM4, NM5 and NM6. A correction of +3dB(A) was applied to the free field measurements.
- b. Façade measurements were made at the monitoring station NM3A.
- c. Parameters such as frequency weighting, time weighting and measurement time were set.
- d. Prior to and after each noise measurement, the meter was calibrated using the acoustic calibrator. If the difference in the calibration level before and after measurement was more than 1dB(A), the measurement would be considered invalid and repeat of noise measurement would be required after re-calibration or repair of the equipment.
- e. During the monitoring period, L_{eq} , L_{10} and L_{90} were recorded. In addition, site conditions and noise sources were recorded on a record sheet.
- f. Noise measurement results, when higher than the baseline monitoring levels, were corrected with reference to the baseline monitoring levels.
- g. Observations were recorded when high intrusive noise (e.g. dog barking, helicopter noise) was observed during the monitoring.

3.3.2 Maintenance and Calibration

The maintenance and calibration procedures are summarised below:

- h. The microphone head of the sound level meter was cleaned with soft cloth at regular intervals.
- i. The meter and calibrator were sent to the supplier or laboratory accredited under Hong Kong Laboratory Accreditation Scheme (HOKLAS) to check and calibrate at yearly intervals.

Calibration certificates of the sound level meters and acoustic calibrators used in the noise monitoring listed in **Table 3.3** are valid in the reporting period.

3.4 Summary of Monitoring Results

The noise monitoring schedule involved in the reporting period is provided in **Appendix B**. The monitoring sessions for NM4 & NM6 were rescheduled from 30 September 2022 to 5 October 2022 due to the hoisting of Amber Rainstorm Signal.

The noise monitoring results in the reporting period are summarised in **Table 3.4.** Detailed impact monitoring results are presented in **Appendix C**.

Monitoring Station	Noise Level Range, dB(A)	Limit Level, dB(A)
	Leq (30mins)	Leq (30mins)
NM1A ⁽¹⁾	59 - 67	75
NM4 ^{(1) (3)}	61 - 69	70 ⁽²⁾
NM5 ^{(1) (3)}	53 - 61	75
NM6 ^{(1) (3)}	61 - 73	75

Table 3.4: Summary of Construction Noise Monitoring Results

Notes:

(1) +3dB(A) Façade correction included;

(2) The limit level will be reduced to 65dB(A) during school examination periods at NM4. No school examination took place during this reporting period.

(3) Some of the noise measurement results were higher than the baseline monitoring levels. In order to reduce the influence of non-Project related noise on the monitoring results, these measurement results were corrected with reference to the baseline monitoring results.

No complaints were received from any sensitive receiver that triggered the Action Level. All monitoring results were also within the corresponding Limit Levels at all monitoring stations in the reporting period.

3.5 Conclusion

As the construction activities were far away from the monitoring stations, major sources of noise dominating the monitoring stations observed during the construction noise impact monitoring were traffic noise near NM1A, school activities near NM4 and aircraft noise near NM6 during this reporting period. It is considered that the monitoring work during the reporting period was effective and there was no adverse impact attributable to the Project activities.

4 Water Quality Monitoring

Water quality monitoring of DO, pH, temperature, salinity, turbidity, and suspended solids (SS) was conducted three days per week, at mid-ebb and mid-flood tides, at a total of 14 water quality monitoring stations, comprising 6 impact (IM) stations, 5 sensitive receiver (SR) stations and 3 control (C) stations in the vicinity of water quality sensitive receivers around the airport island in accordance with the Manual. The purpose of water quality monitoring at the IM stations is to promptly capture any potential water quality impact from the Project before it could become apparent at sensitive receivers (represented by the SR stations). **Table 4.1** describes the details of the monitoring stations. **Figure 4.1** shows the locations of the monitoring stations.

Table 4.1: Monitoring Locations of Impact Water Quality Monitoring

		-	-	
Monitoring Station	Description	Coordinates		Parameters
		Easting	Northing	
C1	Control Station	804247	815620	General Parameters
C2	Control Station	806945	825682	DO, pH,
C3 ⁽²⁾	Control Station	817803	822109	Temperature, Salinity, Turbidity, SS
IM1 ⁽⁴⁾	Impact Station	806458	818351	
IM2 ⁽⁴⁾	Impact Station	806236	819183	
IM7 ⁽⁴⁾	Impact Station	806835	821349	
IM10 ⁽⁴⁾	Impact Station	809838	822240	
IM11 ⁽⁴⁾	Impact Station	810545	821501	
IM12 ⁽⁴⁾	Impact Station	811519	821162	
SR1A ⁽¹⁾	Hong Kong-Zhuhai-Macao Bridge Hong Kong Boundary Crossing Facilities (HKBCF) Seawater Intake for cooling	812660	819977	<u>General Parameters</u> DO, pH, Temperature, Salinity, Turbidity, SS
SR2	Planned marine park / hard corals at The Brothers / Tai Mo To	814166	821463	<u>General Parameters</u> DO, pH, Temperature, Salinity, Turbidity, SS
SR3	Sha Chau and Lung Kwu Chau Marine Park / fishing and spawning grounds in North Lantau	807571	822147	<u>General Parameters</u> DO, pH, Temperature,
SR4A	Sha Lo Wan	807810	817189	Salinity, Turbidity, SS
SR8 ⁽³⁾	Seawater Intake for cooling at Hong Kong International Airport (East)	811623	820390	-

Notes:

(1) With the operation of HKBCF, water quality monitoring at SR1A station was commenced on 25 October 2018. To better reflect the water quality in the immediate vicinity of the intake, the monitoring location of SR1A has been shifted closer to the intake starting from 5 January 2019.

(2) According to the Baseline Water Quality Monitoring Report, C3 station is not adequately representative as a control station of impact/ SR stations during the flood tide. The control reference has been changed from C3 to SR2 from 1 September 2016 onwards.

(3) The monitoring location for SR8 is subject to further changes due to silt curtain arrangements and the progressive relocation of this seawater intake.

(4) With the seawall completion and removal of enhanced open sea silt curtains, these monitoring stations were relocated back to their original locations. For IM2, there was minor adjustment of the monitoring location.

4.1 Action and Limit Levels

In accordance with the Manual, baseline water quality levels at the representative water quality monitoring stations were established as presented in the Baseline Water Quality Monitoring Report. The Action and Limit Levels of general water quality monitoring stipulated in the EM&A programme for triggering the relevant investigation and follow-up procedures under the programme are provided in **Table 4.2**. The control and impact stations during ebb tide and flood tide for general water quality monitoring are presented in **Table 4.3**.

Table 4.2: Action and Limit Levels for General Water Quality Monitori	ing
---	-----

Parameters		Action Level (AL)		Limit Level (LL)	
Action and Lin (excluding SR	mit Levels for general 1A & SR8)	water quality monit	oring		
General Water Quality Monitoring	DO in mg/l (Surface, Middle & Bottom)	Surface and Middle 4.5mg/l Bottom 3.4mg/l		Surface and Middle 4.1mg/l Bottom 2.7mg/l	
	Suspended Solids23or 120% of(SS) in mg/lupstream control	37	or 130% of upstream control		
	Turbidity in NTU	22.6	station at the same tide of the same day, whichever is higher	36.1	station at the same tide of the same day, whichever is higher
Action and Li	mit Levels SR1A				
SS (mg/l))		33		42	
Action and Li	mit Levels SR8				
SS (mg/l)		52		60	

Notes:

- (1) For DO measurement, non-compliance occurs when monitoring result is lower than the limits.
- (2) For parameters other than DO, non-compliance of water quality results when monitoring results is higher than the limits.
- (3) Depth-averaged results are used unless specified otherwise.

Table 4.3: The Control and Impact Stations during Flood Tide and Ebb Tide for GeneralWater Quality Monitoring

Control Station	Impact Stations			
Flood Tide				
C1	IM1, IM2, IM7, SR3			
SR2 ⁽¹⁾	IM7, IM10, IM11, IM12, SR1A, SR3, SR4A, SR8			
Ebb Tide				
C1	SR4A			
C2	2 IM1, IM2, IM7, IM10, IM11, IM12, SR1A, SR2, SR3, SR8			

Note:

 As per findings of Baseline Water Quality Monitoring Report, the control reference has been changed from C3 to SR2 from 1 September 2016 onwards.

4.2 Monitoring Equipment

Table 4.4 summarises the equipment used in the reporting period for monitoring of specific water quality parameters under the water quality monitoring programme.

Equipment	Brand and Model	Last Calibration Date	Calibration Certificate Provided in	
Multifunctional Meter (measurement of DO,	YSI ProDSS (Serial No. 21G105356) ⁽¹⁾	28 Jul 2022	Monthly EM&A Report No. 79, Appendix D	
pH, temperature, salinity and turbidity)	YSI ProDSS (Serial No. 16H104234)	16 Sep 2022	Monthly EM&A Report No. 81, Appendix D	
	YSI ProDSS (Serial No. 17E100747)	16 Sep 2022	Monthly EM&A Report No. 81, Appendix D	

Table 4.4: Water Quality Monitoring Equipment

Note:

(1) The monitoring equipment was not used in the reporting period after the expiry date of the calibration certificate.

Other equipment used as part of the impact water quality monitoring programme are listed in **Table 4.5**.

Equipment	Brand and Model
Water Sampler	Van Dorn Water Sampler
Positioning Device (measurement of GPS)	Garmin eTrex Vista HCx
Current Meter (measurement of current speed and direction, and water depth)	Sontek HydroSurveyor

4.3 Monitoring Methodology

4.3.1 Measuring Procedure

Water quality monitoring samples were taken at three depths (at 1m below surface, at mid-depth, and at 1m above bottom) for locations with water depth >6m. For locations with water depth between 3m and 6m, water samples were taken at two depths (surface and bottom). For locations with water depth <3m, only the mid-depth was taken. Duplicate water samples were taken and analysed.

The water samples for all monitoring parameters were collected, stored, preserved and analysed according to the Standard Methods, APHA 22nd ed. and/or other methods as agreed by the EPD. In-situ measurements at monitoring locations including temperature, pH, DO, turbidity, salinity, and water depth were collected by equipment listed in **Table 4.4** and **Table 4.5**. Water samples for SS analysis were stored in high density polythene bottles with no preservative added, packed in ice (cooled to 4°C without being frozen), delivered to the laboratory within 24 hours of collection.

4.3.2 Maintenance and Calibration

Calibration of In-situ Instruments

All in-situ monitoring instrument was checked, calibrated and certified by a laboratory accredited under HOKLAS before use. Responses of sensors and electrodes were checked with certified standard solutions before each use.

Wet bulb calibration for a DO meter was carried out before commencement of monitoring and after completion of all measurements each day. Calibration was not conducted at each monitoring location as daily calibration is adequate for the type of DO meter employed. A zero check in distilled water was performed with the turbidity probe at least once per monitoring day. The probe was then calibrated with a solution of known NTU. In addition, the turbidity probe was calibrated at least twice per month to establish the relationship between turbidity readings (in NTU) and levels of SS (in mg/l).

Calibration certificates of the monitoring equipment used in the reporting period are listed in **Table 4.4**.

4.3.3 Laboratory Measurement / Analysis

Analysis of SS have been carried out by a HOKLAS accredited laboratory, ALS Technichem (HK) Pty Ltd (Reg. No. HOKLAS 066). Sufficient water samples were collected at all the monitoring stations for carrying out the laboratory SS determination. The SS determination works were started within 24 hours after collection of the water samples. The analysis of SS have followed the standard methods summarised in **Table 4.6**. The QA/QC procedures for laboratory measurement/ analysis of SS were presented in Appendix F of the Construction Phase Monthly EM&A Report No.8.

Table 4.6: Laboratory Measurement/ Analysis of SS

Parameters	Instrumentation	Analytical Method	Reporting Limit
SS	Analytical Balance	APHA 2540D	2mg/l

4.4 Summary of Monitoring Results

The water quality monitoring schedule for the reporting period is updated and provided in **Appendix B**. Monitoring for both ebb and flood tides on 18 October 2022 were cancelled due to Strong Wind Signal No. 3 in force.

The water quality monitoring results for all parameters (i.e. DO, turbidity and SS) obtained during the reporting period were within their corresponding Action and Limit Levels. The detailed monitoring results are presented in **Appendix C**.

4.5 Conclusion

During the reporting period, all monitoring results were within their corresponding Action and Limit Levels. Nevertheless, as part of the EM&A programme, the construction methods and mitigation measures for water quality will continue to be monitored and opportunities for further enhancement will continue to be explored and implemented where possible, to strive for better protection of water quality and the marine environment.

In the meantime, the contractors were reminded to implement and maintain all mitigation measures as recommended in the Manual during weekly site inspection and regular environmental management meetings.

5 Waste Management

In accordance with the Manual, the waste generated from construction activities was audited once per week to determine if wastes are being managed in accordance with the Waste Management Plan (WMP) prepared for the Project, contract-specific WMP, and any statutory and contractual requirements. All aspects of waste management including waste generation, storage, transportation and disposal were assessed during the audits.

5.1 Action and Limit Levels

The Action and Limit Levels of the construction waste are provided in **Table 5.1**.

Table 5.1: Action and Limit Levels for Construction Waste

Monitoring Stations	Action Level	Limit Level
Construction Area	When one valid documented complaint is received	Non-compliance of the WMP, contract-specific WMPs, any statutory and contractual requirements

5.2 Waste Management Status

Weekly monitoring on all works contracts were carried out by the ET to check and monitor the implementation of proper waste management practices during the construction phase.

Recommendations made included provision and maintenance of proper chemical waste storage area, as well as handling, segregation, and regular disposal of general refuse. The contractors have taken actions to implement the recommended measures. Waste management audits were carried out by ET according to the requirement of the Waste Management Plan, Updated EM&A Manual and the implementation schedule of the waste management mitigation measures in **Appendix A**.

Based on updated contractors' information, construction waste generated in the reporting period is summarised in **Table 5.2**. ET and IEC have carried out site audits regularly and reviewed the trip ticket system. Dedicated areas for sorting of materials are established on site. Recyclable materials such as steel bar, metal strip, aluminium, paper and plastic are sorted on-site and transported off-site for recycling during this reporting period.

		Project	Reused in other	Public Fill	Chemical Waste (kg)	Chemical Waste (I)	General Refuse (tonne)
September 2022 ⁽²⁾	7,051	*82,585	11,226	5,452	240	3,800	1,857
October 2022 ⁽³⁾	1,358	3,122	6,524	3,982	1,100	2,800	2,101

Table 5.2: Construction Waste Statistics

Notes:

(1) C&D refers to Construction and Demolition.

(2) Updated figure for the previous month is reported and marked with an asterisk (*). Updated figures for earlier months will be reported in the forthcoming Quarterly and Annual EM&A Reports.

(3) The data was based on the information provided by contractors up to the submission date of this Monthly EM&A Report, and might be updated in the forthcoming Monthly EM&A Report.

There were no complaints, non-compliance of the WMP, contract-specific WMPs, statutory and contractual requirements that triggered Action and Limit Levels in the reporting period.

5.3 Marine Sediment Management

Marine sediment is managed according to the EIA Report, Updated EM&A Manual, Waste Management Plan and the proposal of Further Development on Treatment Level / Details and the Reuse Mode for Marine Sediment (hereinafter referred to as "Further Development Proposal") of the Project. The sampling process, storage conditions of the excavated marine sediment, treatment process, final backfilling location as well as associated records were inspected and checked by ET and verified by IEC to ensure they were in compliance with the requirements as stipulated in the Waste Management Plan and Further Development Proposal.

Only sampling and backfilling works for treated marine sediment was conducted during the reporting period. The details of the marine sediment sampling, treatment and backfilling can be referred to Annual EM&A Report No.6.

6 Chinese White Dolphin Monitoring

In accordance with the Manual, CWD monitoring by small vessel line-transect survey supplemented by land-based theodolite tracking survey and passive acoustic monitoring should be conducted during construction phase.

The small vessel line-transect survey should be conducted at a frequency of two full surveys per month, while land-based theodolite tracking survey should be conducted at a frequency of one day per month per station at Sha Chau (SC) and Lung Kwu Chau (LKC) during the construction phase as stipulated in the Manual.

6.1 Action and Limit Levels

The Action and Limit Levels for CWD monitoring were formulated by the action response approach using the running quarterly dolphin encounter rates STG and ANI derived from the baseline monitoring data, as presented in the CWD Baseline Monitoring Report. The derived values of Action and Limit Levels for CWD monitoring were summarised in **Table 6.1**.

Table 6.1: Derived Values of Action and Limit Levels for Chinese White Dolphin Monitoring

	NEL, NWL, AW, WL and SWL as a Whole
Action Level ⁽³⁾	Running quarterly ⁽¹⁾ STG < 1.86 & ANI < 9.35
Limit Level ⁽³⁾	Two consecutive running quarterly ⁽²⁾ (3-month) STG < 1.86 & ANI < 9.35
(U	baseline monitoring report) – running quarterly encounter rates STG & ANI of this month will be calculated from the reporting

 Action Level – running quarterly encounter rates STG & ANI of this month will be calculated from the report period and the two preceding survey months.

(2) Limit Level – two consecutive running quarters mean both the running quarterly encounter rates of the preceding month and the running quarterly encounter rates of this month.

(3) Action Level and/or Limit Level will be triggered if both STG and ANI fall below the criteria.

6.2 CWD Monitoring Transects and Stations

6.2.1 Small Vessel Line-transect Survey

Small vessel line-transect surveys were conducted along the transects covering Northeast Lantau (NEL), Northwest Lantau (NWL), Airport West (AW), West Lantau (WL) and Southwest Lantau (SWL) areas as proposed in the Manual, which are consistent with the Agriculture, Fisheries and Conservation Department (AFCD) long-term monitoring programme (except the addition of AW). The AW transect has not been previously surveyed in the AFCD programme due to the restrictions of HKIA Approach Area, nevertheless, this transect was established during the EIA of the 3RS Project and refined in the Manual with the aim to collect project specific baseline information within the HKIA Approach Area to fill the data gap that was not covered by the AFCD programme. This also provided a larger sample size for estimating the density, abundance and patterns of movements in the broader study area of the project.

The planned vessel survey transect lines following the waypoints set for construction phase monitoring as proposed in the Manual are depicted in **Figure 6.1** with the waypoint coordinates of all transect lines given in **Table 6.2**, which are subject to on-site refinement based on the actual survey conditions and constraints.

Waypoint	Easting	Northing	Waypoint	Easting	Northing			
NEL								
1S	813525	820900	6N	818568	824433			
1N	813525	824657	7S	819532	821420			
2S	814556	818449	7N	819532	824209			
2N	814559	824768	8S	820451	822125			
3S	815542	818807	8N	820451	823671			
3N	815542	824882	9S	821504	822371			
4S	816506	819480	9N	821504	823761			
4N	816506	824859	10S	822513	823268			
5S	817537	820220	10N	822513	824321			
5N	817537	824613	11S	823477	823402			
6S	818568	820735	11N	823477	824613			
		N	VL					
1S	804671	814577	5S	808504	821735			
1N	804671	831404	5N	808504	828602			
2Sb	805475	815457	6S	809490	822075			
2Nb	805476	818571	6N	809490	825352			
2Sa	805476	820770	7S	810499	822323			
2Na	805476	830562	7N	810499	824613			
3S	806464	821033	8S	811508	821839			
3N	806464	829598	8N	811508	824254			
4S	807518	821395	9S	812516	821356			
4N	807518	829230	9N	812516	824254			
		A	W					
1W	804733	818205	2W	805045	816912			
1E	806708	818017	2E	805960	816633			
		N	/L					
1W	800600	805450	7W	800400	811450			
1E	801760	805450	7E	802400	811450			
2W	800300	806450	8W	800800	812450			
2E	801750	806450	8E	802900	812450			
3W	799600	807450	9W	801500	813550			
3E	801500	807450	9E	803120	813550			
4W	799400	808450	10W	801880	814500			
4E	801430	808450	10E	803700	814500			
5W	799500	809450	11W	802860	815500			
5E	801300	809450	12S/11E	803750	815500			
6W	799800	810450	12N	803750	818500			
6E	801400	810450						
		SI	VL					
1S	802494	803961	6S	807467	801137			
1N	802494	806174	6N	807467	808458			
2S	803489	803280	7S	808553	800329			
2N	803489	806720	7N	808553	807377			
3S	804484	802509	8S	809547	800338			
3N	804484	807048	8N	809547	807396			
4S	805478	802105	9S	810542	800423			
4N	805478	807556	9N	810542	807462			
5S	806473	801250	10S	811446	801335			
5N	806473	808458	10N	811446	809436			

Table 6.2: Coordinates of Transect Lines in NEL, NWL, AW, WL and SWL Survey Areas

6.2.2 Land-based Theodolite Tracking Survey

Land-based theodolite tracking survey stations were set up at two locations, one facing east/south/west on the southern slopes of Sha Chau (SC), and the other facing north/northeast/northwest at Lung Kwu Chau (LKC). The stations (D and E) are depicted in **Figure 6.2** and shown in **Table 6.3** with position coordinates, height of station and approximate distance of consistent theodolite tracking capabilities for CWD.

Table 6.3: Land-based Theodolite Survey Station Details

Stations	Location	Geographical Coordinates	Station Height (m)	Approximate Tracking Distance (km)
D	Sha Chau (SC)	22° 20' 43.5" N 113° 53' 24.66" E	45.66	2
E	Lung Kwu Chau (LKC)	22° 22' 44.83" N 113° 53' 0.2" E	70.40	3

6.3 CWD Monitoring Methodology

6.3.1 Small Vessel Line-transect Survey

Small vessel line-transect surveys provided data for density and abundance estimation and other assessments using distance-sampling methodologies, specifically, line-transect methods.

The surveys involved small vessel line-transect data collection and have been designed to be similar to, and consistent with, previous surveys for the AFCD for their long-term monitoring of small cetaceans in Hong Kong. The survey was designed to provide systematic, quantitative measurements of density, abundance and habitat use.

As mentioned in **Section 6.2.1**, the transects covered NEL, NWL, AW, WL and SWL areas as proposed in the Manual, which are consistent with the AFCD long-term monitoring programme (except AW). There are two types of transect lines:

- Primary transect lines: the parallel and zigzag transect lines as shown in Figure 6.1; and
- Secondary transect lines: transect lines connecting between the primary transect lines and going around islands.

All data collected on both primary and secondary transect lines were used for analysis of sighting distribution, group size, activities including association with fishing boat, and mother-calf pairs. Only on-effort data collected under favourable conditions of Beaufort 0-3 and visibility of approximately 1200 m or beyond were used for analysis of the CWD encounter rates.

A 15-20m vessel with a flying bridge observation platform about 4 to 5m above water level and unobstructed forward view, and a team of three to four observers were deployed to undertake the surveys. Two observers were on search effort at all times when following the transect lines with a constant speed of 7 to 8 knots (i.e. 13 to 15 km per hour), one using 7X handheld binoculars and the other using unaided eyes and recording data.

During on-effort survey periods, the survey team recorded effort data including time, position (waypoints), weather conditions (Beaufort sea state and visibility) and distance travelled in each series with assistance of a handheld GPS device. The GPS device also continuously and automatically logged data including time, position (latitude and longitude) and vessel speed throughout the entire survey.

When CWDs were seen, the survey team was taken off-effort, the dolphins were approached and photographed for photo-ID information (using a Canon 7D [or similar] camera and long 300 mm+

telephoto lens), then followed until they were lost from view. At that point, the boat returned (off effort) to the survey line at the closest point after obtaining photo records of the dolphin group and began to survey on effort again.

Focal follows of dolphins would be used for providing supplementary information only where practicable (i.e. when individual dolphins or small stable groups of dolphins with at least one member that could be readily identifiable with unaided eyes during observations and weather conditions are favourable). These would involve the boat following (at an appropriate distance to minimise disturbance) an identifiable individual dolphin for an extended period of time, and collecting detailed data on its location, behaviour, response to vessels, and associates.

6.3.2 Photo Identification

CWDs can be identified by their unique features like presence of scratches, nick marks, cuts, wounds, deformities of their dorsal fin and distinguished colouration and spotting patterns.

When CWDs were observed, the survey team was taken off-effort, the dolphins were approached and photographed for photo-ID information (using a Canon 7D [or similar] camera and long 300 mm+ telephoto lens). The survey team attempted to photograph both sides of every single dolphin in the group as the colouration and spotting pattern on both sides may not be identical. The photos were taken at the highest available resolution and stored on Compact Flash memory cards for transferring into a computer.

All photos taken were initially examined to sort out those containing potentially identifiable individuals. These sorted-out images would then be examined in detail and compared to the CWD photo-identification catalogue established for 3RS Project during the baseline monitoring stage.

6.3.3 Land-based Theodolite Tracking Survey

Land-based theodolite tracking survey obtains fine-scale information on the time of day and movement patterns of the CWDs. A digital theodolite (Sokkia/Sokkisha Model DT5 or similar equipment) with 30-power magnification and 5-s precision was used to obtain the vertical and horizontal angle of each dolphin and vessel position. Angles were converted to geographic coordinates (latitude and longitude) and data were recorded using *Pythagoras* software, Version 1.2. This method delivers precise positions of multiple spatially distant targets in a short period of time. The technique is fully non-invasive, and allows for time and cost-effective descriptions of dolphin habitat use patterns at all times of daylight.

Three surveyors (one theodolite operator, one computer operator, and one observer) were involved in each survey. Observers searched for dolphins using unaided eyes and handheld binoculars (7X50). Theodolite tracking sessions were initiated whenever an individual CWD or group of CWDs was located. Where possible, a distinguishable individual was selected, based on colouration, within the group. The focal individual was then continuously tracked via the theodolite, with a position recorded each time the dolphin surfaced. In case an individual could not be positively distinguished from other members, the group was tracked by recording positions based on a central point within the group whenever the CWD surfaced. Tracking continued until animals were lost from view; moved beyond the range of reliable visibility (>1-3km, depending on station height); or environmental conditions obstructed visibility (e.g., intense haze, Beaufort sea state >4, or sunset), at which time the research effort was terminated. In addition to the tracking of CWD, all vessels that moved within 2-3km of the station were tracked, with effort made to obtain at least two positions for each vessel.

Theodolite tracking included focal follows of CWD groups and vessels. Priority was given to tracking individual or groups of CWD. The survey team also attempted to track all vessels moving within 1 km of the focal CWD.

6.4 Monitoring Results and Observations

6.4.1 Small Vessel Line-transect Survey

Survey Effort

Within this reporting period, two complete sets of small vessel line-transect surveys were conducted on the 3, 7, 11, 17, 19, 20, 24 and 27 October 2022 covering all transects in NEL, NWL, AW, WL and SWL survey areas for twice.

A total of around 451.95 km of survey effort was collected from these surveys and 347.17 km of the survey effort was being conducted under favourable weather condition (i.e. Beaufort Sea State 3 or below with favourable visibility). Details of the survey effort are given in **Appendix C**.

Sighting Distribution

In the current reporting period, 12 sightings with 37 dolphins were sighted. All these sightings were on-effort records under favourable weather condition (i.e. Beaufort Sea State 3 or below with favourable visibility). Details of cetacean sightings are presented in **Appendix C**.

Distribution of all CWD sightings recorded in the current reporting period is illustrated in **Figure 6.3**. CWD groups in WL were recorded at waters from Tai O to Fan Lau, with a cluster of CWD groups observed at waters near Yi O. In SWL, the only CWD sighting was recorded at central part of waters in the survey area. There was no CWD sighting recorded in NEL or NWL survey areas during the reporting period.

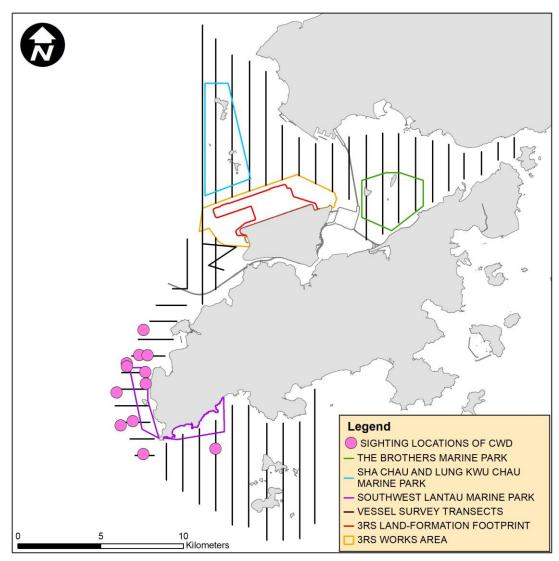


Figure 6.3: Sightings Distribution of Chinese White Dolphins

Remarks: (1) Please note that there are 12 pink circles on the map indicating the sighting locations of CWDs. Some of them were very close to each other and therefore may appear overlapped on this distribution map. (2) Marine park excludes land area and the landward boundary generally follows the high water mark along the coastline.

Encounter Rate

Two types of dolphin encounter rates were calculated based on the vessel survey data. They included the number of dolphin sightings per 100 km survey effort (STG) and total number of dolphins per 100 km survey effort (ANI) in the whole survey area (i.e. NEL, NWL, AW, WL and SWL). In the calculation of dolphin encounter rates, only survey data collected under favourable weather condition (i.e. Beaufort Sea State 3 or below with favourable visibility) were used. The formulae used for calculation of the encounter rates are shown below:

Encounter Rate by Number of Dolphin Sightings (STG)

$$STG = \frac{Total No. of On - effort Sightings}{Total Amount of Survey Effort (km)} x 100$$

Encounter Rate by Number of Dolphins (ANI)

$$ANI = \frac{Total \ No. \ of \ Dolphins \ from \ On - effort \ Sightings}{Total \ Amount \ of \ Survey \ Effort \ (km)} \ x \ 100$$

(Notes: Only data collected under Beaufort 3 or below condition were used)

In this reporting period, a total of around 347.17 km of survey effort was conducted under Beaufort Sea State 3 or below with favourable visibility, whilst a total number of 12 on-effort sightings with 37 dolphins were sighted under such condition. Calculation of the encounter rates for the month are shown in **Appendix C**.

For the running quarter of the reporting period (i.e., from August to October 2022), a total of around 1223.66 km of survey effort was conducted under Beaufort Sea State 3 or below with favourable visibility, whilst a total number of 38 on-effort sightings and a total number of 135 dolphins from on-effort sightings were obtained under such condition. Calculation of the running quarterly encounter rates are shown in **Appendix C**.

The STG and ANI of CWD in the whole survey area (i.e. NEL, NWL, AW, WL and SWL) during the reporting period and during the running quarter are presented in **Table 6.4** below and compared with the Action Level. The running quarterly encounter rates STG and ANI remain above the Action Level, thus the Action Level is not triggered.

Table 6.4: Comparison of CWD Encounter Rates of the Whole Survey Area with Action Levels

	Encounter Rate (STG)	Encounter Rate (ANI)
October 2022	3.46	10.66
Running Quarter from August to October 2022 ⁽¹⁾	3.11	11.03
Action Level	Running quarterly ⁽¹⁾ S	ΓG < 1.86 & ANI < 9.35

Note: (1) Running quarterly encounter rates STG & ANI were calculated from data collected in the reporting period and the two preceding survey months, containing six sets of transect surveys for all monitoring areas. Action Level will be triggered if both STG and ANI fall below the criteria.

Group Size

In the current reporting period, 12 groups of 37 dolphins in total were sighted, and the average group size of CWDs was 3.1 dolphins per group. The number of CWD sightings with medium group size (i.e. 3-9 dolphins) was slightly more than that of CWD sightings with small group size (i.e. 1-2 dolphins). No CWD sighting with large group size (i.e. 10 or more dolphins) was recorded in the current reporting period.

Activities and Association with Fishing Boats

There were four CWD sightings recorded engaging in foraging activities in the current reporting period in SWL and WL survey areas. No association with operating fishing boat was recorded.

Mother-calf Pair

In this reporting period, there were four CWD sightings recorded with mother-and-unspotted juvenile pair in the current reporting period, and these sightings were all spotted in WL survey area.

6.4.2 Photo Identification

In the current reporting period, a total number of 20 different CWD individuals were identified for totally 22 times. A summary of photo identification works is presented in **Table 6.5**. Representative photos of these individuals are given in **Appendix C**.

Individual ID	Date of Sighting (dd-mmm- yy)	Sighting Group No.	Area	Individual ID	Date of Sighting (dd-mmm- yy)	Sighting Group No.	Area
SLMM002	3-Oct-22	8	WL	WLMM018	3-Oct-22	6	WL
	20-Oct-22	3	WL	WLMM052	3-Oct-22	4	WL
SLMM007	3-Oct-22	5	WL	WLMM071	20-Oct-22	1	WL
SLMM014	27-Oct-22	3	SWL	WLMM109	3-Oct-22	7	WL
SLMM023	3-Oct-22	7	WL	WLMM114	20-Oct-22	2	WL
SLMM025	3-Oct-22	6	WL	WLMM118	3-Oct-22	6	WL
SLMM037	20-Oct-22	3	WL	WLMM131	3-Oct-22	8	WL
SLMM052	3-Oct-22	6	WL	WLMM152	3-Oct-22	5	WL
SLMM058	3-Oct-22	3	WL			6	WL
WLMM001	20-Oct-22	2	WL	WLMM168	20-Oct-22	1	WL
WLMM007	3-Oct-22	6	WL	WLMM176	3-Oct-22	4	WL

Table 6.5: Summary of Photo Identification

6.4.3 Land-based Theodolite Tracking Survey

Survey Effort

Land-based theodolite tracking surveys were conducted at LKC on 17 October 2022 and at SC on 27 October 2022, with a total of two days of land-based theodolite tracking survey effort accomplished in this reporting period. No CWD group was tracked off LKC or SC stations during the reporting period. Information of survey effort and CWD groups are presented in **Table 6.6**. Details of the survey effort are presented in **Appendix C**.

Table 6.6: Summary of Survey Effort and CWD Group of Land-based Theodolite Tracking

Land-based Station	No. of Survey Sessions	Survey Effort (hh:mm)	No. of CWD Groups Sighted	CWD Group Sighting per Survey Hour
Lung Kwu Chau (LKC)	1	6:00	0	0
Sha Chau (SC)	1	6:00	0	0
TOTAL	2	12:00	0	0

6.5 **Progress Update on Passive Acoustic Monitoring**

Underwater acoustic monitoring using Passive Acoustic Monitoring (PAM) should be undertaken during land formation related construction works. Both C-POD and F-POD are considered as effective PAM devices in detecting CWD occurrence, and F-POD was the main PAM device deployed where feasible. During this reporting period, the F-POD was retrieved on 20 October 2022 and subsequently re-deployed underwater and positioned at south of Sha Chau Island

inside the SCLKCMP (**Figure 6.4**). Acoustic data would be reviewed to give an indication of CWD occurrence patterns and anthropogenic noise information. Analysis would involve use of proprietary software for objective automated data analyses and experienced analysts to perform visual validation for assessment of dolphin detection. As the period of data collection and analysis takes about four months, PAM results could not be reported in monthly intervals but report for supplementing the annual CWD monitoring analysis.

6.6 Site Audit for CWD-related Mitigation Measures

During the reporting period, no dolphin observation station was required for construction works in accordance with the DEZ Plan. Trainings for the proposed dolphin observers on the implementation of DEZ monitoring were provided by the ET, with a cumulative total of 704 individuals being trained and the training records kept by the ET. From the contractors' records, no dolphin or other marine mammals were observed within or around the silt curtain during this reporting month. These contractors' records were also audited by the ET during site inspection.

Audits of acoustic decoupling measures for construction vessels were carried out during weekly site inspection and the observations are summarised in **Section 7.1**. Audits of SkyPier high speed ferries route diversion and speed control and construction vessel management are presented in **Section 7.4** and **Section 7.5** respectively.

6.7 Timing of reporting CWD Monitoring Results

Detailed analysis of CWD monitoring results collected by small vessel line-transect survey will be provided in future quarterly reports. Detailed analysis of CWD monitoring results collected by land-based theodolite tracking survey and PAM will be provided in future annual reports after a larger sample size of data has been collected.

6.8 Summary of CWD Monitoring

Monitoring of CWD was conducted with two complete sets of small vessel line-transect surveys and two days of land-based theodolite tracking survey effort. The running quarterly encounter rates STG and ANI in the reporting period did not trigger the Action Level for CWD monitoring.

7 Environmental Site Inspection and Audit

7.1 Environmental Site Inspection

Site inspections of the construction works to audit the implementation of proper environmental pollution control and mitigation measures for the Project were conducted by ET and IEC on a weekly and bi-weekly basis, respectively. The weekly site inspection schedule of the construction works is provided in **Appendix B**. Besides, physically ad-hoc site inspections were also conducted by ET and IEC if environmental problems were identified, or subsequent to receipt of an environmental complaint, or as part of the investigation work. These site inspections provided a direct means to reinforce the specified environmental protection requirements and pollution control measures in construction sites.

During site inspections, environmental situation, status of implementation of pollution control and mitigation measures were observed. Environmental documents and site records, including waste disposal record, maintenance record of environmental equipment, and relevant environmental permit and licences, were also checked on site. Observations were recorded in the site inspection checklist and passed to the contractor together with the recommended mitigation measures where necessary in order to advise contractors on environmental improvement, awareness and on-site enhancement measures. The observations were made with reference to the following information during the site inspections:

- The EIA and EM&A requirements;
- Relevant environmental protection laws, guidelines, and practice notes;
- The EP conditions and other submissions under the EP;
- Monitoring results of EM&A programme;
- Works progress and programme;
- Proposal of individual works;
- Contract specifications on environmental protection; and
- Previous site inspection results.

Good site practices were observed in site inspections during the reporting period. Advice was given when necessary to ensure the construction workforce were familiar with relevant procedures, and to maintain good environmental performance on site. Regular toolbox talks on environmental issues were organised for the construction workforce by the contractors to ensure understanding and proper implementation of environmental protection and pollution control mitigation measures.

A summary of implementation status of the environmental mitigation measures for the construction phase of the Project during the reporting period is provided in **Appendix A**.

7.2 Landscape and Visual Mitigation Measures

Implementation of applicable landscape and visual mitigation measures (reference to the environmental protection measures CM1 – CM10 in **Appendix A**) was monitored in accordance with the Manual. All measures undertaken by both the contractor and the landscape contractor during the construction phase and first year of the operation phase shall be audited by a landscape architect, as a member of the ET, on a regular basis to ensure compliance with the intended aims of the measures. Site inspections shall be undertaken at least once every two months during the operation phase.

The implementation status of the environmental protection measures is summarized below in **Table 7.1**. Examples of landscape and visual mitigation measures are shown in **Table 7.2**. The

monitoring programme for detailed design, construction, establishment works and long term management (10 years) stages is presented in **Table 7.3**. Event and Action Plan for Landscape and Visual impacts is stated in **Table 7.4**.

Table 7.1: Landscape and Visual – Construction Phase Audit Summary

Landscape and Visual Mitigation Measures during Construction	Implementation Status	Relevant Contract(s) in the Reporting Period
CM1- The construction area and contractor's temporary works areas shall be minimised to avoid impacts on adjacent landscape.	The implementation of mitigation measures was checked by ET during weekly site inspection and reported by the Contractors during the monthly Environmental Management Meetings. Implementation of the measures	All works contracts
CM2 – Reduction of construction period to practical minimum	CM5, CM6 and CM7 by Contractors was observed.	
CM3 – Phasing of the construction stage to reduce visual impacts during the construction phase.		
CM4 – Construction traffic (land and sea) including construction plants, construction vessels and barges shall be kept to a practical minimum.		
CM5 – Erection of decorative mesh screens or construction hoardings around works areas in visually unobtrusive colours.		
CM6 – Avoidance of excessive height and bulk of site buildings and structures		
CM7 – Control of night-time lighting by hooding all lights and through minimisation of night working periods		
CM8 – All existing trees shall be carefully protected during construction. Detailed Tree Protection Specification shall be provided in the Contract Specification. Under this specification, the Contractor shall be required to submit, for approval, a detailed working method statement for the protection of trees prior to undertaking any works adjacent to all retained trees, including trees in contractor's works areas	Tree Protection Specifications were provided in the relevant Contract Specifications respectively for implementation by the Contractors under the Project. The Contractors' performance on the implementation of the tree maintenance and protection measures were observed and checked by the ET weekly during construction period.	3302, 3508, 3801

Landscape and Visual Mitigation Measures during Construction	Implementation Status	Relevant Contract(s) in the Reporting Period
CM9 – Trees unavoidably affected by the works shall be transplanted where practical. A detailed Tree Transplanting Specification shall be provided in the Contract Specification, if applicable. Sufficient time for necessary tree root and crown preparation periods shall be allowed in the project programme	Tree Transplanting Specifications were provided in the relevant Contract Specifications respectively for implementation by the Contractors under the Project where trees would unavoidably be affected by the construction works. The Contractors were required to submit Method Statements for tree transplanting prior to the transplanting works. Tree inspections were conducted by ET to check the tree transplanting works implemented by the Contractors on site. The Contractors' performance on the implementation of trees maintenance and protection measures on transplanted trees were observed and checked by the	
	ET bi-monthly during the 12-month establishment period after the completion of each batch of transplanting works. Long term management of the transplanted trees was currently monitored by ET annually.	
CM10 – Land formation works shall be followed with advanced hydroseeding around taxiways and runways as soon as practical	The Contractor's performance on the implementation of advanced hydroseeding works was observed and checked by the ET during weekly site inspection.	3303



Erection of site hoardings around works area in unobtrusive colours (CM5)	Avoidance of excessive height and bulk of site buildings (CM6)	Control of night-time lighting using light hooding and minimisation of night working period (CM7)
General view of tree protection zone for retained tree (CM8)	General view of a transplanted tree (CM9)	General view of advanced hydroseeding around taxiways and runways (CM10)

In accordance with the Updated EM&A Manual, all existing trees shall be protected carefully during construction. Trees unavoidably affected by the works shall be transplanted where practical. In this reporting period, the cumulative total number of retained trees and transplanted trees under the Project remained unchanged (i.e. 36 and 26 respectively) comparing to the previous reporting period. Details of the retained trees, transplanted trees and to-be-transplanted trees under the Project are summarized in **Table 7.5**.

Details of the retained trees are to be discussed in the Quarterly EM&A reports.

Stage	Monitoring Task	Monitoring Report	Form of Approval	Frequency
Detailed Design	Checking of design works against the recommendations of the landscape and visual impact assessments within the EIA shall be undertaken during detailed design and tender stage, to ensure that they fulfil the intention of the mitigation measures. Any changes to the design, including design changes on site shall also be checked.	Report by AAHK / PM confirming that the design conforms to requirements of EP.	Approved by Client	At the end of the Detailed Design Phase
Construction	Checking of the contractor's operations during the construction period.	Report on Contractor's compliance, by ET	Counter signature of report by IEC	Weekly
Establishment Works	Checking of the planting works during the twelve-month Establishment Period after completion of each batch of transplanting works.	Report on Contractor's compliance, by ET	Counter signature of report by IEC	Every two months
Long Term Management (10 year)	Monitoring of the long-term management of the planting works in the period up to 10 years after completion of each batch of transplanting works.	Report on Compliance by ET or Maintenance Agency as appropriate	Counter signature of report by Management Agency	Annually

Table 7.4: Event and Action Plan for Landscape and Visual

Event Action Level	Action			
	ET	IEC	AAHK / PM	Contractor
Design Check	Check final design conforms to the requirements of EP and prepare report.	Check report. Recommend remedial design if necessary.	Undertake remedial design if necessary.	
Non-conformity on one occasion	Identify source.	Check report.	Notify Contractor.	Amend working methods to prevent

Event Action Level		Action		
	Inform IEC and AAHK / PM. Discuss remedial actions with IEC, AAHK / PM and Contractor. Monitor remedial actions until rectification has been completed.	Check Contractor's working method. Discuss with ET and Contractor on possible remedial measures. Advise AAHK / PM on effectiveness of proposed remedial measures. Check implementation of remedial measures.	Ensure remedial measures are properly implemented.	recurrence of non- conformity. Rectify damage and undertake additional action necessary.
Repeated Non- conformity	Identify source. Inform IEC and AAHK / PM. Increase monitoring frequency. Discuss remedial actions with IEC, AAHK / PM and Contractor. Monitor remedial actions until rectification has been completed. If non-conformity stops, cease additional monitoring.	Check monitoring report. Check Contractor's working method. Discuss with ET and Contractor on possible remedial measures. Advise AAHK / PM on effectiveness of proposed remedial measures. Supervise implementation of remedial measures.	Notify Contractor. Ensure remedial measures area properly implemented.	Amend working methods to prevent recurrence of non- conformity. Rectify damage and undertake additional action necessary.

Table 7.5: Summary of the Number of Retained, Transplanted and To-be-transplantedTrees in the Reporting Period

Contract	Retain (nos.)	Transplant	Transplanted (nos.)	
		Establishment Period	Maintenanc e Period	(nos.)
3302	9	0	0	0
3503	0	0	9	0
3508(1)	24	0	12	0
3602	0	0	0	0
3801	3	0	5(2)	0
Sub-total	36	0	26	0
Provisional				
Contract	Retain (nos.)	Transplant	ed (nos.)	To-be-transplanted (nos.)
3508 ⁽¹⁾	50	0		10
Sub-total	50	0		10
Grand Total	86	26	;	10

Notes:

(1) As some of the site areas have been handed over to Contract 3508, Contractor of Contract 3508 is currently managing the trees that are located within their site area. Existing trees to be managed by Contract 3508 is subject to change after initial tree surveys for each batch of site areas have been conducted by the Contractor.

(2) Three transplanted trees (CT1194, CT1794 and CT1795) were subsequently felled after transplantation. Please refer to **Table 7.6** for details.

Summary of the updated transplanted trees and photos are presented in Table 7.6.

Tree ID	Transplant Date	Management Stage	Management Agency	Remarks
CT276	3 May 2018	Long Term Management period Jun 2019 – May 2028	Southern Landside Petrol Filling Station	Establishment Period was completed. Next inspection will be conducted in February 2023. Photos
CT1253	4 May 2018	<u>Long Term Management period</u> Jun 2019 – May 2028	Southern Landside Petrol Filling Station	 of the last inspection in February 2022 can be referred to Table 7.7 o the Construction Phase Monthly EM&A Report No.74.
T835	22 Jan 2020	<u>Long Term Management period</u> Feb 2021 – Jan 2030	ААНК	Establishment Period was completed. Next inspection will be conducted in February 2023. Photos
T836	13 Dec 2019	<u>Long Term Management period</u> Feb 2021 – Jan 2030	ААНК	of the last inspection in February 2022 can be referred to Table 7.7 o the Construction Phase Monthly
T838	22 Jan 2020	Long Term Management period Feb 2021 – Jan 2030	ААНК	EM&A Report No.74.
T812	21 Dec 2020	Long Term Management period Jan 2022 – Dec 2031	ААНК	Establishment Period was completed. Next inspection will be
T814	20 Dec 2020	Long Term Management period Jan 2022 – Dec 2031	ААНК	 conducted in December 2022 Photos of the last inspection in December 2021 can be referred to
T815	15 Dec 2020	Long Term Management period Jan 2022 – Dec 2031	ААНК	 Table 7.7 of the Construction Phase Monthly EM&A Report No.72.
T829	18 Dec 2020	Long Term Management period Jan 2022 – Dec 2031	ААНК	_
T830	14 Dec 2020	Long Term Management period Jan 2022 – Dec 2031	ААНК	_
T831	19 Dec 2020	Long Term Management period Jan 2022 – Dec 2031	ААНК	_
T1493	6 Jul 2021	Long Term Management period Aug 2022 – Jul 2031	Contract 3508	Establishment Period was completed. Next inspection will be
T1494	6 Jul 2021	Long Term Management period Aug 2022 – Jul 2031	Contract 3508	 conducted in July 2023. Photos of the last inspection in July 2022 can be referred to Table 7.7 of the
T1495	10 Jul 2021	Long Term Management period Aug 2022 – Jul 2031	Contract 3508	 Construction Phase Monthly EM&A Report No.79.
T1496	5 Jul 2021	Long Term Management period Aug 2022 – Jul 2031	Contract 3508	-
T1497	5 Jul 2021	Long Term Management period Aug 2022 – Jul 2031	Contract 3508	-
T1498	29 Jun 2021	Long Term Management period Aug 2022 – Jul 2031	Contract 3508	_
T1499	29 Jun 2021	Long Term Management period Aug 2022 – Jul 2031	Contract 3508	_
T1500	30 Jun 2021	Long Term Management period Aug 2022 – Jul 2031	Contract 3508	_
T1501	30 Jun 2021	Long Term Management period Aug 2022 – Jul 2031	Contract 3508	-

Table 7.6: Summary of the Transplanted Trees Updated in the Reporting Period

Tree ID	Transplant Date	Management Stage	Management Agency	Remarks
T1502	5 Jul 2021	Long Term Management period Aug 2022 – Jul 2031	Contract 3508	
T1503	6 Jul 2021	Long Term Management period Aug 2022 – Jul 2031	Contract 3508	-
T1504	24 Jun 2021	Long Term Management period Aug 2022 – Jul 2031	Contract 3508	-
CT1194	4 May 2018	<u>Long Term Management period</u> Jun 2019 – May 2028	Southern Landside Petrol Filling Station	Establishment Period was completed. Uprooted and collapsed due to Typhoon Higos on 18 August 2020. Tree removal was conducted as recommended by tree specialist of the contractor of Southern Landside Petrol Filing Station.
CT1794	3 May 2018	Long Term Management period Jun 2019 – May 2028	AsiaWorld-Expo	Establishment Period was completed. The tree within the land parcel was acquired by the government for construction of emergency hospital to handle COVID19 pandemic at AsiaWorld- Expo. The tree was felled in late 2020.
CT1795	3 May 2018	<u>Long Term Management period</u> Jun 2019 – May 2028	AsiaWorld-Expo	Establishment Period was completed. The tree within the land parcel was acquired by the government for construction of emergency hospital to handle COVID19 pandemic at AsiaWorld- Expo. The tree was felled in late 2020.

7.3 Land Contamination Assessment

The Supplementary CAP was submitted to EPD pursuant to EP Condition 2.20. The CARs for Golf Course and T2 Emergency Power Supply Systems (EPSS) were submitted to EPD in accordance with EP Condition 1.9 and the Supplementary CAP in which no land contamination issues were identified. EPD has issued no further comment for aforesaid CARs. No leakage was found after the removal of underground fuel pipelines of T2 EPSS and all required additional photos have been submitted to EPD.

According to the approved supplementary CAP, there are 3 remaining locations where site reappraisal / additional site investigation are proposed. Based on the latest construction information, there is no development programme for these locations at this stage. As such, the status of site re-appraisal/ additional site investigation shall be further updated upon latest development programme is available.

7.4 Audit of SkyPier High Speed Ferries

The Marine Travel Routes and Management Plan for High Speed Ferries of SkyPier (the SkyPier Plan) was submitted to the Advisory Council on the Environment for comment and subsequently submitted to and approved by EPD in November 2015 under EP Condition 2.10. The approved SkyPier Plan is available on the dedicated website of the Project. In the SkyPier Plan, AAHK has committed to implement the mitigation measure of requiring HSFs of SkyPier travelling between HKIA and Zhuhai / Macau to start diverting the route with associated speed control across the area, i.e. Speed Control Zone (SCZ), with high CWD abundance. The route diversion and speed restriction at the SCZ have been implemented since 28 December 2015.

Due to the COVID-19 pandemic, all SkyPier HSF services to/from Zhuhai and Macau have been suspended from 25 March 2020 until further notice. No ferry movement between HKIA SkyPier and Zhuhai and Macau was recorded in October 2022. Key audit findings for the SkyPier HSFs travelling to/from Zhuhai and Macau against the requirements of the SkyPier Plan during the reporting period are summarised in **Table 7.7**.

The daily movement of all SkyPier HSFs, including those not using the diverted route, in this reporting period (i.e., 3 daily movements) were within the maximum daily cap of 125 daily movements. Status of compliance with the annual daily average of 99 movements will be further reviewed in the Annual EM&A Report.

As updated by CLP Power, the construction works of the Hong Kong Offshore LNG Terminal Project may affect the route diversion operation of the SkyPier HSFs from Q1 to Q4 2022. The captains were informed on the issue and ET will continue to closely monitor the implementation of the SkyPier Plan in the period.

Requirements in the SkyPier Plan	1 to 31 October 2022
Total number of ferry movements recorded and audited for HSF to/from Zhuhai and Macau	0
Use diverted route and enter / leave SCZ through Gate Access Points	0 deviation
A maximum daily cap of 125 movements for all SkyPier HSFs including those not using diverted route	3 daily movement

7.5 Audit of Construction and Associated Vessels

The updated MTRMP-CAV was approved by EPD on 31 May 2022 under EP Condition 2.9. The approved Plan is available on the dedicated website of the Project.

ET carried out the following actions during the reporting period:

- The MSS automatically recorded deviation cases such as speeding, entering no entry zone and not travelling through the designated gate. ET conducted checking to ensure the MSS records deviation cases accurately.
- Deviations such as speeding in the works area, entered no entry zone, and entering from non-designated gates were identified. All the concerned contractors were reminded to comply with the requirements of the MTRMP-CAV during the bi-weekly Construction Traffic Control Centre (CTCC) audit.
- Three-month rolling programmes (one month record and three months forecast) for construction vessel activities were received from the contractors in order to help maintain the number of construction and associated vessels on site to a practicable minimal level.

7.6 Implementation of Dolphin Exclusion Zone

The DEZ Plan was submitted in accordance with EP Condition 3.1 (v) requirement and Section 10.3 of the Manual, and approved in April 2016 by EPD.

During the reporting period, there was no dolphin observation station required for construction works in accordance with the DEZ Plan .

7.7 Status of Submissions under Environmental Permits

The current status of submissions under the EP up to the reporting period is presented in **Table 7.8**.

EP Condition	Submission	Status
2.1	Complaint Management Plan	
2.4	Management Organizations	-
2.5	Construction Works Schedule and Location Plans	-
2.7	Marine Park Proposal	-
2.8	Marine Ecology Conservation Plan	-
2.9	Marine Travel Routes and Management Plan for Construction and Associated Vessels	-
2.10	Marine Travel Routes and Management Plan for High Speed Ferries of SkyPier	-
2.11	Marine Mammal Watching Plan	-
2.12	Coral Translocation Plan	 Accepted / approved by EPD
2.13	Fisheries Management Plan	
2.14	Egretry Survey Plan	-
2.15	Silt Curtain Deployment Plan	-
2.16	Spill Response Plan	-
2.17	Detailed Plan on Deep Cement Mixing	_
2.18	Landscape & Visual Plan	_
2.19	Waste Management Plan	_
2.20	Supplementary Contamination Assessment Plan	_
3.1	Updated EM&A Manual	_
3.4	Baseline Monitoring Reports	

Table 7.8: Status of Submissions under Environmental Permit

7.8 Compliance with Other Statutory Environmental Requirements

During the reporting period, environmental related licenses and permits required for the construction activities were checked. No non-compliance with environmental statutory requirements was recorded. The latest statuses of the environmental licenses and permits in the reporting period are presented in **Appendix E**.

7.9 Analysis and Interpretation of Complaints, Notification of Summons and Status of Prosecutions

7.9.1 Complaints

A complaint regarding dust issue at Tuen Mun Public Cargo Working Area (TMPCWA) was received on 3 October 2022. The case was investigated by ET in accordance with the Manual and the Complaint Management Plan of the Project. The ET recognized the location, identified a related contractor and requested them to provide information regarding the complaint. According to the information received, the wheel washing facility at Western Quay (WQ) was reported as out of order and manual wheel washing with high pressure water jet was deployed during the alleged period. The contractor confirmed that the wheels and body of the concerned concrete lorry were all manually washed before embarking on RoRo barge. At ET's weekly site inspections and ad-hoc site inspection, wheel washing facility was observed malfunctioning at WQ and manual wheel washing with high pressure water jet for vehicles was deployed. The contractor was reminded to repair the wheel washing facility and no observation related to the wheel washing facility at North Eastern Quay (NEQ) was recorded in the checklist. At the subsequent ad-hoc site inspection, it was noted that the wheel washing facility at WQ was still out of order and manual wheel washing with high pressure water jet was provided to vehicles before they embarked on RoRo barge. Having said that, the contractor was reminded to ensure the cleanliness of the deck of RoRo barge and no observation related to the wheel washing facility at NEQ was recorded.

ET, IEC and AAHK also conducted ad-hoc off-site inspections in regards of the condition at TMPCWA. During the inspections, the wheels of disembarking vehicles were noted washed and the general condition of TMPCWA was observed dusty. ET would continue to monitor the related contractor's performance on wheel washing at WQ and the cleanliness of the decks of RoRo barges, and remind all 3RS contractors to ensure the wheels and body of their vehicles are washed before leaving their respective site boundaries. Hence, the case was considered closed.

7.9.2 Notifications of Summons or Status of Prosecution

Neither notification of summons nor prosecution was received during the reporting period.

7.9.3 Cumulative Statistics

Cumulative statistics on complaints, notifications of summons and status of prosecutions are summarised in **Appendix F**.

8 Future Key Issues and Other EIA & EM&A Issues

8.1 Construction Programme for the Coming Reporting Period

Key activities anticipated in the next reporting period for the Project will include the following:

Reclamation Works:

Contract 3206 Main Reclamation Works

- Seawall construction; and
- Backfilling works.

Airfield Works:

Contract 3302 Eastern Vehicular Tunnel Advance Works

- Construction of tunnel structure;
- Pipe and drainage diversion works;
- Utilities and backfilling works; and
- Stockpiling.

Contract 3303 Third Runway and Associated Works

- Excavation and concreting works;
- Cable laying and ducting works; and
- Pavement work.

Contract 3305 Airfield Ground Lighting System

Software development.

Contract 3306 Observation Facility Control System Supporting Interim 2RS and 3RS

• Equipment installation.

Contract 3307 Fire Training Facility

- Architectural, builder's and finishing works;
- Drainage and utilities works;
- Building construction.

Contract 3308 Foreign Object Debris Detection System

Rectification work for handover sensor system.

Contract 3310 North Runway Modification Works

- Architectural, builder's work and finishing works;
- Excavation works;
- Seawall construction;
- Construction of stormwater drainage;
- Construction of walls and slabs;
- Installation of pipe piles; and
- Backfilling works.

Third Runway Concourse

Contract 3403 New Integrated Airport Centres Building and Civil Works

- Roofing installation and steel frame erection of covered walkway; and
- Alterations and additions works.

Contract 3404 Integrated Airport Control System

• System maintenance.

Contract 3405 Third Runway Concourse Foundation and Substructure Works

- Bored piling;
- Structure works;
- Excavation; and
- Road formation.

Contract 3408 Third Runway Concourse and Apron Works

- Reinforced concrete works;
- Site setup works;
- Excavation; and
- Building construction.

Terminal 2 Expansion:

Contract 3508 Terminal 2 Expansion Works

- Excavation and footing construction;
- Viaduct Pier and temporary road construction;
- Pump station and electrical station construction;
- Demolition works; and
- Architectural, builder's work and finishing works.

Automated People Mover (APM) and Baggage Handling System (BHS):

Contract 3601 New Automated People Mover System (TRC Line)

• Guidebeam installation.

Contract 3602 Existing APM System Modification Works

- Erection and fixing of power rail; and
- Concrete plinth construction.

Contract 3603 Baggage Handling System (BHS)

BHS installation.

Construction Support (Facilities):

Contract 3721 Construction Support Infrastructure Works

Watermain connection works.

Contract 3723 Construction Support Facilities

Clearance works.

Airport Support Infrastructure:

Contract 3801 APM and BHS Tunnels on Existing Airport Island

- Ventilation ducts construction;
- Rebar fixing and concreting;
- Erection of scaffolding and falseworks; and
- Mass concreting.

Contract 3802 APM and BHS Tunnels and Related Works

- Demolition works;
- Excavation and lateral supports; and
- Tunnel construction.

Construction Support (Services / Licenses):

Contract 3901A Concrete Batching Facility

• Operation of concrete batching plant and material conveyor belt.

Contract 3901B Concrete Batching Facility

• Operation of concrete batching plant and material conveyor belt.

Contract 3913 Asphalt Batching Plant

• Operation of asphalt batching plant.

8.2 Key Environmental Issues for the Coming Reporting Period

The key environmental issues for the Project in the coming reporting period expected to be associated with the construction activities include:

- Generation of dust from construction works and stockpiles;
- Noise from operating equipment and machinery on-site;
- Generation of site surface runoffs and wastewater from activities on-site;
- DEZ monitoring for seawall construction;
- Implementation of MMWP for silt curtain deployment;
- Sorting, recycling, storage and disposal of general refuse and construction waste;
- Reuse of treated marine sediments from piling and excavation works;
- Management of chemicals and avoidance of oil spillage on-site; and
- Acoustic decoupling measures for equipment on marine vessels.

The implementation of required mitigation measures by the contractors will be monitored by the ET.

8.3 Monitoring Schedule for the Coming Reporting Period

A tentative schedule of the planned environmental monitoring work in the next reporting period is provided in **Appendix B**.

8.4 Review of the Key Assumptions Adopted in the EIA Report

With reference to Appendix E of the Manual, it is noted that the key assumptions adopted in approved EIA report for the construction phase are still valid and no major changes are involved. The environmental mitigation measures recommended in the approved EIA Report remain applicable and shall be implemented in undertaking construction works for the Project.

9 Conclusion and Recommendation

The key activities of the Project carried out in the reporting period are located in reclamation areas and existing airport island respectively. Works in the reclamation areas included filling and landbased ground improvement works, together with taxiways, concourse and associated works. Land-based works on existing airport island involved mainly airfield works, Terminal 2 expansion works, modification and tunnel work for Automated People Mover (APM) and Baggage Handling System (BHS), and preparation work for utilities, with activities include road and drainage works, cable ducting, demolition, piling, and excavation works.

All the monitoring works for construction dust, construction noise, water quality, construction waste, landscape & visual, and CWD were conducted during the reporting period in accordance with the Manual.

Monitoring results of construction dust, construction noise, water quality, construction waste and CWD did not trigger the corresponding Action and Limit Levels during the reporting period.

Weekly site inspections of the construction works were carried out by the ET to audit the implementation of proper environmental pollution control and mitigation measures for the Project. Bi-weekly site inspections were also conducted by the IEC. Site inspection findings were recorded in the site inspection checklists and provided to the contractors to follow up.

On the implementation of the SkyPier Plan, due to the COVID-19 pandemic, all SkyPier HSF services to/from Zhuhai and Macau have been suspended from 25 March 2020 until further notice. No HSF movement between HKIA SkyPier and Zhuhai and Macau was recorded during the reporting period. Therefore, no deviation was recorded in the HSF monitoring in the reporting period. The daily movements of all SkyPier HSFs in the reporting period, including those not using the diverted route, were in the range of 3 daily movements, which are within the maximum daily cap of 125 daily movements.

On the implementation of MTRMP-CAV, the MSS automatically recorded the deviation case such as speeding, entering no entry zone and not travelling through the designated gates. ET conducted checking to ensure the MSS records all deviation cases accurately. Trainings have been provided for the concerned skippers to facilitate them in familiarising with the requirements of the MTRMP-CAV. Deviations including speeding in the works area, entered no entry zone, and entry from non-designated gates were reviewed by ET. All the concerned captains were reminded by the contractor's CTCC representative to comply with the requirements of the MTRMP-CAV. The ET reminded contractors that all vessels shall avoid entering the no-entry zone, in particular the Brothers Marine Park and the Sha Chau & Lung Kwu Chau Marine Park. Three-month rolling programmes for construction vessel activities, which ensures the proposed vessels are necessary and minimal through good planning, were also received from contractors.

Mott MacDonald | Expansion of Hong Kong International Airport into a Three-Runway System

Figures

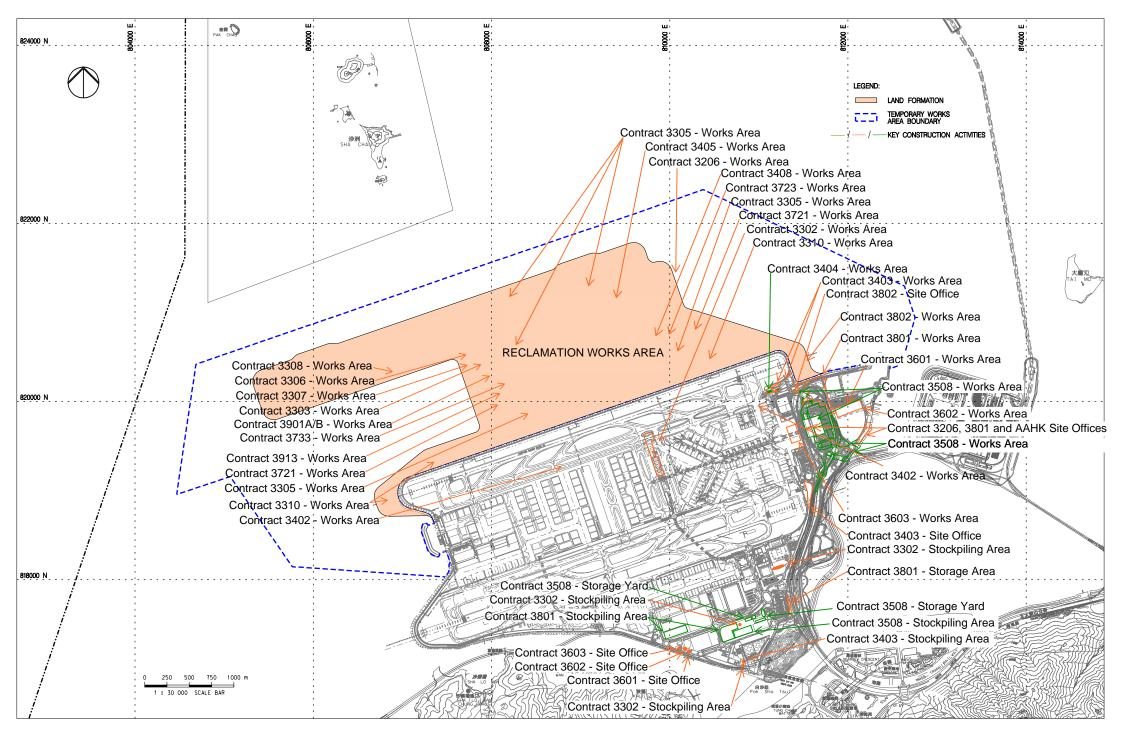
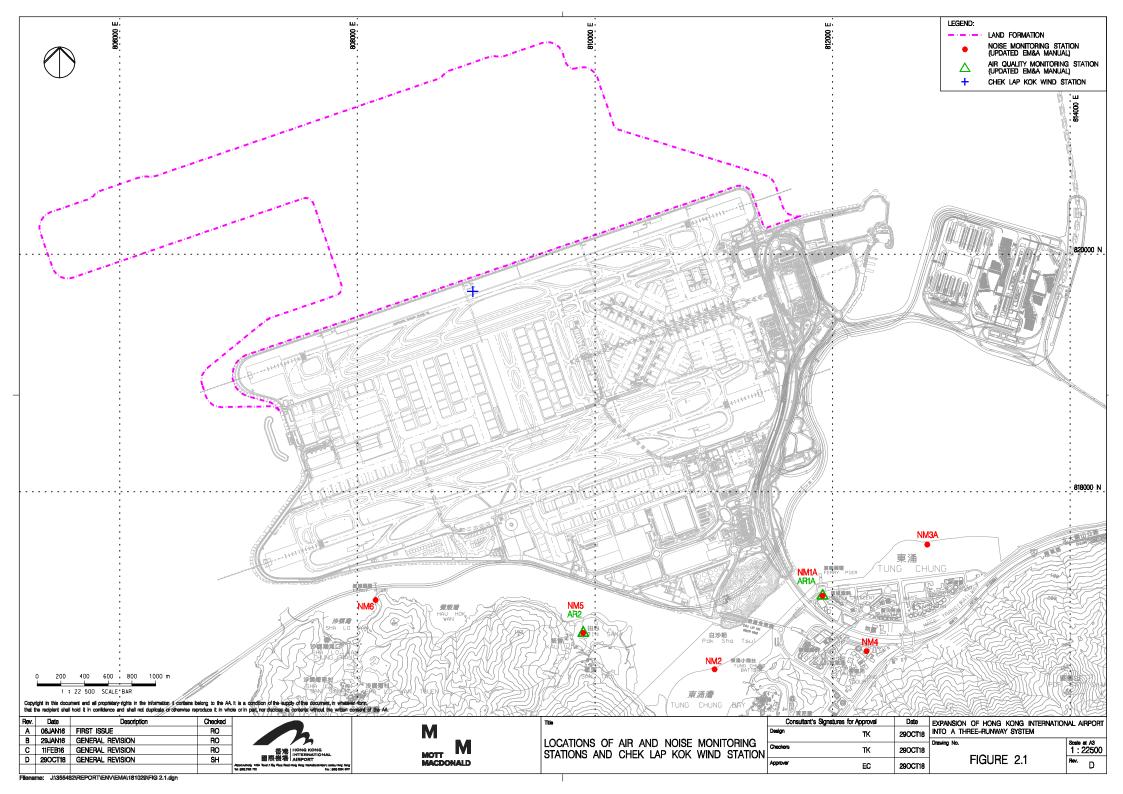
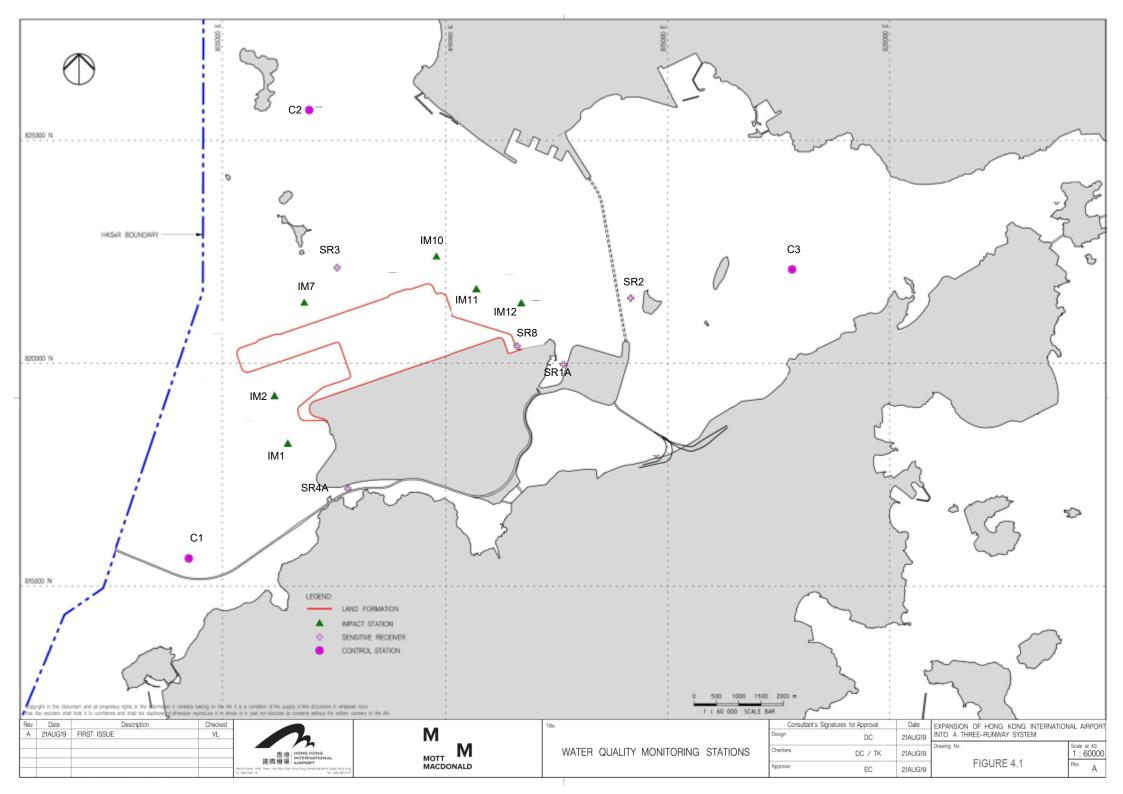
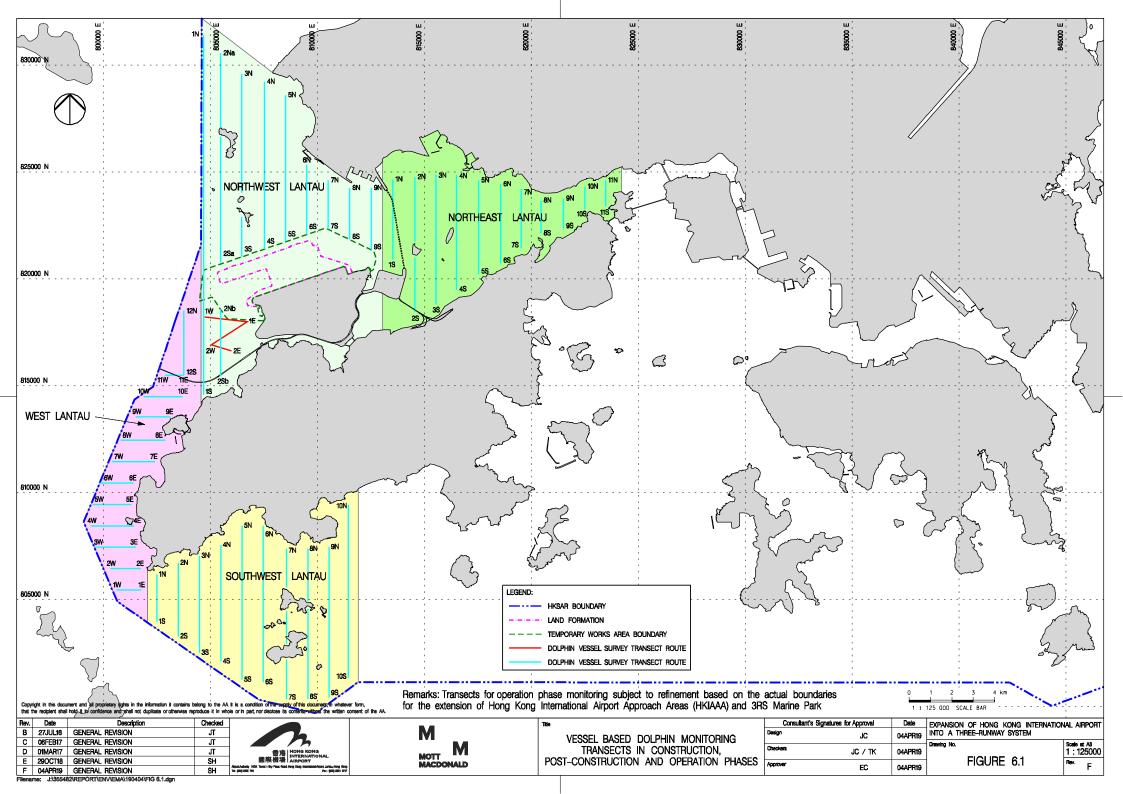
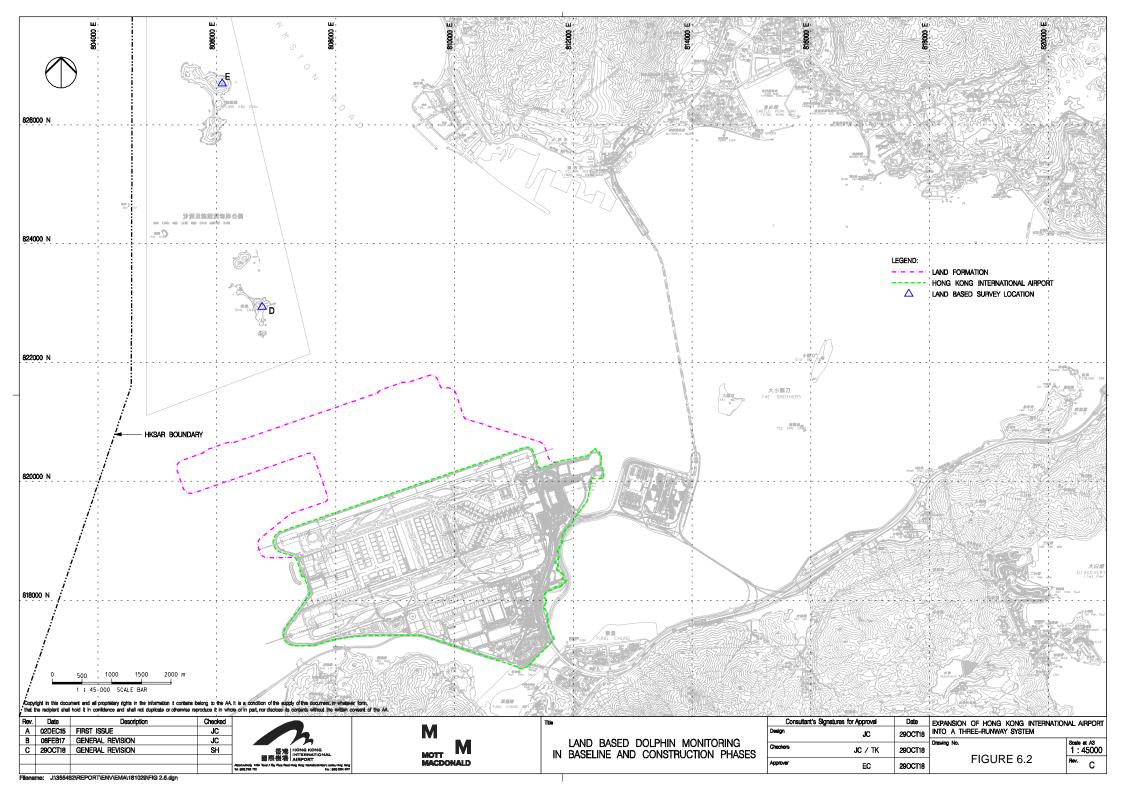


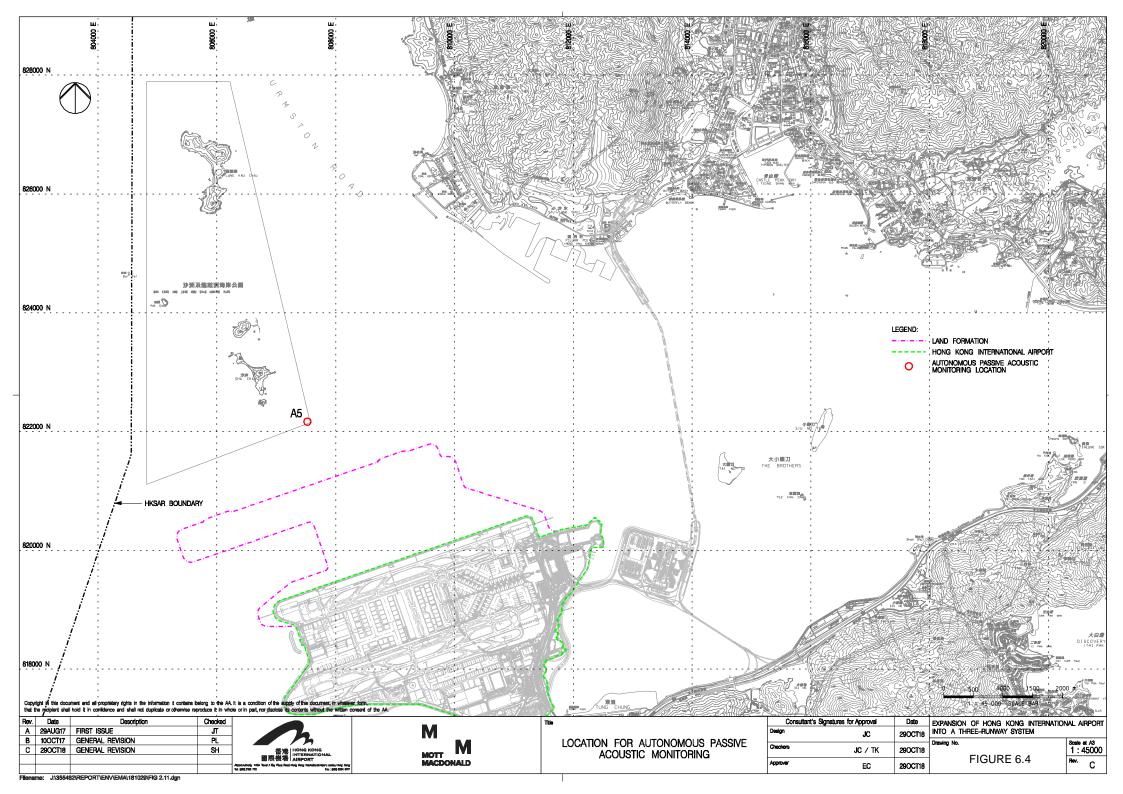
FIGURE 1.1 LOCATIONS OF KEY CONSTRUCTION ACTIVITIES











Appendix A. Environmental Mitigation Implementation Schedule (EMIS) for Construction Phase



Environmental Mitigation Implementation Schedule (EMIS) for Construction Phase

EIA Ref.	EM&A Ref.	EP Condition	Environmental Protection Measures	Location / Duration of measures Timing of completion of measures	Mitigation Measures Implemented?^
			Air Quality Impact – Construction Phase		
5.2.6.2	2.1	-	 Dust Control Measures Water spraying for 12 times a day or once every two hours for 24-hour working at all active works area. 	Within construction site / Duration of the construction phase	I
5.2.6.3	2.1	-	 Covering of at least 80% of the stockpiling area by impervious sheets. Water spraying of all dusty materials immediately prior to any loading transfer operation so as to keep the dusty material wet during material handling. 	Within construction site / Duration of the construction phase	I
5.2.6.4	2.1	-	 Dust control practices as stipulated in the Air Pollution Control (Construction Dust) Regulation should be adopted. These practices include: Good Site Management Good site management is important to help reducing potential air quality impact down to an acceptable level. As a general guide, the Contractor should maintain high standard of housekeeping to prevent emission of fugitive dust. Loading, unloading, handling and storage of raw materials, wastes or by-products should be carried out in a manner so as to minimise the release of visible dust emission. Any piles of materials accumulated on or around the work areas should be cleaned up regularly. Cleaning, repair and maintenance of all plant facilities within the work areas should be handled properly to prevent fugitive dust emission before cleaning. 	Within construction site / Duration of the construction phase	I
			 Disturbed Parts of the Roads Each and every main temporary access should be paved with concrete, bituminous hardcore materials or metal plates and kept clear of dusty materials; or Unpaved parts of the road should be sprayed with water or a dust suppression chemical so as to keep the entire road surface wet. 	Within construction site / Duration of the construction phase	
			 Exposed Earth Exposed earth should be properly treated by compaction, hydroseeding, vegetation planting or seating with latex, vinyl, bitumen within six months after the last construction activity on the site or part of the site where the exposed earth lies. 	Within construction site / Duration of the construction phase	1



EIA Ref.	EM&A Ref.	EP Condition	Environmental Protection Measures	Location / Duration of measures	Mitigation Measures
				Timing of completion of measures	Implemented?^
			Loading, Unloading or Transfer of Dusty Materials	Within construction	I
			 All dusty materials should be sprayed with water immediately prior to any loading or transfer operation so as to keep the dusty material wet. 	site / Duration of the construction phase	
			Debris Handling	Within construction	I
			 Any debris should be covered entirely by impervious sheeting or stored in a debris collection area sheltered on the top and the three sides; and 	site / Duration of the construction phase	
			 Before debris is dumped into a chute, water should be sprayed so that it remains wet when it is dumped. 		
			Transport of Dusty Materials	Within construction	I
			 Vehicle used for transporting dusty materials/spoils should be covered with tarpaulin or similar material. The cover should extend over the edges of the sides and tailboards. 	site / Duration of the construction phase	
			Wheel washing	Within construction	I
			 Vehicle wheel washing facilities should be provided at each construction site exit. Immediately before leaving the construction site, every vehicle should be washed to remove any dusty materials from its body and wheels. 	site / Duration of the construction phase	
			Use of vehicles	Within construction	I
			 The speed of the trucks within the site should be controlled to about 10km/hour in order to reduce adverse dust impacts and secure the safe movement around the site; 	site / Duration of the construction phase	
			 Immediately before leaving the construction site, every vehicle should be washed to remove any dusty materials from its body and wheels; and 		
			 Where a vehicle leaving the construction site is carrying a load of dusty materials, the load should be covered entirely by clean impervious sheeting to ensure that the dusty materials do not leak from the vehicle. 		
			Site hoarding	Within construction	I
			 Where a site boundary adjoins a road, street, service lane or other area accessible to the public, hoarding of not less than 2.4m high from ground level should be provided along the entire length of that portion of the site boundary except for a site entrance or exit. 	site / Duration of the construction phase	
5.2.6.5	2.1	-	Best Practices for Concrete Batching Plant	Within Concrete	I
			The relevant best practices for dust control as stipulated in the Guidance Note on the Best Practicable Means for Cement Works (Concrete Batching Plant) BPM 3/2 as well as in the future Specified Process licence should be adopted. The best practices are recommended to be applied to both the land based and floating concrete batching plants. Best practices include:	Batching Plant / Duration of the construction phase	



EIA Ref.	EM&A Ref.	EP Condition	Environmental Protection Measures	Location / Duration of measures	Mitigation Measures
				Timing of completion of measures	Implemented?^
			 The loading, unloading, handling, transfer or storage of cement, pulverised fuel ash (PFA) and/or other equally dusty materials shall be carried in a totally enclosed system acceptable to EPD. All dust-laden air or waste gas generated by the process operations shall be properly extracted and vented to fabric filtering system to meet the required emission limit; 		
			 Cement, PFA and/or other equally dusty materials shall be stored in storage silo fitted with audible high- level alarms to warn of over-filling. The high-level alarm indicators shall be interlocked with the material filling line such that in the event of the silo approaching an overfilling condition, an audible alarm will operate, and after 1 minute or less the material filling line will be closed; 		
			Vents of all silos shall be fitted with fabric filtering system to meet the required emission limit;		
			 Vents of cement/PFA weighing scale shall be fitted with fabric filtering system to meet the required emission limit; and 		
			 Seating of pressure relief valves of all silos shall be checked, and the valves re-seated if necessary, before each delivery. 		
			Other raw materials	Within Concrete	I
			 The loading, unloading, handling, transfer or storage of other raw materials which may generate airborne dust emissions such as crushed rock, sand, stone aggregate, shall be carried out in such a manner to prevent or minimize dust emissions; 	Batching Plant / Duration of the construction phase	
			 The materials shall be adequately wetted prior to and during the loading, unloading and handling operations. Manual or automatic water spraying system shall be provided at all unloading areas, stockpiles and material discharge points; 		
			 All receiving hoppers for unloading relevant materials shall be enclosed on three sides up to 3 m above the unloading point. In no case shall these hoppers be used as the material storage devices; 		
			 The belt conveyor for handling materials shall be enclosed on top and two sides with a metal board at the bottom to eliminate any dust emission due to wind-whipping effect. Other type of enclosure will also be accepted by EPD if it can be demonstrated that the proposed enclosure can achieve same performance; 		
			 All conveyor transfer points shall be totally enclosed. Openings for the passage of conveyors shall be fitted with adequate flexible seals; 		
			 Scrapers shall be provided at the turning points of all conveyors to remove dust adhered to the belt surface; 		
			 Conveyors discharged to stockpiles of relevant materials shall be arranged to minimize free fall as far as practicable. All free falling transfer points from conveyors to stockpiles shall be enclosed with chute(s) and water sprayed; 		
			 Aggregates with a nominal size less than or equal to 5 mm should be stored in totally enclosed structure such as storage bin and should not be handled in open area. Where there is sufficient buffer area surrounding the concrete batching plant, ground stockpiling may be used; 		



EIA Ref.	EM&A Ref.	EP Condition	Environmental Protection Measures	Location / Duration of measures Timing of completion	Mitigation Measures Implemented?^
				of measures	
			 The stockpile shall be enclosed at least on top and three sides and with flexible curtain to cover the entrance side; 		
			 Aggregates with a nominal size greater than 5 mm should preferably be stored in a totally enclosed structure. If open stockpiling is used, the stockpile shall be enclosed on three sides with the enclosure wall sufficiently higher than the top of the stockpile to prevent wind whipping; and 		
			The opening between the storage bin and weighing scale of the materials shall be fully enclosed.		
			Loading of materials for batching	Within Concrete	I
			 Concrete truck shall be loaded in such a way as to minimise airborne dust emissions. The following control measures shall be implemented: 	Batching Plant / Duration of the	
			(a) Pre-mixing the materials in a totally enclosed concrete mixer before loading the materials into the concrete truck is recommended. All dust-laden air generated by the pre-mixing process as well as the loading process shall be totally vented to fabric filtering system to meet the required emission limit; and	construction phase	
			(b) If truck mixing batching or other types of batching method is used, effective dust control measures acceptable to EPD shall be adopted. The dust control measures must have been demonstrated to EPD that they are capable to collect and vent all dust-laden air generated by the material loading/mixing to dust arrestment plant to meet the required emission limit.		
			The loading bay shall be totally enclosed during the loading process.		
			Vehicles	Within Concrete	I
			 All practicable measures shall be taken to prevent or minimize the dust emission caused by vehicle movement; and 	Batching Plant / Duration of the	
			 All access and route roads within the premises shall be paved and adequately wetted. 	construction phase	
			Housekeeping	Within Concrete	I
			 A high standard of housekeeping shall be maintained. All spillages or deposits of materials on ground, support structures or roofs shall be cleaned up promptly by a cleaning method acceptable to EPD. Any dumping of materials at open area shall be prohibited. 	Batching Plant / Duration of the construction phase	
5.2.6.6	2.1	-	Best Practices for Asphaltic Concrete Plant	Within Concrete	I
			The relevant best practices for dust control as stipulated in the Guidance Note on the Best Practicable Means for Tar and Bitumen Works (Asphaltic Concrete Plant) BPM 15 (94) as well as in the future Specified Process licence should be adopted. These include:	Batching Plant / Duration of the construction phase	
			Design of Chimney		
			 The chimney shall not be less than 3 metres plus the building height or 8 metres above ground level, whichever is the greater; 		
			 The efflux velocity of gases from the main chimney shall not be less than 12 m/s at full load condition; 		



EIA Ref.	EM&A Ref.	EP Condition	Environmental Protection Measures	Location / Duration of measures	Mitigation Measures Implemented?^
				Timing of completion of measures	
			The flue gas exit temperature shall not be less than the acid dew point; and		
			 Release of the chimney shall be directed vertically upwards and not be restricted or deflected. 		
			Cold feed side	Within Concrete	I
			 The aggregates with a nominal size less than or equal to 5 mm shall be stored in totally enclosed structure such as storage bin and shall not be handled in open area; 	Duration of the construction phase	
			 Where there is sufficient buffer area surrounding the plant, ground stockpiling may be used. The stockpile shall be enclosed at least on top and three sides and with flexible curtain to cover the entrance side. If these aggregates are stored above the feeding hopper, they shall be enclosed at least on top and three sides and be wetted on the surface to prevent wind-whipping; 		
			 The aggregates with a nominal size greater than 5 mm should preferably be stored in totally enclosed structure. Aggregates stockpile that is above the feeding hopper shall be enclosed at least on top and three sides. If open stockpiling is used, the stockpiles shall be enclosed on three sides with the enclosure wall sufficiently higher than the top of the stockpile to prevent wind whipping; 		
			 Belt conveyors shall be enclosed on top and two sides and provided with a metal board at the bottom to eliminate any dust emission due to the wind-whipping effect. Other type of enclosure will also be accepted by EPD if it can be demonstrated that the proposed enclosure can be achieve the same performance; 		
			 Scrapers shall be provided at the turning points of all belt conveyors inside the chute of the transfer points to remove dust adhered to the belt surface; 		
			 All conveyor transfer points shall be totally enclosed. Openings for the passages of conveyors shall be fitted with adequate flexible seals; and 		
			 All materials returned from dust collection system shall be transferred in enclosed system and shall be stored inside bins or enclosures. 		
			Hot feed side	Within Concrete	I
			 The inlet and outlet of the rotary dryer shall be enclosed and ducted to a dust extraction and collection system such as a fabric filter. The particulate and gaseous concentration at the exhaust outlet of the dust collector shall not exceed the required limiting values; 	Batching Plant / Duration of the construction phase	
			 The bucket elevator shall be totally enclosed and the air be extracted and ducted to a dust collection system to meet the required particulates limiting value; 		
			 All vibratory screens shall be totally enclosed and dust tight with close-fitted access inspection opening. Gaskets shall be installed to seal off any cracks and edges of any inspection openings; 		
			 Chutes for carrying hot material shall be rigid and preferably fitted with abrasion resistant plate inside. They shall be inspected daily for leakages; 		
			 All hot bins shall be totally enclosed and dust tight with close-fitted access inspection opening. Gaskets shall be installed to seal off any cracks and edges of any inspection openings. The air shall be extracted and ducted to a dust collection system to meet the required particulates limiting value; and 		



EIA Ref.	EM&A Ref.	EP Condition	Environmental Protection Measures	Location / Duration of measures	Mitigation Measures Implemented?^
				Timing of completion of measures	implemented
			 Appropriate control measures shall be adopted in order to meet the required bitumen emission limit as well as the ambient odour level (2 odour units). 		
			Material transportation	Within Concrete	I
			 The loading, unloading, handling, transfer or storage of other raw materials which may generate airborne dust emissions such as crushed rocks, sands, stone aggregates, reject fines, shall be carried out in such a manner as to minimize dust emissions; 	Batching Plant / Duration of the construction phase Within Concrete Batching Plant / Duration of the	
			 Roadways from the entrance of the plant to the product loading points and/or any other working areas where there are regular movements of vehicles shall be paved or hard surfaced; and 		
			 Haul roads inside the Works shall be adequately wetted with water and/or chemical suppressants by water trucks or water sprayers. 		
			Control of emissions from bitumen decanting		I
			 The heating temperature of the particular bitumen type and grade shall not exceed the corresponding temperature limit of the same type listed in Appendix 1 of the Guidance Note; 		
			 Tamper-free high temperature cut-off device shall be provided to shut off the fuel supply or electricity in case the upper limit for bitumen temperature is reached; 	construction phase	
			 Proper chimney for the discharge of bitumen fumes shall be provided at high level; 		
			The emission of bitumen fumes shall not exceed the required emission limit; and		
			 The air-to-fuel ratio shall be properly controlled to allow complete combustion of the fuel. The fuel burners, if any, shall be maintained properly and free from carbon deposits in the burner nozzles. 		
			Liquid fuel	Within Concrete	I
			 The receipt, handling and storage of liquid fuel shall be carried out so as to prevent the release of emissions of organic vapours and/or other noxious and offensive emissions to the air. 	Batching Plant / Duration of the construction phase	
			Housekeeping	Within Concrete	I
			A high standard of housekeeping shall be maintained. Waste material, spillage and scattered piles gathered beneath belt conveyors, inside and around enclosures shall be cleared frequently. The minimum clearing frequency is on a weekly basis.	Batching Plant / Duration of the construction phase	
5.2.6.7	2.1	-	Best Practices for Rock Crushing Plants	Within Concrete	N/A as there wa
			The relevant best practices for dust control as stipulated in the Guidance Note on the Best Practicable Means for Mineral Works (Stone Crushing Plant) BPM 11/1 (95) as well as in the future Specified Process licence should be adopted. These include:		no rock crushing plant at this stag
			Crushers		



EIA Ref.	EM&A Ref.	EP Condition	Environmental Protection Measures	Location / Duration of measures	Mitigation Measures
				Timing of completion of measures	Implemented?^
			 The outlet of all primary crushers, and both inlet and outlet of all secondary and tertiary crushers, if not installed inside a reasonably dust tight housing, shall be enclosed and ducted to a dust extraction and collection system such as a fabric filter; 		
			 The inlet hopper of the primary crushers shall be enclosed on top and 3 sides to contain the emissions during dumping of rocks from trucks. The rock while still on the trucks shall be wetted before dumping; 		
			Water sprayers shall be installed and operated in strategic locations at the feeding inlet of crushers; and		
			 Crusher enclosures shall be rigid and be fitted with self-closing doors and close-fitting entrances and exits. Where conveyors pass through the crusher enclosures, flexible covers shall be installed at entries and exits of the conveyors to the enclosure. 		
			Vibratory screens and grizzlies	Within Concrete	N/A as there was
			 All vibratory screens shall be totally enclosed in a housing. Screenhouses shall be rigid and reasonably dust tight with self-closing doors or close-fitted entrances and exits for access. Where conveyors pass through the screenhouse, flexible covers shall be installed at entries and exits of the conveyors to the housing. Where containment of dust within the screenhouse structure is not successful then a dust extraction and collection system shall be provided; and 	Batching Plant / Duration of the construction phase	no rock crushing plant at this stage
			 All grizzlies shall be enclosed on top and 3 sides and sufficient water sprayers shall be installed at their feeding and outlet areas. 		
			Belt conveyors	Within Concrete	N/A as there was
			 Except for those conveyors which are placed within a totally enclosed structure such as a screenhouse or those erected at the ground level, all conveyors shall be totally enclosed with windshield on top and 2 sides; 	Batching Plant / Duration of the construction phase	no rock crushing plant at this stage
			 Effective belt scraper such as the pre-cleaner blades made by hard wearing materials and provided with pneumatic tensioner, or equivalent device, shall be installed at the head pulley of designated conveyor as required to dislodge fine dust particles that may adhere to the belt surface and to reduce carry-back of fine materials on the return belt. Bottom plates shall also be provided for the conveyor unless it has been demonstrated that the corresponding belt scraper is effective and well maintained to prevent falling material from the return belt; and 		
			Except for those transfer points which are placed within a totally enclosed structure such as a screenhouse, all transfer points to and from conveyors shall be enclosed. Where containment of dust within the enclosure is not successful, then water sprayers shall be provided. Openings for any enclosed structure for the passage of conveyors shall be fitted with flexible seals.		
			Storage piles and bins	Within Concrete	N/A as there was
			• Where practicable, free falling transfer points from conveyors to stockpiles shall be fitted with flexible curtains or be enclosed with chutes designed to minimize the drop height. Water sprays shall also be used where required.	Batching Plant / Duration of the construction phase	no rock crushing plant at this stage



EIA Ref.	EM&A Ref.	EP Condition	Environmental Protection Measures	Location / Duration of measures	Mitigation Measures
				Timing of completion of measures	Implemented?^
			 The surface of all surge piles and stockpiles of blasted rocks or aggregates shall be kept sufficiently wet by water spraying wherever practicable; 		
			 All open stockpiles for aggregates of size in excess of 5 mm shall be kept sufficiently wet by water spraying where practicable; or 		
			 The stockpiles of aggregates 5 mm in size or less shall be enclosed on 3 sides or suitably located to minimize wind-whipping. Save for fluctuations in stock or production, the average stockpile shall stay within the enclosure walls and in no case the height of the stockpile shall exceed twice the height of the enclosure walls; and 		
			• Scattered piles gathered beneath belt conveyors, inside and around enclosures shall be cleared regularly.		
			Rock drilling equipment	Within Concrete	N/A as there was
			 Appropriate dust control equipment such as a dust extraction and collection system shall be used during rock drilling activities. 	Batching Plant / Duration of the construction phase	no rock crushing plant at this stage
			Hazard to Human Life – Construction Phase		
Table 6.40	3.2	-	 Precautionary measures should be established to request barges to move away during typhoons. 	Construction Site / Construction Period	I
Table 6.40	3.2	-	• An appropriate marine traffic management system should be established to minimize risk of ship collision.	Construction Site / Construction Period	I
Table 6.40	3.2	-	 Location of all existing hydrant networks should be clearly identified prior to any construction works. 	Construction Site / Construction Period	I
			Noise Impact – Construction Phase		
7.5.6	4.3	-	Good Site Practice Good site practice and noise management can significantly reduce the impact of construction site activities on nearby NSRs. The following package of measures should be followed during each phase of construction:	Within the Project site / During construction phase / Prior to	I
			 only well-maintained plant to be operated on-site and plant should be serviced regularly during the construction works; 	commencement of operation	
			 machines and plant that may be in intermittent use to be shut down between work periods or should be throttled down to a minimum; 		
			 plant known to emit noise strongly in one direction, should, where possible, be orientated to direct noise away from the NSRs; 		
			mobile plant should be sited as far away from NSRs as possible; and		
			 material stockpiles and other structures to be effectively utilised, where practicable, to screen noise from on-site construction activities. 		

	EM&A Ref.	EP Condition	Environmental Protection Measures	Location / Duration of measures	Mitigation Measures Implemented?^
			Timing of completion of measures	implemented	
7.5.6	4.3	-	Adoption of QPME QPME should be adopted as far as applicable. 	Within the Project site / During construction phase / Prior to commencement of operation	I
7.5.6	4.3	-	 Use of Movable Noise Barriers Movable noise barriers should be placed along the active works area and mobile plants to block the direct line of sight between PME and the NSRs. 	Within the Project site / During construction phase / Prior to commencement of operation	I
7.5.6	4.3	-	 Use of Noise Enclosure/ Acoustic Shed Noise enclosure or acoustic shed should be used to cover stationary PME such as air compressor and generator. 	Within the Project site / During construction phase / Prior to commencement of operation	1
			Water Quality Impact – Construction Phase		
8.8.1.2 and 8.8.1.3	5.1	2.26	 Marine Construction Activities General Measures to be Applied to All Works Areas Barges or hoppers shall not be filled to a level which will cause overflow of materials or pollution of water during loading or transportation; Use of Lean Material Overboard (LMOB) systems shall be prohibited; Excess materials shall be cleaned from the decks and exposed fittings of barges and hopper dredgers before the vessels are moved; Plants should not be operated with leaking pipes and any pipe leakages shall be repaired quickly; Adequate freeboard shall be maintained on barges to reduce the likelihood of decks being washed by wave action; All vessels shall be sized such that adequate clearance is maintained between vessels and the seabed at all states of the tide to ensure that undue turbidity is not generated by turbulence from vessel movement	Within construction site / Duration of the construction phase	1
			 The works shall not cause foam, oil, grease, litter or other objectionable matter to be present in the water within and adjacent to the works site; and For ground improvement activities including DCM, the wash water from cleaning of the drilling shaft should be appropriately treated before discharge. The Contractor should ensure the waterwater meets the WPCO/TM requirements before discharge. No direct discharge of contaminated water is permitted. 		



EIA Ref.	EM&A Ref.	EP Condition	Environmental Protection Measures	Location / Duration of measures	Mitigation Measures Implemented?^
			Timing of completion of measures	implemented ?*	
			Specific Measures to be Applied to All Works Areas	Within construction site / Duration of the	I – For marine
			 The daily maximum production rates shall not exceed those assumed in the water quality assessment in the EIA report; 	construction phase	filling
			 A maximum of 10 % fines content to be adopted for sand blanket and 20 % fines content for marine filling below +2.5 mPD prior to substantial completion of seawall (until end of Year 2017) shall be specified in the works contract document; 		C – Completed in Nov 2020 for sand blanket
			 An advance seawall of at least 200m to be constructed (comprising either rows of contiguous permanent steel cells completed above high tide mark or partially completed seawalls with rock core to high tide mark and filter layer on the inner side) prior to commencement of marine filling activities; 		C – Completed in May 2018
			 Closed grab dredger shall be used to excavate marine sediment; 		I
			 Silt curtains surrounding the closed grab dredger shall be deployed in accordance with the Silt Curtain Deployment Plan; and 		(The arrangement of silt curtain has been modified. The details can be referred to Silt Curtain Deployment Plan)
			The Silt Curtain Deployment Plan shall be implemented.		I
			Specific Measures to be Applied to Land Formation Activities prior to Commencement of Marine Filling	Within construction	N/A
			 Works Double layer 'Type III' silt curtains to be applied around the active eastern works areas prior to commencement of sand blanket laying activities. The silt curtains shall be configured to minimise SS release during ebb tides. A silt curtain efficiency test shall be conducted to validate the performance of the silt curtains; 	site / Duration of the construction phase	(The arrangement of silt curtain has been modified. The details can be referred to Silt Curtain Deployment Plan)
			 Double layer silt curtains to enclose WSRs C7a and silt screens installed at the intake points for both WSR C7a and C8 prior to commencement of construction; and 		I – For C7a
					C – Completed in Dec 2021 for C8
					*(The requirement of silt curtain / screen has been modified. The details can be referred to Silt Curtair Deployment Plan)
			The silt curtains and silt screens should be regularly checked and maintained.		



EIA Ref.	EM&A Ref.	EP Condition	Environmental Protection Measures	Location / Duration of measures	Mitigation Measures Implemented?^
				Timing of completion of measures	mpionionica
			Specific Measures to be Applied to Land Formation Activities during Marine Filling Works	Within construction	I
			 Double layer 'Type II' or 'Type III' silt curtains to be applied around the eastern openings between partially completed seawalls prior to commencement of marine filling activities. The silt curtains shall be configured to minimise SS release during ebb tides; 	site / Duration of the construction phase	*(The arrangement of silt curtain has been modified. The details can be referred to Silt Curtain Deployment Plan)
			 Double layer silt curtains to be applied at the south-western opening prior to commencement of marine 		N/A
			filling activities;		(The arrangement of silt curtain has been modified. The details can be referred to Silt Curtain Deployment Plan)
			 Double layer silt curtain to enclose WSR C7a and silt screens installed at the intake points for both WSR C7a and C8 prior to commencement of marine filling activities; and 		I – For C7a
					C – Completed in Dec 2021 for C8
					(The requirement of silt curtain / screen has been modified. The details can be referred to Silt Curtain Deployment Plan)
			The silt curtains and silt screens should be regularly checked and maintained.		I
			Specific Measures to be Applied to the Field Joint Excavation Works for the Submarine Cable Diversion	Within construction	N/A – the field
			 Only closed grabs designed and maintained to avoid spillage shall be used and should seal tightly when operated. Excavated materials shall be disposed at designated marine disposal area in accordance with the Dumping at Sea Ordinance (DASO) permit conditions; and 	site / Duration of the construction phase	joint excavation works for the submarine cable
			 Silt curtains surrounding the closed grab dredger to be deployed as a precautionary measure. 		diversion will no longer be conducted anymore
8.8.1.4	5.1	-	Modification of the Existing Seawall	At the existing	1
			 Silt curtains shall be deployed around the seawall modification activities to completely enclose the active works areas, and care should be taken to avoid splashing of rockfill / rock armour into the surrounding marine environment. For the connecting sections with the existing outfalls, works for these connection areas should be undertaken during the dry season in order that individual drainage culvert cells may be isolated for interconnection works. 	northern seawall / Duration of the construction phase	



EIA Ref.	EM&A Ref.	EP Condition	Environmental Protection Measures	Location / Duration of measures Timing of completion	Mitigation Measures Implemented?^
				of measures	
8.8.1.5	5.1	-	 Construction of New Stormwater Outfalls and Modifications to Existing Outfalls During operation of the temporary drainage channel, runoff control measures such as bunding or silt fence shall be provided on both sides of the channel to prevent accumulation and release of SS via the temporary channel. Measures should also be taken to minimise the ingress of site drainage into the culvert excavations. 	Within construction site / Duration of the construction phase	1
8.8.1.6 8.8.1.7	5.1	2.27	Piling Activities for Construction of New Runway Approach Lights and HKIAAA Marker Beacons Silt curtains shall be deployed around the piling activities to completely enclose the piling works and care should be taken to avoid spillage of excavated materials into the surrounding marine environment.	Within construction site / Duration of the construction phase	C – For approach lights N/A for marker beacons as HKIAAA Marker Beacons would be replaced by buoys
		of piling works;	 Ground improvement via DCM using a close-spaced layout shall be completed prior to commencement of piling works; Steel casings shall be installed to enclose the excavation area prior to commencement of excavation; The excavated materials shall be removed using a closed grab within the steel casings; No discharge of the cement mixed materials into the marine environment will be allowed; and 		C – Completed in Oct 2021
8.8.1.8	5.1	-	 Construction of Site Runoff and Drainage The site practices outlined in ProPECC Note PN 1/94 should be followed as far as practicable in order to minimise surface runoff and the chance of erosion. The following measures are recommended: Install perimeter cut-off drains to direct off-site water around the site and implement internal drainage, erosion and sedimentation control facilities. Channels, earth bunds or sandbag barriers should be 	Within construction site / Duration of the construction phase	1
			 Provided on site to direct storm water to silt removal facilities. The design of the temporary on-site drainage system should be undertaken by the Contractors prior to the commencement of construction (for works areas located on the existing Airport island) or as soon as the new land is completed (for works areas located on the new landform); Sand/silt removal facilities such as sand/silt traps and sediment basins should be provided to remove sand/silt particles from runoff to meet the requirements of the TM-DSS standards under the WPCO. The design of efficient silt removal facilities should make reference to the guidelines in Appendix A1 of ProPECC Note PN 1/94. Sizes may vary depending upon the flow rate. The detailed design of the 		1



EIA Ref.	EM&A Ref.	EP Condition	Environmental Protection Measures	Location / Duration of measures Timing of completion of measures	Mitigation Measures Implemented?^
			 All drainage facilities and erosion and sediment control structures should be regularly inspected and maintained to ensure proper and efficient operation at all times and particularly during rainstorms. Deposited silt and grit should be regularly removed, at the onset of and after each rainstorm to ensure that these facilities are functioning properly; 		I
			 Measures should be taken to minimize the ingress of site drainage into excavations. If excavation of trenches in wet periods is necessary, they should be dug and backfilled in short sections wherever practicable. Water pumped out from foundation excavations should be discharged into storm drains via silt removal facilities; 		1
			 In the event that contaminated groundwater is identified at excavation areas, this should be treated on- site using a suitable wastewater treatment process. The effluent should be treated according to the requirements of the TM-DSS standards under the WPCO prior to discharge to foul sewers or collected for proper disposal off-site. No direct discharge of contaminated groundwater is permitted; and 	_	1
			 All vehicles and plant should be cleaned before leaving a construction site to ensure no earth, mud, debris and the like is deposited by them on roads. An adequately designed and sited wheel washing facility should be provided at construction site exits. Wash-water should have sand and silt settled out and removed regularly to ensure the continued efficiency of the process. The section of access road leading to, and exiting from, the wheel-wash bay to the public road should be paved with sufficient backfall toward the wheel-wash bay to prevent vehicle tracking of soil and silty water to public roads and drains. All washwater should be treated according to the requirements of the TM-DSS standards under the WPCO prior to discharge. 		1
			 Open stockpiles of construction materials or construction wastes on-site should be covered with tarpaulin or similar fabric during rainstorms. Measures should be taken to prevent the construction materials, soil, silt or debris from washing away into the drainage system; 		I
			 Manholes (including newly constructed ones) should be adequately covered and temporarily sealed so as to prevent silt, construction materials or debris being washed into the drainage system and to prevent stormwater runoff being directed into foul sewers; and 		I
			 Precautionary measures should be taken at any time of the year when rainstorms are likely. Actions to be taken when a rainstorm is imminent or forecasted are summarized in Appendix A2 of ProPECC Note PN 1/94. This includes actions to be taken during and/or after rainstorms. Particular attention should be paid to the control of silty surface runoff during storm events. 		1
8.8.1.9	5.1	-	 Sewage Effluent from Construction Workforce Temporary sanitary facilities, such as portable chemical toilets, should be employed on-site where necessary to handle sewage from the workforce. A licensed contractor should be employed to provide appropriate and adequate portable toilets and be responsible for appropriate disposal and maintenance. 	Within construction site / During construction phase	1



EIA Ref.	EM&A Ref.	EP Condition	Environmental Protection Measures	Location / Duration of measures	Mitigation Measures
			Timing of completion of measures	Implemented?^	
8.8.1.10	5.1		General Construction Activities	Within construction	I
8.8.1.11			 Construction solid waste, debris and refuse generated on-site should be collected, handled and disposed of properly to avoid entering any nearby storm water drain. Stockpiles of cement and other construction materials should be kept covered when not being used; and 	site / During construction phase	
			 Oils and fuels should only be stored in designated areas which have pollution prevention facilities. To prevent spillage of fuels and solvents to any nearby storm water drain, all fuel tanks and storage areas should be provided with locks and be sited on sealed areas, within bunds of a capacity equal to 110% of the storage capacity of the largest tank. The bund should be drained of rainwater after a rain event. 		
8.8.1.12	5.1	2.28	Drilling Activities for the Submarine Aviation Fuel Pipelines	Within construction	C – Completed in
8.8.1.13			To prevent potential water quality impacts at Sha Chau, the following measures shall be applied:	site / During	Jan 2019
			A 'zero-discharge' policy shall be applied for all activities to be conducted at Sha Chau;	construction phase	
			No bulk storage of chemicals shall be permitted; and		
			 A containment pit shall be constructed around the drill holes. This containment pit shall be lined with impermeable lining and bunded on the outside to prevent inflow from off-site areas. 		
			At the airport island side of the drilling works, the following measures shall be applied for treatment of wastewater:	Within construction site / During	C – Completed in Jan 2019
			 During pipe cleaning, appropriate desilting or sedimentation device should be provided on site for treatment before discharge. The Contractor should ensure discharge water from the sedimentation tank meet the WPCO/TM requirements before discharge; and 	construction phase	
			 Drilling fluid used in drilling activities should be reconditioned and reused as far as possible. Temporary enclosed storage locations should be provided on-site for any unused chemicals that needs to be transported away after all the related construction activities are completed. The requirements in ProPECC Note PN 1/94 should be adhered to in the handling and disposal of bentonite slurries. 		
			Waste Management Implication – Construction Phase		
10.5.1.1	7.1	-	Opportunities to minimise waste generation and maximise the reuse of waste materials generated by the project have been incorporated where possible into the planning, design and construction stages, and the following measures have been recommended:		
		be	 The relevant construction methods (particularly for the tunnel works) and construction programme have been carefully planned and developed to minimise the extent of excavation and to maximise the on-site reuse of inert C&D materials generated by the project as far as practicable. Temporary stockpiling areas will also be provided to facilitate on-site reuse of inert C&D materials; 	Project Site Area / During design and construction phase	I
			 Priority should be given to collect and reuse suitable inert C&D materials generated from other concurrent projects and the Government's PFRF as fill materials for the proposed land formation works; 	-	1

EIA Ref.	EM&A Ref.	EP Condition	Environmental Protection Measures	Location / Duration of measures Timing of completion	Mitigation Measures Implemented?^
				of measures	
			 Only non-dredged ground improvement methods should be adopted in order to completely avoid the need for dredging and disposal of marine sediment for the proposed land formation work; 		I
			 Excavation work for constructing the APM tunnels, BHS tunnels and airside tunnels will not be down to the CMPs beneath the fill materials in order to avoid excavating any sediments; and 	-	I
			 For the marine sediments expected to be excavated from the piling works of TRC, APM & BHS tunnels, airside tunnels and other facilities on the proposed land formation area, piling work of marine sections of the approach lights and HKIAAA beacons, basement works for some of T2 expansion area and excavation works for the proposed APM depot should be treated and reused on-site as backfilling materials, although required treatment level / detail and the specific re-use mode are under development. 	-	I
10.5.1.1	7.1	-	The following good site practices should be performed during the construction activities include:	Project Site Area /	I
			 Nomination of an approved person, such as a site manager, to be responsible for good site practices, arrangements for collection and effective disposal to an appropriate facility, of all wastes generated at the site; 	Construction Phase	
			 Training of site personnel in proper waste management and chemical waste handling procedures; 		
			 Provision of sufficient waste disposal points and regular collection for disposal; 		
			 Appropriate measures to minimise windblown litter and dust during transportation of waste by either covering trucks by tarpaulin/ similar material or by transporting wastes in enclosed containers. The cover should be extended over the edges of the sides and tailboards; 		
			 Stockpiles of C&D materials should be kept wet or covered by impervious sheets to avoid wind-blown dust; 		
		-	 All dusty materials including C&D materials should be sprayed with water immediately prior to any loading transfer operation so as to keep the dusty material wet during material handling at the barging points/ stockpile areas; 		
			 C&D materials to be delivered to and from the project site by barges or by trucks should be kept wet or covered to avoid wind-blown dust; 		
			 The speed of the trucks including dump trucks carrying C&D or waste materials within the site should be controlled to about 10 km/hour in order to reduce the adverse dust impact and secure the safe movement around the site; and 		
			 To avoid or minimise dust emission during transport of C&D or waste materials within the site, each and every main temporary access should be paved with concrete, bituminous hardcore materials or metal plates and kept clear of dusty materials. Unpaved parts of the road should be sprayed with water or a dust suppression chemical so as to keep the entire road surface wet. 		
10.5.1.3	7.1	-	The following practices should be performed to achieve waste reduction include:	Project Site Area /	I
			 Use of steel or aluminium formworks and falseworks for temporary works as far as practicable; 	Construction Phase	

EIA Ref.	EM&A Ref.	EP Condition	Environmental Protection Measures	Location / Duration of measures Timing of completion of measures	Mitigation Measures Implemented?^
			 Adoption of repetitive design to allow reuse of formworks as far as practicable; 		
			 Segregation and storage of different types of waste in different containers, skips or stockpiles to enhance reuse or recycling of materials and their proper disposal; 		
			 Encourage collection of aluminium cans, PET bottles and paper by providing separate labelled bins to enable these wastes to be segregated from other general refuse generated by the work force; 		
			 Any unused chemicals or those with remaining functional capacity should be collected for reused as far as practicable; 		
			 Proper storage and site practices to minimise the potential for damage or contamination of construction materials; and 		
			 Plan and stock construction materials carefully to minimise amount of waste generated and avoid unnecessary generation of waste. 		
10.5.1.5	7.1		Inert and non-inert C&D materials should be handled and stored separately to avoid mixing the two types of materials.	Project Site Area / Construction Phase	Ι
10.5.1.5	7.1	-	Any recyclable materials should be segregated from the non-inert C&D materials for collection by reputable licensed recyclers whereas the non-recyclable waste materials should be disposed of at the designated landfill site by a reputable licensed waste collector.	Project Site Area / Construction Phase	I
10.5.1.6	7.1	-	A trip-ticket system promulgated shall be developed in order to monitor the off-site delivery of surplus inert C&D materials that could not be reused on-site for the proposed land formation work at the PFRF and to control fly tipping.	Project Site Area / Construction Phase	I
10.5.1.6	7.1	2.32	The Contractor should prepare and implement a Waste Management Plan detailing various waste arising and waste management practices.	Construction Phase	I
10.5.1.16	7.1	-	The following mitigation measures are recommended during excavation and treatment of the sediments: • On-site remediation should be carried out in an enclosed area in order to minimise odour/dust emissions;	Project Site Area / Construction Phase	I
			 The loading, unloading, handling, transfer or storage of treated and untreated sediment should be carried out in such a manner to prevent or minimise dust emissions; 	-	I
			 All practical measures, including but not limited to speed control for vehicles, should be taken to minimise dust emission; 	_	1
			 Good housekeeping should be maintained at all times at the sediment treatment facility and storage area; 	_	1
			 Treated and untreated sediment should be clearly separated and stored separately; and 	_	1
			 Surface runoff from the enclosed area should be properly collected and stored separately, and then properly treated to levels in compliance with the relevant effluent standards as required by the Water Pollution Control Ordinance before final discharge. 		I



EIA Ref.	EM&A Ref.	EP Condition	Environmental Protection Measures	Location / Duration of measures Timing of completion of measures	Mitigation Measures Implemented?^
10.5.1.18	7.1	-	The marine sediments to be removed from the cable field joint area would be disposed of at the designated disposal sites to be allocated by the MFC. The following mitigation measures should be strictly followed to minimise potential impacts on water quality during transportation of the sediments requiring Type 1 disposal:	Project Site Area / Construction Phase	N/A – the field joint excavation works for the
			 Bottom opening of barges shall be fitted with tight fitting seals to prevent leakage of material; 		submarine cable
			 Monitoring of the barge loading shall be conducted to ensure that loss of material does not take place during transportation. Transport barges or vessels shall be equipped with automatic self-monitoring devices as specified by EPD; and 		diversion will no longer be conducted anymore
			 Barges or hopper barges shall not be filled to a level that would cause the overflow of materials or sediment laden water during loading or transportation. 		anymore
10.5.1.19	7.1	-	Contractor should register with the EPD as a chemical waste producer and to follow the relevant guidelines. The following measures should be implemented:	Project Site Area / Construction Phase	I
			 Good quality containers compatible with the chemical wastes should be used; 		
			 Incompatible chemicals should be stored separately; 		
			 Appropriate labels must be securely attached on each chemical waste container indicating the corresponding chemical characteristics of the chemical waste, such as explosive, flammable, oxidizing, irritant, toxic, harmful, corrosive, etc.; and 		
			 The contractor will use a licensed collector to transport and dispose of the chemical wastes at the approved Chemical Waste Treatment Centre or other licensed recycling facilities, in accordance with the Waste Disposal (Chemical Waste) (General) Regulation. 		
10.5.1.20	7.1	-	General refuse should be stored in enclosed bins or compaction units separated from inert C&D material. A reputable waste collector should be employed by the contractor to remove general refuse from the site for disposal at designated landfill sites. An enclosed and covered area should be provided to reduce the occurrence of 'windblown' light material.	Project Site Area / Construction Phase	I
10.5.1.21	7.1	-	The construction contractors will be required to regularly check and clean any refuse trapped or accumulated along the newly constructed seawall. Such refuse will then be stored and disposed of together with the general refuse.	Project Site Area / Construction Phase	I
			Land Contamination – Construction Phase		
11.10.1.2 to 11.10.1.3	8.1	2.32	 For areas inaccessible during site reconnaissance survey Further site reconnaissance would be conducted once the areas are accessible in order to identify any land contamination concern for the areas. 	Project Site Area inaccessible during site reconnaissance / Prior to Construction Phase	I



EIA Ref.	EM&A Ref.	EP Condition	Environmental Protection Measures	Location / Duration of measures Timing of completion of measures	Mitigation Measures Implemented?^
			 Subject to further site reconnaissance findings, a supplementary Contamination Assessment Plan (CAP) for additional site investigation (SI) (if necessary) may be prepared and submitted to EPD for endorsement prior to the commencement of SI at these areas. 		C – Completed in Jan 2018
			 After completion of SI, the Contamination Assessment Report (CAR) will be prepared and submitted to EPD for approval prior to start of the proposed construction works at the golf course, the underground and above-ground fuel storage tank areas, emergency power generation units, airside petrol filling station and fuel tank room. 	-	I *(CAR for golf course and Terminal 2 emergency power supply system nos.1, 2, 3, 4 and 5 were submitted to EPD)
			 Should remediation be required, Remediation Action Plan (RAP) and Remediation Report (RR) will be prepared for EPD's approval prior to commencement of the proposed remediation and any construction works respectively. 		N/A as no remediation was required.
11.8.1.2	8.1	-	If contaminated soil is identified, the following mitigation measures are for the excavation and transportation of contaminated materials (if any):	Project Site Area / Construction Phase	N/A as no contaminated soil
			 To minimize the incidents of construction workers coming in contact with any contaminated materials, bulk earth-moving excavation equipment should be employed; 		was found.
			 Contact with contaminated materials can be minimised by wearing appropriate clothing and personal protective equipment such as gloves and masks (especially when working directly with contaminated material), provision of washing facilities and prohibition of smoking and eating on site; 		
			Stockpiling of contaminated excavated materials on site should be avoided as far as possible;		
			 The use of any contaminated soil for landscaping purpose should be avoided unless pre-treatment was carried out; 		
			 Vehicles containing any excavated materials should be suitably covered to reduce dust emissions and/or release of contaminated wastewater; 		
			 Truck bodies and tailgates should be sealed to prevent any discharge; 		
			 Only licensed waste haulers should be used to collect and transport contaminated material to treatment/disposal site and should be equipped with tracking system to avoid fly tipping; 		
			 Speed control for trucks carrying contaminated materials should be exercised. 8km/h is the recommended speed limit; 		
			 Strictly observe all relevant regulations in relation to waste handling, such as Waste Disposal Ordinance (Cap 354), Waste Disposal (Chemical Waste) (General) Regulation (Cap 354) and obtain all necessary permits where required; and 		
			Maintain records of waste generation and disposal quantities and disposal arrangements.		



EIA Ref.	EM&A Ref.	EP Condition	Environmental Protection Measures	Location / Duration of measures	Mitigation Measures
				Timing of completion of measures	Implemented?^
			Terrestrial Ecological – Construction Phase		
12.10.1.1	9.2	2.14	 Pre-construction Egretry Survey Conduct ecological survey for Sha Chau egretry to update the latest boundary of the egretry. 	Breeding season (April - July) prior to commencement of HDD drilling works at HKIA	C – Completed in Jan 2019
12.7.2.3 and 12.7.2.6	9.1	2.30	 Avoidance and Minimisation of Direct Impact to Egretry The daylighting location will avoid direct encroachment to the Sheung Sha Chau egretry. The daylighting location and mooring of flat top barge, if required, will be kept away from the egretry; 	During construction phase at Sheung Sha Chau Island	C – Completed in Jan 2019
			 In any event, controls such as demarcation of construction site boundary and confining the lighting within the site will be practised to minimise disturbance to off-site habitat at Sheung Sha Chau Island; and The containment pit at the daylighting location shall be covered or camouflaged. 		
12.7.2.5	9.1	2.30	 Preservation of Nesting Vegetation The proposed daylighting location and the arrangement of connecting pipeline will avoid the need of tree cutting, therefore the trees that are used by ardeids for nesting will be preserved. 	During construction phase at Sheung Sha Chau Island	C – Completed in Jan 2019
12.7.2.4 and 12.7.2.6	9.1	2.30	 Timing the Pipe Connection Works outside Ardeid's Breeding Season All HDD and related construction works on Sheung Sha Chau Island will be scheduled outside the ardeids' breeding season (between April and July). No night-time construction work will be allowed on Sheung Sha Chau Island during all seasons. 	During construction phase at Sheung Sha Chau Island	C – Completed in Jan 2019
12.10.1.1	9.3	-	 Ecological Monitoring During the HDD construction works period from August to March, ecological monitoring will be undertaken monthly at the HDD daylighting location on Sheung Sha Chau Island to identify and evaluate any impacts with appropriate actions taken as required to address and minimise any adverse impact found. 	at Sheung Sha Chau Island	C – Completed in Jan 2019
			Marine Ecological Impact – Pre-construction Phase		
13.11.4.1	10.2.2	-	 Pre-construction phase Coral Dive Survey. 	HKIAAA artificial seawall	C – Completed in Jan 2016
			Marine Ecological Impact – Construction Phase		
13.11.1.3 to 13.11.1.6	-	-	 Minimisation of Land Formation Area Minimise the overall size of the land formation needed for the additional facilities to minimise the overall loss of habitat for marine resources, especially the CWD population. 	Land formation footprint / during detailed design phase to completion of construction	1



EIA Ref.	EM&A Ref.	EP Condition	Environmental Protection Measures	Location / Duration of measures	Mitigation Measures
				Timing of completion of measures	Implemented?^
13.11.1.7 - to 13.11.1.10	-	2.31	 Use of Construction Methods with Minimal Risk/Disturbance Use of non-dredge method for the main land formation and ancillary works including the diversion of the aviation fuel pipeline to the AFRF; 	During construction phase at marine works area	C – Completed in Jan 2019 for diversion of aviation fuel pipeline
			 Use of Deep Cement Mixing (DCM) method instead of conventional seabed dredging for the land formation works to reduce the risk of negative impacts through the elevation of suspended solids and contaminants on CWDs, fisheries and the marine environment; 	-	1
			 Use of bored piling in short duration to form the new approach lights and marker beacons for the new runway; 	-	C – Completed in Oct 2021 for new approach lights
			 Avoid bored piling during CWD peak calving season (Mar to Jun); 		N/A for marker beacons as HKIAAA Marker Beacons would be replaced by buoys
			 Prohibition of underwater percussive piling; and 	-	
			 Use of horizontal directional drilling (HDD) method and water jetting methods for placement of submarine cables and pipelines to minimise the disturbance to the CWDs and other marine ecological resources. 		C – Completed in Jan 2019 for HDD works
13.11.2.1	-	-	Mitigation for Indirect Disturbance due to Deterioration of Water Quality	All works area during	
to 13.11.2.7			 Water quality mitigation measures during construction phases include consideration of alternative construction methods, deployment of silt curtain and good site practices; 	the construction phase	I
			 Alternative construction methods including use of non-dredge methods for ground improvement (e.g. Deep Cement Mixing (DCM), prefabricated vertical drains (PVD), sand compaction piles, steel cells, stone columns and vertical sand drains); 		1
			 Use of bored piling in short duration to form the new approach lights and marker beacons for the new runway; and 		C – Completed in Oct 2021 for new approach lights
			 Use of horizontal directional drilling (HDD) method and water jetting methods for placement of undersea cables and pipelines to minimise the disturbance to the CWDs and other marine ecological resources. 	-	C – Completed in Jan 2019 for HDD works
13.11.1.12	-	-	Strict Enforcement of No-Dumping Policy	All works area during the construction phase	



EIA Ref. EM&A EP Ref. Conditio		EP Condition	Environmental Protection Measures	Location / Duration of measures Timing of completion of measures	Mitigation Measures Implemented?^
			 A policy prohibiting dumping of wastes, chemicals, oil, trash, plastic, or any other substance that would potentially be harmful to dolphins and/or their habitat in the work area; 		
			 Mandatory educational programme of the no-dumpling policy be made available to all construction site personnel for all project-related works; 		
			 Fines for infractions should be implemented; and 		
			 Unscheduled, on-site audits shall be implemented. 		
13.11.1.13	-	-	 Good Construction Site Practices Regular inspection of the integrity and effectiveness of all silt curtains and monitoring of effluents to ensure that any discharge meets effluent discharge guidelines; Keep the number of working or stationary vessels present on-site to the minimum anytime; and Unscheduled, on-site audits for all good site practice restrictions should be conducted, and fines or penalties sufficient to be an effective deterrent need to be levied against violators. 	All works area during the construction phase	I
13.11.1.3 to 13.11.1.6	-	-	 Minimisation of Land Formation Area Minimise the overall size of the land formation needed for the additional facilities to minimise the overall loss of habitat for marine resources, especially the CWD population. 	Land formation footprint / during detailed design phase to completion of construction	I
13.11.5.4 to 13.11.5.13	10.3.1	-	 SkyPier High Speed Ferries' Speed Restrictions and Route Diversions SkyPier HSFs operating to / from Zhuhai and Macau would divert north of SCLKC Marine Park with a 15 knot speed limit to apply for the part-journeys that cross high CWD abundance grid squares as indicatively shown in Drawing No. MCL/P132/EIA/13-023 of the EIA Report. Both the alignment of the northerly route and the portion of routings to be subject to the speed limit of 15 knots shall be finalised prior to commencement of construction based on the future review of up-to-date CWD abundance and EM&A data and taking reference to changes in total SkyPier HSF numbers; and A maximum of 10 knots will be enforced through the designated SCLKC Marine Park area at all times. 	Area between the footprint and SCLKC Marine Park during construction phase	I
			Other mitigation measures	Area between the	
			 The ET will audit various parameters including actual daily numbers of HSFs, compliance with the 15-knot speed limit in the speed control zone and diversion compliance for SkyPier HSFs operating to / from Zhuhai and Macau; and The effectiveness of the CWD mitigation measures after implementation of initial six month SkyPier HSF 	footprint and SCLKC Marine Park during construction phase	I C – Completed in
			diversion and speed restriction will be reviewed.		Sep 2016
13.11.5.14	10.3.1	2.31	Dolphin Exclusion Zone	Marine waters around	
to 13.11.5.18			 Establishment of a 24 hr Dolphin Exclusion Zone (DEZ) with a 250 m radius around the land formation works areas; 	land formation works area during construction phase	I



EIA Ref.	EM&A Ref.	EP Condition	Environmental Protection Measures	Location / Duration of measures	Mitigation Measures
				Timing of completion of measures	Implemented?^
			 A DEZ would also be implemented during ground improvement works (e.g. DCM), water jetting works for submarine cables diversion, open trench dredging at the field joint locations and seawall construction; and 		Ι
			 A DEZ would also be implemented during bored piling work but as a precautionary measure only. 		C – Completed in Oct 2021 for the bored piling work of New approach lights
13.11.5.19	10.4	2.31	Acoustic Decoupling of Construction Equipment	Around coastal works	I
			 Air compressors and other noisy equipment that must be mounted on steel barges should be acoustically- decoupled to the greatest extent feasible, for instance by using rubber or air-filled tyres; and 	area during construction phase	
			 Specific acoustic decoupling measures shall be specified during the detailed design of the project for use during the land formation works. 		
13.11.5.20	10.6.1	2.29	Spill Response Plan	Construction phase	I
			 An oil and hazardous chemical spill response plan is proposed to be established during the construction phase as a precautionary measure so that appropriate actions to prevent or reduce risks to CWDs can be undertaken in the event of an accidental spillage. 		
13.11.5.21	10.6.1	-	Construction Vessel Speed Limits and Skipper Training	All areas north and	I
to 13.11.5.23			 A speed limit of 10 knots should be strictly observed for construction vessels at areas with the highest CWD densities (as currently indicated by the 1x1km grid squares in Figure 6 of Appendix 13.2 of EIA report). 	west of Lantau Island during construction phase	
			 Vessels traversing through the work areas should be required to use predefined and regular routes (which would presumably become known to resident dolphins) to reduce disturbance to cetaceans due to vessel movements. Specific marine routes shall be specified by the Contractor prior to construction commencing. 		
			Fisheries Impact – Construction Phase		
14.9.1.2 to	-		Minimisation of Land Formation Area	Land formation	I
14.9.1.5			 Minimise the overall size of the land formation needed for the additional facilities to minimise the overall loss of habitat for fisheries resources. 	footprint / during detailed design phase to completion of construction	
14.9.1.6	-	-	Use of Construction Methods with Minimal Risk/Disturbance	During construction	C – Completed in
			 Use of non-dredge method for the main land formation and ancillary works including the diversion of the aviation fuel pipeline to the AFRF; 	phase at marine works area	Jan 2019 for diversion of aviation fuel pipeline



EIA Ref.	EM&A Ref.	EP Condition	Environmental Protection Measures	Location / Duration of measures	Mitigation Measures Implemented?^
				Timing of completion of measures	implemented ?**
			 Use of Deep Cement Mixing (DCM) method instead of conventional seabed dredging for the land formation works to reduce the risk of negative impacts through the elevation of suspended solids and contaminants on fisheries and the marine environment; 	_	I
			 Use of bored piling in short duration to form the new approach lights and marker beacons for the new runway; and 		C – Completed in Oct 2021 for new approach lights
					N/A for marker beacons as HKIAAA Marker Beacons would be replaced by buoys
			 Use of horizontal directional drilling (HDD) method and water jetting methods for placement of undersea cables and pipelines to minimise the disturbance to fisheries resources. 		C – Completed in Jan 2019 for HDD works
14.9.1.11	-		Strict Enforcement of No-Dumping Policy	All works area during	I
			 A policy prohibiting dumping of wastes, chemicals, oil, trash, plastic, or any other substance that would potentially be harmful to dolphins and/or their habitat in the work area; 	the construction phase	
			 Mandatory educational programme of the no-dumpling policy be made available to all construction site personnel for all project-related works; 		
			 Fines for infractions should be implemented; and 		
			 Unscheduled, on-site audits shall be implemented. 		
14.9.1.12	-		Good Construction Site Practices	All works area during	I
			 Regular inspection of the integrity and effectiveness of all silt curtains and monitoring of effluents to ensure that any discharge meets effluent discharge guidelines; 	the construction phase	
			Keep the number of working or stationary vessels present on-site to the minimum anytime; and		
			 Unscheduled, on-site audits for all good site practice restrictions should be conducted, and fines or penalties sufficient to be an effective deterrent need to be levied against violators. 		
14.9.1.13	-		Mitigation for Indirect Disturbance due to Deterioration of Water Quality	All works area during	I
to 14.9.1.18			 Water quality mitigation measures during construction phases include consideration of alternative construction methods, deployment of silt curtain and good site practices; 	the construction phase	
			 Alternative construction methods including use of non-dredge methods for ground improvement (e.g. Deep Cement Mixing (DCM), prefabricated vertical drains (PVD), sand compaction piles, steel cells, stone columns and vertical sand drains); 		I



EIA Ref.	EM&A Ref.	EP Condition	Environmental Protection Measures	Location / Duration of measures Timing of completion of measures	Mitigation Measures Implemented?^
			 Use of bored piling in short duration to form the new approach lights and marker beacons for the new runway; and 		C – Completed in Oct 2021 for new approach lights
					N/A for marker beacons as HKIAAA Marker Beacons would be replaced by buoys
			 Use of horizontal directional drilling (HDD) method and water jetting methods for placement of undersea cables and pipelines to minimise the disturbance to fisheries resources. 		C – Completed on Jan 2019 for HDD work
			Landscape and Visual Impact – Construction Phase		
Table 15.6	12.3	-	CM1 - The construction area and contractor's temporary works areas should be minimised to avoid impacts on adjacent landscape.	All works areas for duration of works; Upon handover and	I
				completion of works.	
Table 15.6	12.3	-	CM2 - Reduction of construction period to practical minimum.	All works areas for duration of works;	I
				Upon handover and completion of works.	
Table 15.6	12.3	-	CM3 - Phasing of the construction stage to reduce visual impacts during the construction phase.	All works areas for duration of works;	I
				Upon handover and completion of works.	
Table 15.6	12.3	-	CM4 - Construction traffic (land and sea) including construction plants, construction vessels and barges should be kept to a practical minimum.	All works areas for duration of works;	I
				Upon handover and completion of works.	
Table 15.6	12.3	-	CM5 - Erection of decorative mesh screens or construction hoardings around works areas in visually unobtrusive colours.	All works areas for duration of works;	
				Upon handover and completion of works. – may be disassembled in phases.	



EIA Ref.	EM&A Ref.	EP Condition	Environmental Protection Measures	Location / Duration of measures	Mitigation Measures Implemented?^
			Timing of completion of measures	implemented ?**	
Table 15.6	12.3	-	CM6 - Avoidance of excessive height and bulk of site buildings and structures.	New passenger concourse, terminal 2 expansion and other proposed airport related buildings and structures under the project;	I
				Upon handover and completion of works.	
Table 15.6	12.3	-	CM7 - Control of night-time lighting by hooding all lights and through minimisation of night working periods.	All works areas for duration of works;	I
		Upon handover and completion of works. – may be disassembled in phases.			
Table 15.6	12.3	-	CM8 - All existing trees shall be carefully protected during construction. Detailed Tree Protection Specification shall be provided in the Contract Specification. Under this specification, the Contractor shall be provided in the data index protected by the data in the contract of	All existing trees to be retained;	I
			be required to submit, for approval, a detailed working method statement for the protection of trees prior to undertaking any works adjacent to all retained trees, including trees in contractor's works areas.	Upon handover and completion of works.	
Table 15.6	12.3	-	CM9 - Trees unavoidably affected by the works shall be transplanted where practical. A detailed Tree Transplanting Specification shall be provided in the Contract Specification, if applicable. Sufficient time for	All existing trees to be affected by the works;	I
			necessary tree root and crown preparation periods shall be allowed in the project programme.	Upon handover and completion of works.	
Table 15.6	12.3	-	CM10 - Land formation works shall be followed with advanced hydroseeding around taxiways and runways as soon as practical.	All affected existing grass areas around runways and verges/Duration of works;	I
				Upon handover and completion of works.	
			Cultural Heritage Impact – Construction Phase		
			Not applicable to the construction stage of this project.		
			Health Impact – Aircraft Emissions		
			Not applicable to the construction stage of this project.		



EIA Ref.	EM&A Ref.	EP Condition	Environmental Protection Measures	Location / Duration of measures Timing of completion of measures	Mitigation Measures Implemented?^
			Health Impact – Aircraft Noise		
			Not applicable to the construction stage of this project.		
Notes:					

"-" For items denoted as "-" provided under the columns of EM&A Ref. or EP Condition, environmental protection measures should be referred to the relevant paragraph(s) / table(s) in the approved EIA Report.

"I" Implemented and on-going where applicable.

" N/A " Not applicable to the construction works implemented during the reporting month. " ^ " Checked by ET through site inspection and record provided by the Contractor.

Appendix B. Monitoring Schedule

Monitoring Schedule of This Reporting Period

Oct-22

Sunday	Monday	Tuesday	Wednesday	Thursday	Friday	Saturday
						1
						WQ General
						mid-ebb: 16:40 mid-flood: 11:13
2	3	4	5	6	7	8
	Site Inspection		Site Inspection	Site Inspection	Site Inspection	
	CWD Survey (Vessel)				CWD Survey (Vessel)	
	AR1A, AR2		[4]			AR1A, AR2
	NM1A, NM5		NM4, NM6 ^[1]		NM4, NM6	
		WQ General		WQ General		WQ General
		mid-ebb: 07:23 mid-flood: 20:21		mid-ebb: 10:12 mid-flood: 17:4		mid-ebb: 11:54 mid-flood: 18:41
9	10	11	12	13	14	15
	Site Inspection	Site Inspection	Site Inspection	Site Inspection	Site Inspection	-
		CWD Survey (Vessel)				
					AR1A, AR2	
				NM4, NM6	NM1A, NM5	
		WQ General		WQ General		WQ General
		mid-ebb: 13:48 mid-flood: 07:48		mid-ebb: 14:5- mid-flood: 09:11		mid-ebb: 16:00 mid-flood: 11:05
16	17	18	19	20	21	22
	Site Inspection	Site Inspection	Site Inspection	Site Inspection	Site Inspection	
	CWD Survey (Vessel, Land-based)		CWD Survey (Vessel)	CWD Survey (Vessel)		
				AR1A, AR2 NM1A, NM5		
				NMTA, NM5	NM4, NM6	
		WQ General ^[2]		WQ General		WQ General
		mid-ebb: 06:20 mid-flood: 19:11	0	mid-ebb: 09:1- mid-flood: 17:10	4 D	mid-ebb: 11:00 mid-flood: 17:42
23	24	25	26	27	28	29
	Site Inspection	Site Inspection	Site Inspection	Site Inspection	Site Inspection	
	CWD Survey (Vessel)			CWD Survey (Vessel, Land-based)		
			AR1A, AR2 NM1A, NM5		NM4, NM6	
			NIVITA, NIVIS		NIVI4, NIVI6	
		WQ General		WQ General		WQ General
		mid-ebb: 12:52 mid-flood: 06:51		mid-ebb: 14:13 mid-flood: 08:20	6	mid-ebb: 15:44 mid-flood: 10:20
30	31	Notes:	÷		·	
	Site Inspection	CWD - Chinese White Dolphin				
		CAND - Chinese White Dolphin	NM1A/AR1A - Man Tung Road Park			
		Air quality and Noise Monitoring Station	NM4 - Ching Chung Hau Po Woon Prin	nary School		
			NM5/AR2 - Village House, Tin Sum NM6 - House No. 1, Sha Lo Wan			
		WQ - Water Quality				
			NM6 were rescheduled from 30 Septemb tides on 18 October 2022 was cancelled	er 2022 to 5 October 2022 due to the hoisting of Am	ber Rainstorm Signal.	
		TEL WG WORKONNY IOLDOLLI EDD and 1000	illes on to October 2022 was cancelled	ade to otrong wind signal NU.3 III IOICE.		

Tentative Monitoring Schedule of Next Reporting Period

Nov-22

Sunday	Monday	Tuesday	Wednesday	Thursday	Friday	Saturday
		1	2	3	4	5
		Site Inspection	Site Inspection	Site Inspection	Site Inspection	
		AR1A, AR2 NM1A, NM5	NM4, NM6			
		WQ General mid-ebb: 05:45		WQ General mid-ebb: 08:4	0	WQ General mid-ebb: 10:42
		mid-flood: 18:26		mid-flood: 16:2	5	mid-flood: 17:28
6	7	8	9	10	11	12
	Site Inspection	Site Inspection	Site Inspection	Site Inspection	Site Inspection	
	CWD Survey (Vessel) AR1A, AR2		CWD Survey (Vessel)	CWD Survey (Vessel)	CWD Survey (Vessel)	AR1A, AR2
	NM1A, NM5				NM4, NM6	
		WQ General		WQ General		WQ General
		mid-ebb: 12:48		mid-ebb: 14:0		mid-ebb: 15:03
13	14	mid-flood: 07:02	16	mid-flood: 08:3	6 18	mid-flood: 10:07 19
15	Site Inspection	Site Inspection	Site Inspection	Site Inspection	Site Inspection	19
	CWD Survey (Vessel)	CWD Survey (Land-based)		CWD Survey (Vessel)	CWD Survey (Vessel)	
		Civit Carlo Salvey (Land Saleed)			AR1A, AR2	
				NM4, NM6	NM1A, NM5	
		WQ General		WQ General		WQ General
		mid-ebb: 04:42 mid-flood: 17:02		mid-ebb: 06:24 mid-flood: 19:3		mid-ebb: 09:11 mid-flood: 16:18
20	21	22	23	24	25	26
	Site Inspection	Site Inspection	Site Inspection	Site Inspection	Site Inspection	
	CWD Survey (Vessel)	CWD Survey (Land-based)				
				AR1A, AR2 NM1A, NM5	NM4, NM6	
		WQ General		WQ General		WQ General
		mid-ebb: 11:44		mid-ebb: 13:1	6	mid-ebb: 14:47
07		mid-flood: 17:29	20	mid-flood: 07:4	2	mid-flood: 09:30
27	28 Site Inspection	29 Site Inspection	30 Site Inspection			
			AR1A, AR2			
			NM1A, NM5			
		WQ General				
		mid-ebb: 04:35 mid-flood: 17:04				
		Notes:	1			
		Contract Number - Site Inspection				
		CWD - Chinese White Dolphin	NM1A/AR1A - Man Tung Road Park			
		Air quality and Noise Monitoring Station	NM4 - Ching Chung Hau Po Woon Po NM5/AR2 - Village House, Tin Sum	rimary School		
			NM5/AR2 - Village House, Tin Sum NM6 - House No. 1, Sha Lo Wan			
		WQ - Water Quality				

Appendix C. Monitoring Results

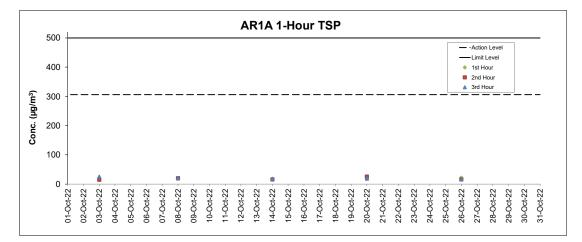
Air Quality Monitoring Results

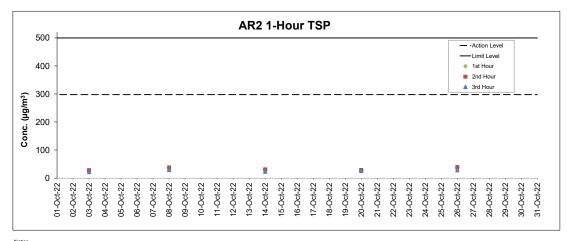
1-hour TSP Results Station: AR1A- Man Tung Road Park

						Action Level	Limit Level
Date	Time	Weather	Wind Speed (m/s)	Wind Direction	1-hr TSP (μg/m³)		
				(deg)	1 m 131 (µ6/m /	(μg/m³)	(µg/m ³)
3-Oct-22	12:52	Sunny	3.9	173	21	306	500
3-Oct-22	13:52	Sunny	2.8	Variable	15	306	500
3-Oct-22	14:52	Sunny	3.3	108	26	306	500
8-Oct-22	12:33	Sunny	3.1	55	19	306	500
8-Oct-22	13:33	Sunny	3.3	80	20	306	500
8-Oct-22	14:33	Sunny	3.9	100	21	306	500
14-Oct-22	12:38	Sunny	2.8	Variable	18	306	500
14-Oct-22	13:38	Sunny	3.1	326	16	306	500
14-Oct-22	14:38	Sunny	5.3	268	18	306	500
20-Oct-22	12:47	Sunny	6.1	105	18	306	500
20-Oct-22	13:47	Sunny	5.8	116	26	306	500
20-Oct-22	14:47	Sunny	4.7	108	19	306	500
26-Oct-22	13:03	Sunny	4.2	92	22	306	500
26-Oct-22	14:03	Sunny	3.3	137	16	306	500
26-Oct-22	15:03	Sunny	5.3	263	17	306	500

1-hour TSP Results Station: AR2- Village House Tin Sum

Date	Time	W/anth an		Wind Direction	4	Action Level	Limit Level
Date	Time	Weather	Wind Speed (m/s)	(deg)	1-hr TSP (μg/m ³)	(µg/m³)	(µg/m³)
3-Oct-22	8:41	Sunny	3.3	50	26	298	500
3-Oct-22	9:41	Sunny	3.3	52	28	298	500
3-Oct-22	10:41	Sunny	3.3	61	22	298	500
8-Oct-22	8:41	Sunny	4.7	60	32	298	500
8-Oct-22	9:41	Sunny	3.9	34	38	298	500
8-Oct-22	10:41	Sunny	3.3	30	29	298	500
14-Oct-22	8:46	Sunny	5.3	56	29	298	500
14-Oct-22	9:46	Sunny	4.2	40	31	298	500
14-Oct-22	10:46	Sunny	2.8	48	23	298	500
20-Oct-22	8:51	Sunny	7.5	75	24	298	500
20-Oct-22	9:51	Sunny	6.7	75	29	298	500
20-Oct-22	10:51	Sunny	5.6	84	26	298	500
26-Oct-22	8:46	Sunny	6.4	84	30	298	500
26-Oct-22	9:46	Sunny	4.9	82	39	298	500
26-Oct-22	10:46	Sunny	4.2	53	28	298	500





Notes 1. Major site activities carried out during the reporting period are summarized in Section 1.4 of the monthly EM&A report. 2. Weather conditions during monitoring are presented in the data tables above. 3. QA/QC requirements as stipulated in the EM&A Manual were carried out during measurement.

Noise Monitoring Results

Noise Measurement Results Station: NM1A- Man Tung Road Park

Date	Weather	Time	Measured	Measured	1
Date	weather	Time	L ₁₀ dB(A)	L ₉₀ dB(A)	L _{eq(30mins)} dB(A) ^
3-Oct-22	Sunny	12:24	56.9	52.5	
3-Oct-22	Sunny	12:29	57.7	52.9	1
3-Oct-22	Sunny	12:34	57.0	53.1	59
3-Oct-22	Sunny	12:39	56.8	53.1	39
3-Oct-22	Sunny	12:44	57.1	53.1	
3-Oct-22	Sunny	12:49	56.7	53.2	
14-Oct-22	Sunny	13:49	65.0	50.2	
14-Oct-22	Sunny	13:56	67.8	49.2	
14-Oct-22	Sunny	14:01	68.0	52.3	67
14-Oct-22	Sunny	14:07	68.1	51.2	- 0/
14-Oct-22	Sunny	14:20	68.2	50.9	
14-Oct-22	Sunny	14:25	55.5	48.0	
20-Oct-22	Sunny	12:29	63.8	55.7	
20-Oct-22	Sunny	12:34	63.2	57.0	
20-Oct-22	Sunny	12:39	63.9	58.6	66
20-Oct-22	Sunny	12:44	64.7	52.9	00
20-Oct-22	Sunny	12:49	68.4	61.1	
20-Oct-22	Sunny	12:54	67.5	62.1	
26-Oct-22	Sunny	12:11	62.3	54.4	
26-Oct-22	Sunny	12:16	63.3	55.4]
26-Oct-22	Sunny	12:21	63.2	56.1	- 64
26-Oct-22	Sunny	12:26	63.6	57.5	04
26-Oct-22	Sunny	12:31	62.9	55.5]
26-Oct-22	Sunny	12:36	62.8	56.4	

Remarks: (^) +3dB (A) correction in Leq(30mins) dB(A) was applied to free-field measurement.

Noise Measurement Results

Station: NM4- Ching Chung Hau Po Woon Primary School

Date	Weather	Time	Measured	Measured	
Date	weather	mile	L ₁₀ dB(A)	L ₉₀ dB(A)	L _{eq(30mins)} dB(A) ^
5-Oct-22	Sunny	12:16	64.8	60.8	
5-Oct-22	Sunny	12:21	65.1	60.6	
5-Oct-22	Sunny	12:26	65.5	61.4	69*
5-Oct-22	Sunny	12:31	64.7	61.9	09
5-Oct-22	Sunny	12:36	63.0	60.6	
5-Oct-22	Sunny	12:41	63.6	60.4	
7-Oct-22	Sunny	12:31	57.0	54.4	
7-Oct-22	Sunny	12:36	58.8	55.0	
7-Oct-22	Sunny	12:41	57.6	53.4	61
7-Oct-22	Sunny	12:46	56.0	53.3	10
7-Oct-22	Sunny	12:51	55.2	53.6	
7-Oct-22	Sunny	12:56	55.0	53.8	
13-Oct-22	Sunny	8:06	60.1	53.3	
13-Oct-22	Sunny	8:11	61.7	55.3	
13-Oct-22	Sunny	8:16	61.8	54.6	63
13-Oct-22	Sunny	8:22	61.3	54.4	05
13-Oct-22	Sunny	8:27	62.4	55.2	
13-Oct-22	Sunny	8:32	60.6	52.4	
21-Oct-22	Sunny	9:30	60.3	57.0	
21-Oct-22	Sunny	9:35	60.4	57.2	
21-Oct-22	Sunny	9:40	61.4	57.4	64*
21-Oct-22	Sunny	9:45	62.0	58.1	04
21-Oct-22	Sunny	9:50	62.6	58.5	
21-Oct-22	Sunny	9:55	59.7	57.3	
28-Oct-22	Sunny	11:15	61.8	57.8	
28-Oct-22	Sunny	11:20	63.1	58.3]
28-Oct-22	Sunny	11:25	63.4	58.8	66
28-Oct-22	Sunny	11:30	62.4	57.7	00
28-Oct-22	Sunny	11:35	67.7	57.5]
28-Oct-22	Sunny	11:40	63.2	58.4]

(^) +3dB (A) correction in Leq(30mins) dB(A) was applied to free-field measurement. (*) The measurement result was corrected with reference to the baseline monitoring levels.

Noise Measurement Results Station: NM5- Village House, Tin Sum

Date	Weather	Time	Measured	Measured	
Date	weather	Time	L ₁₀ dB(A)	L ₉₀ dB(A)	L _{eq(30mins)} dB(A) ^
3-Oct-22	Sunny	9:47	52.0	48.8	
3-Oct-22	Sunny	9:52	51.2	48.9	
3-Oct-22	Sunny	9:57	51.6	49.2	54
3-Oct-22	Sunny	10:02	51.0	48.8	54
3-Oct-22	Sunny	10:07	51.2	49.1	
3-Oct-22	Sunny	10:12	51.5	48.9	
14-Oct-22	Sunny	9:02	54.9	52.5	
14-Oct-22	Sunny	9:07	54.9	52.6	
14-Oct-22	Sunny	9:12	58.0	52.9	53*
14-Oct-22	Sunny	9:17	59.9	53.1	
14-Oct-22	Sunny	9:22	59.5	52.9	
14-Oct-22	Sunny	9:27	59.4	53.4	
20-Oct-22	Sunny	8:45	64.5	53.5	
20-Oct-22	Sunny	8:50	56.2	52.6	
20-Oct-22	Sunny	8:55	62.3	52.5	61*
20-Oct-22	Sunny	9:00	62.8	52.9	1 01
20-Oct-22	Sunny	9:05	63.6	52.6	
20-Oct-22	Sunny	9:10	61.8	54.2	
26-Oct-22	Sunny	8:15	53.0	52.2	
26-Oct-22	Sunny	8:20	53.2	52.0	
26-Oct-22	Sunny	8:25	52.8	51.9	57*
26-Oct-22	Sunny	8:30	53.6	52.2	
26-Oct-22	Sunny	8:35	52.9	52.1]
26-Oct-22	Sunny	8:40	53.1	52.1]

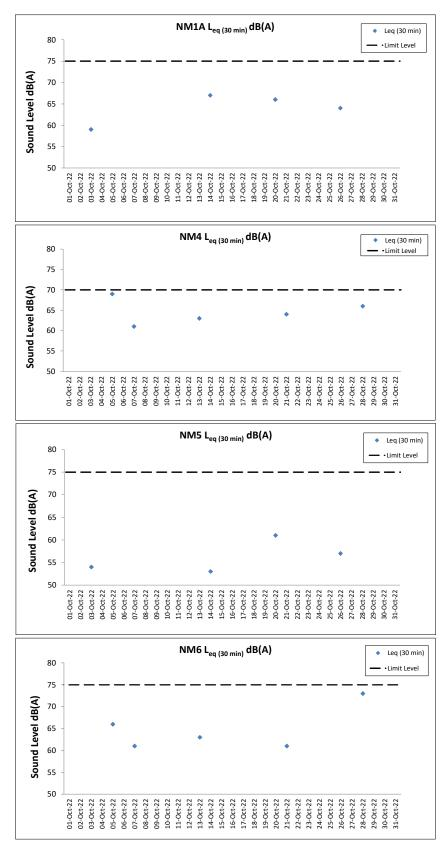
(^) +3dB (A) correction in Leq(30mins) dB(A) was applied to free-field measurement. (*) The measurement result was corrected with reference to the baseline monitoring levels.

Noise Measurement Results

Station: NM6- House No.1 Sha Lo Wan

Date	Weather	Time	Measured	Measured	
Date	weather	Time	L ₁₀ dB(A)	L ₉₀ dB(A)	L _{eq(30mins)} dB(A) ^
5-Oct-22	Sunny	15:19	67.0	52.8	
5-Oct-22	Sunny	15:24	65.6	53.6	
5-Oct-22	Sunny	15:29	67.0	53.9	- 66
5-Oct-22	Sunny	15:34	63.6	52.3	00
5-Oct-22	Sunny	15:39	63.4	52.0]
5-Oct-22	Sunny	15:44	53.7	52.0	
7-Oct-22	Sunny	14:51	65.7	50.9	
7-Oct-22	Sunny	14:56	59.9	54.3	1
7-Oct-22	Sunny	15:01	59.2	53.6	61
7-Oct-22	Sunny	15:06	57.8	53.4	01
7-Oct-22	Sunny	15:11	55.0	51.4]
7-Oct-22	Sunny	15:16	53.3	52.0]
13-Oct-22	Sunny	10:07	61.3	49.0	
13-Oct-22	Sunny	10:12	57.0	52.3]
13-Oct-22	Sunny	10:17	57.1	51.3	- 63
13-Oct-22	Sunny	10:22	58.5	53.0	05
13-Oct-22	Sunny	10:29	56.6	52.9]
13-Oct-22	Sunny	10:35	56.2	52.5]
21-Oct-22	Sunny	11:26	56.4	52.3	
21-Oct-22	Sunny	11:31	56.8	51.7	
21-Oct-22	Sunny	11:36	61.6	53.0	61
21-Oct-22	Sunny	11:42	61.3	53.7	
21-Oct-22	Sunny	11:47	62.0	53.2]
21-Oct-22	Sunny	11:52	60.7	54.1	
28-Oct-22	Sunny	9:42	72.4	55.7	
28-Oct-22	Sunny	9:47	71.7	61.5	
28-Oct-22	Sunny	9:52	74.4	59.2	73*
28-Oct-22	Sunny	9:57	77.2	56.8] /3'
28-Oct-22	Sunny	10:02	68.1	55.1]
28-Oct-22	Sunny	10:07	77.2	57.1	

Remarks: (^) +3dB (A) correction in Leq(30mins) dB(A) was applied to free-field measurement. (*) The measurement result was corrected with reference to the baseline monitoring levels.



Notes

1. Major site activities carried out during the reporting period are summarized in Section 1.4 of the monthly EM&A report.

2. Weather conditions during monitoring are presented in the data tables above.

3. QA/QC requirements as stipulated in the EM&A Manual were carried out during measurement.

Water Quality Monitoring Results

Expansion of Hong Kong International Airport into a Three-Runway System Water Quality Monitoring

Water Quality Monitoring Results on 01 October 22 during Mid-Ebb Tide

water Qua	nty wonte	oring Resu	nts on		01 October 22	during Mid-																				
Monitoring	Weather	Sea	Sampling	Water			Current Speed	Current	Water Te	emperature (°C)	F	pН	Salin	nity (ppt)	DOS	Saturation (%)	Disso Oxy		Turbidity	/(NTU)	Suspende (mg		Coordinate	Coordinate		
Station	Condition	Condition	Time	Depth (m)	Sampling Dept	h (m)	(m/s)	Direction	Value	Average	Value	Average	Value	Average	Value	1 ·		-	Value	DA	Value	DA	HK Grid (Northing)	HK Grid (Easting)		
						1.0	0.2	206	27.6		8.2		28.9		85.7		5.8		8.6		9					
					Surface	1.0	0.1	210	27.6	27.6	8.2	8.2	28.9	28.9	85.6	85.7	5.7		8.5		10					
		- ·				4.1	0.2	195	27.4		8.2		29.0		84.7		5.7	5.7	11.5	1	10	_				
C1	Fine	Rough	16:47	8.2	Middle	4.1	0.1	188	27.4	27.4	8.2	8.2	29.0	29.0	84.5	84.6	5.7		11.6	11.4	9	9	815603	804229		
					Detter	7.2	0.2	197	27.3	07.0	8.2		29.1	00.4	84.0	04.4	5.7	5 7	14.1		9					
					Bottom	7.2	0.2	197	27.3	27.3	8.2 8.2	8.2	29.1	29.1	84.0 84.1	84.1	5.7	5.7	14.1		9					
					Curtana	1.0	0.1	354	28.0	28.0	8.1	0.4	26.4	26.4	80.2	80.2	5.4		4.9		9					
					Surface	1.0	0.1	349	28.0	28.0	8.1	8.1	26.4	20.4	80.2	80.2	5.4	.	4.9		10					
C2	Fine	Davish	14:58	9.2	Middle	4.6	0.1	346	27.7		8.1	8.1	26.6	26.6	78.4	78.4	5.3	5.4	5.5	6.9	10	11	825671	806959		
62	Fine	Rough	14:58	9.2	IVIIdale	4.6	0.1	340	27.7	21.1	8.1	0.1	26.6	20.0	78.4	78.4	5.3		5.6	6.9	10	11	823671	806955		
					Bottom	8.2	0.1	348	27.3	27.3	8.2	8.2	28.5	28.6	81.2 81.2	81.2	5.5	5.5	10.1		12					
					BOILOITI	8.2	0.1	351	27.3	21.5	8.2	0.2	28.6	20.0	81.2	01.2	5.5	5.5	10.2		12					
					Surface	1.0	0.1	83	28.0	28.0	8.1	8.1	32.3	32.3	81.2	2 81.3	, 81.3	81.3	5.3		5.0		10			
					Sullace	1.0	0.1	86	27.9	28.0	8.1	0.1	32.3	32.3	81.3	81.3 5.3	5.3	5.4	5.0		5.6 11 9		822090	817810		
C3	Misty	Moderate	16:04	9.0	Middle	4.5	0.1	88	27.9	27.9	8.1	8.1	32.4	32.4	81.9	82.1	5.4	5.4	5.6	5.6		9				
03	wisty	Moderate	10.04	5.0		4.5	0.1	85	27.9		8.1	0.1	32.4	32.4	82.2	02.1	5.4		5.5	5.0	9	9	022090			
					Bottom	8.0	0.2	89	27.9	27.9	8.2	8.2	32.4	32.4	85.1 86.8	86.0	5.6		6.3		8					
						8.0	0.1	94	27.9	21.9	8.2	0.2	32.4	32.4	86.8	00.0	5.7	5.7	6.3		8					
					Surface	1.0	0.1	195	27.6	27.6	8.2	8.2	29.0	.0 29.0 .9 28.0	86.8	86.8 5.8	5.8		8.7		10	Ţ	818335	806467		
					Gunace	1.0	0.2	189	27.6		8.2	0.2	29.0		86.8		5.8	5.8	8.6	7.9	10					
IM1	Fine	Rough	16:14	7.6	Middle	3.8	0.0	205	27.6		8.2	8.2	28.9		86.3	86.4	5.8	5.0	8.7		11	10				
	1 110	rtougn	10.14	7.0	middle	3.8	0.0	199	27.6	27.0	8.2	0.2	28.9	20.0	86.4	00.4	5.8		8.8		9 10	10	010000			
					Bottom	6.6	0.1	208	27.2	27.2	8.2	8.2	29.1	29.1	82.5 82.3	82.4	5.6	5.6	6.4		11	j l	1			
					Bollom	6.6	0.1	208	27.2	27.2	8.2	0.2	29.1	2011		02.1	5.6	0.0	6.4		10					
					Surface	1.0	0.0	164	27.9	27.9	8.2	8.2	28.6	28.6	86.3	86.3	5.8		7.6		11					
						1.0	0.0	159	27.9		8.2		28.6		86.3		5.8	5.7	7.6		11					
IM2	Fine	Rough	16:02	7.8	Middle	3.9	0.0	161	27.4	27.5	8.2	8.2	28.9	28.8	83.2 83.6	83.4	5.6	0	10.4	7.7	11	11	819199	806216		
		g.				3.9	0.0	167	27.5		8.2		28.8				5.6		10.4		10					
					Bottom	6.8	0.0	159	27.1	27.1	8.2	8.2	29.3	29.3	83.1 83.2	83.2	5.6	5.6	5.0		10					
						6.8	0.0	165	27.1		8.2		29.3				5.6		5.0		10					
			1		Surface	1.0	0.1	74	27.9	27.9	8.1	8.1	28.4	28.4	86.7 86.8	86.8	5.8		6.6	4	11		1			
			1			1.0	0.1	69	27.9	-	8.2	-	28.4				5.8	5.8	6.6] [10					
IM7	Fine	Rough	15:32	8.4	Middle	4.2	0.1	86	27.9	27.9	8.2	8.2	28.4	28.4	86.6	86.7	5.8		7.5	6.5	11	11	821331	806843		
		5			ivildale	4.2	0.1	89	27.9	9	8.2	-	28.4		86.7		5.8		7.5		6.5		021331	0000-0		
		Bottom	Bottom	7.4	0.1	101	27.2 27.2	8.2	8.2	28.9	28.9	83.4	83.7	5.6	5.7	5.3	3	12		1						
						7.4	0.1	108	27.2		8.2	-	28.9		84.0		5.7	-	5.4		13					

DA: Depth-Averaged

Calm: Small or no wave; Moderate: Between calm and rough; Rough : White capped or rougher

Value exceeding Action Level is underlined; Value exceeding Limit Level is bolded and underlined

Expansion of Hong Kong International Airport into a Three-Runway System Water Quality Monitoring

Water Quality Monitoring Results on 01 October 22 during Mid-Ebb Tide

Nater Quali	ity Monite	oring Resu	lts on		01 October 22	during Mid-	Ebb Tide	÷																
Monitoring	Weather	Sea	Sampling	Water	Sampling Dep	th (m)	Current Speed	Current	Water Te	emperature (°C)		pН	Salin	ity (ppt)		aturation (%)	Disso Oxy		Turbidity	(NTU)	Suspended (mg/l		Coordinate HK Grid	Coordinate HK Grid
Station	Condition	Condition	Time	Depth (m)	Sampling Dep	un (m)	(m/s)	Direction	Value	Average	Value	Average	Value	Average	Value	Average	Value	DA	Value	DA	Value	DA	(Northing)	(Easting)
					Surface	1.0	0.1	352	28.1	28.1	8.3	8.3	30.2	30.2	88.4	88.5	5.8		5.1		11			
					Cunaco	1.0	0.1	352	28.1	20.1	8.3	0.0	30.3	00.2	88.5	00.0	5.8	5.9	5.2	_	10			
IM10	Misty	Moderate	14:57	8.8	Middle	4.4	0.1	4	28.3	28.4	8.3	8.3	30.3	30.3	88.9	89.0	5.9		6.8	6.4	10	10	822243	809828
-	.,		-			4.4	0.1	356	28.4		8.3		30.3		89.1		5.9		6.9	-	10	-		
					Bottom	7.8	0.1	341	28.6	28.7	8.3	8.3	30.1	30.1	89.8	90.0	5.9	5.9	7.3	-	9			
						7.8	0.0	346 313	28.8		8.3		30.1		90.2		5.9		7.3	──	9			
					Surface	1.0	0.0	313	28.1 28.1	28.1	8.1 8.1	8.1	30.7 30.7	30.7	88.6 88.8	88.7	5.8 5.9		5.2 5.2	-	9 9			
						4.0	0.0	326	27.8		8.1		30.7		89.9		6.0	5.9	6.8	-	10			
IM11	Misty	Moderate	15:04	8.0	Middle	4.0	0.0	324	27.7	27.8	8.1	8.1	30.9	30.9	90.3	90.1	6.0		6.8	6.7	9	9	821510	810560
						7.0	0.0	297	27.6		8.2		31.0		91.3		6.1		8.0	1	9			
					Bottom	7.0	0.0	291	27.5	27.6	8.2	8.2	31.0	31.0	92.6	92.0	6.2	6.2	7.9	1	10			
						1.0	0.0	59	27.9		8.1		30.9		85.0		5.6		7.7	<u> </u>	13			
					Surface	1.0	0.0	65	27.9	27.9	8.1	8.1	30.9	30.9	85.0	85.0	5.6		7.8		12			
						4.2	0.1	82	27.9		8.1		30.9		88.6		5.9	5.8	8.2	1	11			
IM12	Misty	Moderate	15:11	8.4	Middle	4.2	0.1	83	27.9	27.9	8.1	8.1	30.9	30.9	89.1	88.9	5.9		8.1	8.3	10	11	821161	811536
					Deller	7.4	0.0	73	27.9	07.0	8.1		31.0	00.0	91.8	00.0	6.1		9.0		10			
					Bottom	7.4	0.0	78	27.9	27.9	8.1	8.1	30.9	30.9	92.7	92.3	6.1	6.1	9.1	1	9			
					Surface	1.0	0.0	18	28.1	29.4	8.1	8.1	30.6	30.6	82.9	83.0	5.5		2.7		11			
					Sunace	1.0	0.1	19	28.1	28.1	8.1	8.1	30.6	30.6	83.0	83.0	5.5	5.5	2.7		10			
SR1A	Misty	Moderate	15:30	5.0	Middle	2.5	0.0	13	-	-	-	_	-		•	_	-	5.5	-	3.2	-	10	819976	812655
OKIA	whoty	Moderate	15.50	5.0	Middle	2.5	0.0	10	-		-	_	-	-	-	_	-		-	5.2	-	10	013370	012000
					Bottom	4.0	-	20	28.0	28.0	8.1	8.1	30.7	30.7	83.4		5.5	5.5	3.7		9		i l	Í
					Bollom	4.0	0.1	14	28.0	20.0	8.1	0.1	30.7	00	83.6	00.0	5.5	0.0	3.6		9			
					Surface	1.0	0.1	38	28.0	28.0	8.1	8.1	31.2		90.6	90.9	6.0		7.2		8			
						1.0	0.1	34	28.0		8.1		31.2		91.2		6.0	6.0	7.1	_	9			
SR2	Misty	Moderate	15:43	5.2	Middle	-	0.1	61	-	-	-	-	-	-	-	-	-		-	7.6	-	9	821445	814189
	,					-	0.0	64	-		-		-		-		-		-	-	-			
					Bottom	4.2	0.0	24	27.9	27.9	8.1	8.1	31.3	31.2	94.2	94.9	6.2	6.3	8.0	-	9			
						4.2	0.1	27	27.9		8.1		31.1		95.5		6.3		8.1	┿━━━	10			
					Surface	1.0 1.0	0.0	56 53	27.7 27.7	27.7	8.1 8.1	8.1	28.2 28.2	28.2	83.2 83.2	83.2	5.6		7.3	-	10 11			
						4.1	0.0	53 64	27.7						83.2 82.7		5.6 5.6	5.6	7.3 8.9	-	11			
SR3	Fine	Rough	15:24	8.1	Middle	4.1	- 0.0	58	27.5	27.5	8.2 8.2	8.2	28.5 28.5	28.5	82.8	82.8	5.6		9.0	9.5	9	10	822133	807591
						7.1	0.1	79	27.5		8.2		28.7		82.7		5.6		12.2	-	10			
					Bottom	7.1	0.1	78	27.4	27.4	8.2	8.2	28.7	28.7	82.7	82.7	5.6	5.6	12.2	1	9			
·						1.0	0.0	314	27.8		8.1		28.9		79.2		5.3		5.9	<u> </u>	11			
					Surface	1.0	0.0	315	27.8	27.8	8.1	8.1	28.9	28.9	79.0	79.1	5.3		5.9	1	12			
						5.1	0.0	311	27.5		8.1	L	29.5		74.6		5.0	5.2	5.7	1	10			
SR4A	Fine	Rough	17:22	10.1	Middle	5.1	0.1	316	27.5	27.5	8.1	8.1	29.5	29.5	74.7	74.7	5.0		5.7	6.1	10	11	817171	807787
					Detter	9.1	0.0	290	27.5	27.5	8.1	0.4	29.6	20.0	76.2	70.0	5.1	E 4	6.8	1	10			
					Bottom	9.1	0.0	289	27.5	27.5	8.1	8.1	29.6	29.6	76.3	76.3	5.1	5.1	6.7	1	10			
İ					Surface	1.0	-	-	27.9	27.9	8.1	0.1	30.8	30.8	90.9	00.0	6.0		8.5	Π	10			
				Surface	1.0	-	-	27.9	21.9	8.1	8.1	30.8	30.8	90.9	90.9	6.0	6.0	8.4	1	10				
SR8	Micty	Modorato	15:15	5.6	Middlo	-	-	-	-	_	-	_	-		-		-	6.0	-	0.0	-	12	820381	811618
SKO	Misty	Moderate	15:15	5.6	Middle	-	-	-	-	27.8 27.8	-		-	-	-		-		-	8.9	-	12	820381	810110
						4.6	-	-	27.8		8.1	8.1	30.8	30.7	93.3	94.5	6.2	6.3	9.4]	14			
					Dottom	4.6	-	-	27.8	21.0	8.1	0.1	30.7	30.7	95.6	34.5	6.3	0.5	9.4	1	13			I

DA: Depth-Averaged Calm: Small or no wave; Moderate: Between calm and rough; Rough : White capped or rougher Value exceeding Action Level is underlined; Value exceeding Limit Level is bolded and underlined

Expansion of Hong Kong International Airport into a Three-Runway System Water Quality Monitoring

Water Quality Monitoring Results on 01 October 22 during Mid-Flood Tide DO Saturation Suspended Solid Dissolved Curren Water Temperature (°C) pН Salinity (ppt) Turbidity(NTU) Coordinate Coordinate Weather Sea Sampling Water Monitoring Speed Current (%) Oxygen (mg/L) Sampling Depth (m) HK Grid HK Grid Station Direction DA DA Value DA Value (Northing) (Easting) Condition Condition Time Depth (m) (m/s) Value Average Value Average Value Average Value Average Value 1.0 0.4 38 27.8 8.2 28.7 85.6 5.7 7.7 8 Surface 27.8 8.2 28.7 85.6 1.0 0.3 27.8 8.2 28.7 85.6 7.7 9 43 5.7 5.7 3.7 0.3 25 27.2 8.2 29.1 83.0 5.6 6.7 9 8.2 29.1 83.0 6.6 10 815599 804229 C1 Sunny Rough 10:33 7.4 Middle 27.2 8.2 29.1 10 3.7 0.3 18 27.2 83.0 5.6 6.7 10 6.4 0.3 38 27.1 8.2 29.2 82.9 5.6 5.4 5.6 Bottom 27.1 8.2 29.2 83.0 6.4 0.3 39 27.1 8.2 29.2 83.0 5.6 5.4 11 1.0 0.3 339 27.5 8.2 28.7 82.7 5.6 8.8 10 8.2 28.7 82.7 Surface 27.5 1.0 0.3 336 27.5 8.2 28.7 82.7 5.6 8.9 10 5.6 4.1 0.3 347 27.3 8.2 28.8 81.7 5.5 9.4 10 28.8 C2 8.1 27.3 8.2 81.7 10.0 11 825669 806968 Sunny Rough 12:11 Middle 4.1 0.3 354 27.3 8.2 28.8 81.7 5.5 9.5 11 7.1 0.3 344 27.3 8.2 28.9 81.4 5.5 11.6 12 8.2 28.9 5.5 Bottom 27.3 81.4 7.1 0.3 337 27.3 8.2 28.9 81.4 5.5 11.7 11 1.0 7.1 12 0.4 255 28.0 8.0 31.1 82.6 5.4 28.0 8.0 31.1 82.6 Surface 1.0 0.3 254 28.0 8.0 31.1 82.6 5.4 7.2 13 5.4 4.9 0.4 272 28.0 8.0 31.1 82.6 5.4 8.5 12 31.1 C3 Mistv Moderate 10:11 9.8 Middle 28.0 8.0 82.6 8.2 11 822114 817812 4.9 0.5 276 28.0 8.0 31.1 82.6 5.4 8.5 11 8.8 0.4 257 28.0 8.0 31.1 82.7 9.0 9 5.5 8.0 31.1 5.5 Bottom 28.0 82.7 31.1 5.5 8.8 0.4 253 28.0 8.0 82.7 9.1 8 1.0 0.2 18 27.8 28.4 4.6 9 8.1 85.4 5.7 Surface 27.8 8.1 28.4 85.4 1.0 0.1 18 27.8 8.1 28.4 85.4 5.7 4.6 9 5.7 3.1 0.2 24 27.5 5.7 7.9 9 8.1 28.5 83.9 8.1 28.5 IM1 Moderate 11:05 6.1 Middle 27.6 84.0 7.0 10 818342 806478 Sunny 3.1 10 0.2 25 27.6 8.2 28.5 84.1 5.7 7.9 5.1 0.2 8.2 29.0 8.7 12 14 27.2 82.0 5.5 8.2 29.0 82.1 5.5 27.2 Bottom 5.1 8.2 5.5 0.2 14 27.2 29.0 82.1 8.6 11 1.0 0.2 5 27.7 8.1 28.5 84.7 5.7 7.6 11 8.1 28.5 Surface 27.7 84.7 1.0 0.2 10 27.7 8.1 28.5 84.7 5.7 7.6 10 5.6 3.3 0.2 346 27.7 8.1 28.5 81.1 5.5 8.0 9 27.7 8.1 28.5 81.2 806247 IM2 Sunnv Moderate 11:18 6.6 Middle 7.0 10 819197 3.3 0.2 341 27.7 8.2 28.5 81.2 5.5 8.0 10 5.6 0.2 358 27.2 8.2 29.0 79.3 5.3 5.3 9 8.2 29.0 Bottom 27.2 79.3 5.3 5.6 0.2 356 27.2 8.2 29.0 79.3 5.3 5.4 10 1.0 0.2 27.8 6.4 10 338 8.1 28.1 84.5 5.7 8.1 28.1 Surface 27.8 84.5 1.0 0.2 334 27.8 8.1 28.1 84.4 5.7 6.5 9 5.6 3.8 0.3 356 27.3 8.2 28.7 81.2 5.5 3.8 9 IM7 Sunny Rough 11:37 7.5 Middle 27.3 8.2 28.7 81.3 4.9 9 821327 806835 3.8 8.2 28.7 81.3 5.5 3.8 10 0.3 351 27.3 6.5 0.2 320 27.1 8.2 29.3 5.5 4.6 9 81.5 27.1 8.2 29.3 81.5 5.5 Bottom 8.2 29.3 81.4 5.5 4.6 6.5 0.2 325 27.1 9

DA: Depth-Averaged

Calm: Small or no wave; Moderate: Between calm and rough; Rough : White capped or rougher

Value exceeding Action Level is underlined; Value exceeding Limit Level is bolded and underlined

Expansion of Hong Kong International Airport into a Three-Runway System Water Quality Monitoring

Water Quality Monitoring Results on 01 October 22 during Mid-Flood Tide

Vater Qual	ity Monite	oring Resu	lts on		01 October 22	during Mid-	Flood Ti	ide																	
Monitoring	Weather	Sea	Sampling	Water	Sampling Dep	th (m)	Current Speed	Current	Water Te	emperature (°C)	1	pН	Salin	ity (ppt)		aturation (%)	Disso Oxy		Turbidity	(NTU)	Suspende (mg/		Coordinate HK Grid	Coordinate HK Grid	
Station	Condition	Condition	Time	Depth (m)	Camping Dep	un (m)	(m/s)	Direction	Value	Average	Value	Average	Value	Average	Value	Average	Value	DA	Value	DA	Value	DA	(Northing)	(Easting)	
					Surface	1.0	0.4	290	28.2	28.2	8.1	8.1	30.4	30.4	89.1	89.2	5.9		4.5		10				
					Cundoo	1.0	0.3	292	28.2	20.2	8.1	0.1	30.4	00.1	89.3	00.2	5.9	6.0	4.5	-	11				
IM10	Misty	Moderate	11:14	8.2	Middle	4.1	0.3	274	28.2	28.2	8.1	8.1	30.4	30.4	90.3	90.5	6.0		7.6	6.9	10	10	822249	809831	
						4.1	0.3	279	28.2		8.1		30.4		90.7		6.0		7.5	-	9				
					Bottom	7.2	0.3	291	28.2	28.2	8.1	8.1	30.3	30.3	93.1 94.6	93.9	6.1	6.2	8.8	-	9				
						7.2	0.3	287 267	28.2 27.9		8.1		30.3				6.2		8.7 6.6		8 10				
					Surface	1.0	0.5	207	27.9	27.9	8.1 8.1	8.1	30.6 30.7	30.6	86.4 86.7	86.6	5.7 5.7		6.5	-	10				
						4.2	0.5	287	27.7		8.1		30.8		87.4		5.8	5.8	7.4	1	10				
IM11	Misty	Moderate	11:08	8.4	Middle	4.2	0.5	292	27.6	27.7	8.1	8.1	30.8	30.8	87.8	87.6	5.8		7.5	7.5	11	12	821511	810538	
						7.4	0.5	276	27.5		8.1		30.9		90.0		6.0		8.4	1	13				
					Bottom	7.4	0.5	282	27.4	27.5	8.1	8.1	30.9	30.9	90.9	90.5	6.0	6.0	8.5	1	14				
					Queferre	1.0	0.5	295	27.8	07.0	8.1	0.4	30.9	00.0	85.4	05.5	5.7		7.0		12				
					Surface	1.0	0.5	289	27.7	27.8	8.1	8.1	30.9	30.9	85.5	85.5	5.7	5.7	7.0	1	12				
IM12	Misty	Moderate	11:04	8.6	Middle	4.3	0.5	285	27.6	27.6	8.1	8.1	31.0	31.0	86.1 86.4	86.3	5.7	5.7	8.6	8.3	12	12	821165	811497	
111112	wisty	Moderate	11.04	0.0	IVIIdule	4.3	0.5	279	27.6	27.0	8.1	0.1	31.0	31.0	86.4	00.3	5.7		8.6	0.3	12	12	021100	011497	
					Bottom	7.6	0.4	277	27.4	27.4	8.1	8.1	31.1	31.1	91.5	91.9	6.1	6.1	9.5		11				
					Dettom	7.6	0.4	280	27.4	21.4	8.1	0.1	31.1	01.1	92.2	01.0	6.1	0.1	9.5	<u> </u>	11				
					Surface	1.0	0.0	196	27.6	27.6	8.1	8.1	30.9	30.9	90.0	90.1	6.0		3.1	-	14				
						1.0	0.0	195	27.5		8.1		30.9		90.2	••••	6.0	6.0	3.2	-	14				
SR1A	Misty	Moderate	10:43	5.2	Middle	2.6	0.0	186	-		-	-	-	-	-	-	-		-	3.9	-	13	819982	812655	
					Bottom	2.6	0.0	178	-		-		-		-		-		-	-	-				
						4.2	- 0.0	170 168	27.3 27.2	27.3	8.1 8.1	8.1	30.7 30.5	30.6	95.5 101.3	98.4	6.4 6.8	6.6	4.7 4.7	4	11 12				
						4.2	0.0	219	27.2										7.2	┝───					
					Surface	1.0	0.2	219	27.9	27.9	8.0 8.0	8.0	31.1 31.1	31.1	82.8 82.8	82.8	5.5 5.5		7.2	-		10 11			i -
						-	0.2	213	-				-		- 02.0		-	5.5	-	•					
SR2	Misty	Moderate	10:31	4.2	Middle	-	0.1	199	-	-	-	-	-	-	-		-		-	7.8	-	10	821477	814181	
					_	3.2	0.2	237	27.9		8.0		31.1		82.9		5.5		8.5	1	9				
					Bottom	3.2	0.2	233	27.9	27.9	8.0	8.0	31.1	31.1	82.9	82.9	5.5	5.5	8.5	1	10				
					Curface	1.0	0.3	355	27.8	27.8	8.1	8.1	28.2	00.0	84.4	04.4	5.7		6.2		14				
					Surface	1.0	0.3	353	27.8	27.8	8.1	0.1	28.2	28.2	84.4	84.4	5.7	5.6	6.2		13				
SR3	Sunny	Rough	11:45	7.8	Middle	3.9	0.2	335	27.3	27.3	8.2	8.2	28.8	28.8	80.8	80.8	5.5	5.0	6.4	8.3	12	12	822126	807565	
513	Sunny	Rough	11.45	7.0	Widdle	3.9	0.2	333	27.3	27.5	8.2	0.2	28.9	20.0	80.8	00.0	5.5		6.4	0.5	10	12	022120	007303	
					Bottom	6.8	0.3	330	27.1	27.2	8.2	8.2	29.2	29.2	81.7	81.8	5.5	5.5	12.3		10				
					Bottom	6.8	0.3	337	27.2		8.2	0.2	29.2	20.2	81.8	01.0	5.5	0.0	12.3	<u> </u>	10				
					Surface	1.0	0.0	223	27.2	27.2	8.1	8.1	28.5	28.5	80.6 80.7	80.7	5.5		7.6	-	10				
						1.0	0.0	219	27.2		8.1	-	28.5				5.5	5.5	7.5	-	10				
SR4A	Sunny	Moderate	09:50	8.6	Middle	4.3	0.0	241 240	27.0 27.0	27.0	8.1 8.1	8.1	28.5 28.5	28.5	79.9 80.0	80.0	5.4		9.3	9.4	10	11	817186	807800	
	SR4A Sullity Modelate					4.3	0.1			21.0							5.4		9.4	4	10				
					Bottom	7.6	0.1	240 241	27.0 27.0	27.0	8.1 8.1	8.1	28.6 28.6	28.6	79.8 79.8	79.8	5.4 5.4	5.4	11.3 11.3	•	12 11				
						1.0	-	-	27.0		8.1		30.6		87.1		5.8		7.3	┝───	12				
					Surface	1.0	-	-	27.9	27.9	8.1	8.1	30.6	30.6	87.2	87.2	5.8		7.3	1	12				
						-	-	-	-				-		- 07.2		-	5.8	-	1					
SR8	Misty	Moderate	10:59	4.0	Middle	-	-	-	-	-	-	-	-	-	-	- 1	-		-	7.7	-	11	820401	811639	
					Detter	3.0	-	-	27.8	27.9	8.1		30.7		87.5	07.7	5.8	5.0	8.1		11				
					Bottom	3.0	-	-	27.8	27.8	8.1	8.1	30.8	30.8	87.8	87.7	5.8	5.8	8.1	1	11				

DA: Depth-Averaged

Calm: Small or no wave; Moderate: Between calm and rough; Rough : White capped or rougher Value exceeding Action Level is underlined; Value exceeding Limit Level is bolded and underlined

Water Quality Monitoring Results on 04 October 22 during Mid-Ebb Tide

water Quai	ity wonite	oring Resu	lits on		04 October 22	during Mid-																		
Monitoring	Weather	Sea	Sampling	Water	Sampling De	oth (m)	Current Speed	Current	Water Te	emperature (°C)	pН	:	Salini	ity (ppt)		aturation (%)	Disso Oxy		Turbidity	(NTU)	Suspende (mg/		Coordinate HK Grid	Coordinate HK Grid
Station	Condition	Condition	Time	Depth (m)	Sampling De	501 (11)	(m/s)	Direction	Value	Average	Value Av	erage Va	'alue	Average	Value	Average	Value	DA	Value	DA	Value	DA	(Northing)	(Easting)
					Surface	1.0	0.4	205	27.8	27.8	8.2	B.2 2	28.3	28.3	83.5	83.5	5.6		9.2		4			
					Sunace	1.0	0.4	200	27.8	27.0	8.2	2 2	28.3	20.3	83.5 83.4	03.0	5.6	5.6	9.4		5			
C1	Cloudy	Moderate	07:40	8.4	Middle	4.2	0.5	217	27.5	27.5	8.2	8.2 2	29.7	29.7	82.6	82.7	5.5	5.0	11.1	11.2	4	4	815605	804267
C1	Cloudy	Woderate	07.40	0.4	Midule	4.2	0.5	210	27.5	27.5	8.2	2 2	29.7	23.1	82.7	02.7	5.5		11.2	11.2	5	4	013003	004207
					Bottom	7.4	0.5	192	27.5	27.5	8.2 8.2	8.2 2	29.8	29.8	83.6 83.9	83.8	5.6 5.6	5.6	13.0		3			
					Bollom	7.4	0.5	196	27.5	27.5	8.2	2 2	29.8	29.0	83.9	05.0	5.6	5.0	13.5		4			
					Surface	1.0	0.8	183	28.5	28.6	8.3		23.0	23.0	84.5	84.7	5.8		7.0		4			
					Sunace	1.0	0.8	184	28.6	20.0	8.3	2 2	22.9	23.0	84.9	04.7	5.8	5.5	6.8		5			
C2	Cloudy	Moderate	08:56	11.4	Middle	5.7	0.7	169	28.1	28.1	8.3		27.6	27.6	76.7	76.8	5.1	5.5	10.2	10.5	4	5	825683	806934
02	Cloudy	Moderate	00.00	11.4	Middle	5.7	0.6	161	28.1	20.1	8.3	2 2	27.6	27.0	76.8	70.0	5.2		10.3	10.5	5	5	023003	000934
					Bottom	10.4	0.7	165	28.1	28.1	8.3		27.7	27.7	77.3 77.4	77.4	5.2	5.2	14.3		6			
					Dollom	10.4	0.7	167	28.1	20.1	8.3	2 2	27.7	21.1	77.4	//.4	5.2	5.2	14.3		5			
					Surface	1.0	0.3	88	28.3	28.3	8.1	8.1 3	31.0	31.0	81.7	81.8	5.4		7.7		4			
					Sunace	1.0	0.3	95	28.3	20.3	8.1	3 3	31.1	31.0	81.9	01.0	5.4	5.4	7.6		4			
C3	Fine	Moderate	07:50	9.0	Middle	4.5	0.3	79	28.3	28.3	8.1	8.1 3	31.2	31.2	82.5	82.8	5.4	5.4	8.2	8.3	5	5	822096	817793
03	Fille	Moderate	07.50	9.0	Midule	4.5	0.3	84	28.3	20.3	8.1	3 3	31.2	31.2	83.0	02.0	5.4		8.1	0.3	4	5	822096	017793
					Bottom	8.0	0.4	66	28.3	28.3	8.1		31.3	31.3	85.1 85.9	85.5	5.6	5.6	9.0		5			
					Bollom	8.0	0.3	68	28.3	20.5	8.1	3.1	31.2	51.5	85.9	05.5	5.6	5.0	9.1		6			
					Surface	1.0	0.3	208	27.9	27.9	8.2 8.2	8.2 2	29.3	29.3	86.4 86.3	86.4	5.8		2.4		6			
					Sunace	1.0	0.4	209	27.8	27.9	8.2	5.2 2	29.3	29.3	86.3	00.4	5.8	5.6	2.6		7			
IM1	Cloudy	Moderate	07:59	6.2	Middle	3.1	0.4	179	27.5	27.5	8.2		29.8	29.8	80.2	80.3	5.4	5.0	3.6	5.5	6	6	818342	806440
IIVII	Cloudy	Moderate	07.55	0.2	Middle	3.1	0.4	182	27.5	27.5	8.2	2 2	29.8	29.0	80.3	00.5	5.4		3.6	5.5	5	0	010342	000440
					Bottom	5.2	0.4	214	27.5	27.5	8.3		30.3	30.3	82.8	82.9	5.5	5.5	10.7		4			
					Dottoin	5.2	0.4	219	27.5	21.5	8.3	3.5	30.3	50.5	83.0	02.3	5.5	5.5	10.2		5			
					Surface	1.0	0.4	189	28.0	28.0	8.2 8.2	8.2 2	29.2	29.3	84.7 84.3	84.5	5.6		2.3		4			
					Ounace	1.0	0.4	189	28.0	20.0	8.2	2 2	29.3	23.5	84.3	04.5	5.6	5.5	2.3		5			
IM2	Cloudy	Moderate	08:04	6.8	Middle	3.4	0.4	182	27.6	27.6	8.2		29.7	29.7	81.2	81.2	5.4	5.5	3.0	6.4	4	4	819171	806223
11VIZ	Cloudy	Woderate	00.04	0.0	Wilddie	3.4	0.4	179	27.6	27.0	8.2	2 2	29.7	23.1	81.1	01.2	5.4		3.0	0.4	4	-	013171	000225
					Bottom	5.8	0.4	212	27.5	27.5	8.2		30.3	30.3	80.0 80.2	80.1	5.3	5.4	13.7		3			
					Dottom	5.8	0.4	209	27.5	21.5	8.2	3.2	30.3	50.5		00.1	5.4	5.4	13.9		3			
					Surface	1.0	0.3	213	28.4	28.4	8.2	B.2 2	25.5	25.5	83.6 83.5	83.6	5.6		4.1		6			
					Guilage	1.0	0.4	205	28.4	20.4	8.2	2	25.6	20.0	83.5	00.0	5.6	5.6	4.5		5			
IM7	Cloudy	Moderate	08:27	7.7	Middle	3.9	0.3	200	28.2	28.2	8.2		26.9	26.9	82.6	82.6	5.6	5.0	8.9	8.5	4	5	821350	806824
11117	Cioduy	wooderate	00.27	1.1	ivildule	3.9	0.3	197	28.2	20.2	8.2	2	26.9	20.9	82.6	02.0	5.6		9.3	0.5	5	5	021330	000024
					Bottom	6.7	0.3	200	28.1	28.1	8.2		27.2	27.2	82.7 82.8	82.8	5.6	5.6	12.1]	4			
					Dollom	6.7	0.4	197	28.1	20.1	8.2	2	27.2	21.2	82.8	02.0	5.6	5.0	12.2	1	4			

DA: Depth-Averaged

Calm: Small or no wave; Moderate: Between calm and rough; Rough : White capped or rougher

Water Quality Monitoring Results on 04 October 22 during Mid-Ebb Tide

Vater Qual	lity Monite	oring Resu	lts on		04 October 22	during Mid-	Ebb Tide	e																
Monitoring	Weather	Sea	Sampling	Water	Sampling Dep	th (m)	Current Speed	Current	Water Te	emperature (°C)		pН	Salin	nity (ppt)		aturation (%)	Dissol Oxyg		Turbidity	(NTU)	Suspende (mg/		Coordinate HK Grid	Coordinate HK Grid
Station	Condition	Condition	Time	Depth (m)	Sampling Dep		(m/s)	Direction	Value	Average	Value	Average	Value	Average	Value	Average	Value	DA	Value	DA	Value	DA	(Northing)	(Easting)
					Surface	1.0	0.4	128	28.9	28.9	8.1	8.1	27.0	27.1	92.7	92.8	6.2		1.3		4			
					Gunace	1.0	0.4	129	28.9	20:5	8.1	0.1	27.1	27.1	92.8	52.0	6.2	6.2	1.4		4			
IM10	Fine	Moderate	08:56	8.2	Middle	4.1	0.5	112	28.9	28.9	8.1	8.1	27.4	27.4	93.7	94.0	6.2	0.2	2.5	2.5	4	5	822230	809819
						4.1	0.4	116	28.9		8.1		27.4		94.3		6.3		2.5		5	-		
					Bottom	7.2	0.5	109	28.9	28.9	8.1	8.1	27.4	27.4	95.3 97.2	96.3	6.3	6.4	3.8		6			
						7.2	0.4	110	28.9		8.1		27.4				6.4		3.8		5			
					Surface	1.0 1.0	0.4	103 107	28.9 28.9	28.9	8.0 8.1	8.0	26.4 26.4	26.4	90.3 90.2	90.3	6.0 6.0		2.7 2.7		2			
						4.0	0.4	92	28.9		8.1		28.9		90.2 90.6		6.0	6.0	4.0		4			
IM11	Fine	Moderate	08:49	8.0	Middle	4.0	0.4	92	28.7	28.7	8.1	8.1	20.9	29.0	90.0	90.8	6.0		4.0	3.9	4 4	4	821506	810564
						7.0	0.4	108	28.7		8.1		29.0		91.0		6.4		4.0 5.1		5			
					Bottom	7.0	0.4	100	28.7	28.7	8.1	8.1	29.0	29.1	94.0	93.5	6.2	6.2	5.1		5			
						1.0	0.4	98	28.8		8.1		28.6		92.2		6.1		1.0		3			
					Surface	1.0	0.5	101	28.8	28.8	8.1	8.1	28.7	28.7	92.3	92.3	6.1		1.0		3			
						3.8	0.5	116	28.6		8.1		29.2		93.1		6.1	6.1	1.7		4			
IM12	Fine	Moderate	08:43	7.6	Middle	3.8	0.5	119	28.6	28.6	8.1	8.1	29.3	29.3	93.4	93.3	6.2		1.6	1.9	4	4	821152	811531
					5.4	6.6	0.5	125	28.6		8.1		29.4		94.5		6.2		3.0		4			
					Bottom	6.6	0.5	130	28.6	28.6	8.1	8.1	29.4	29.4	95.2	94.9	6.3	6.3	2.9		5			
					0	1.0	0.0	62	28.6	00.0	8.1	0.4	29.6	00.0	90.0	00.4	5.9		7.3		5			
					Surface	1.0	0.1	65	28.6	28.6	8.1	8.1	29.6	29.6	90.1	90.1	5.9	5.9	7.3	1	5			
SR1A	Fine	Moderate	08:22	5.2	Middle	2.6	0.0	59	-	_		_	-	_	-	_	-	5.9	-	7.7	-	4	819981	812662
SKIA	Fille	woderate	00.22	5.2	Widdle	2.6	0.1	63	-	-		-	-	-	-	-	-		-	1.1	-	4	019901	012002
					Bottom	4.2	0.1	58	28.6	28.6	8.1	8.1	29.7	29.7	91.4	92.8	6.0	6.1	8.1		4			
					Bettom	4.2	0.1	58	28.5	20:0	8.1	0.1	29.7	20.1	94.2	02.0	6.2	0.1	8.2		3			
					Surface	1.0	0.5	35	28.4	28.4	8.3	8.3	30.0	30.0	90.2	90.4	5.9		3.4		4			
						1.0	0.5	30	28.4		8.3		30.1		90.5		6.0	6.0	3.5		4			
SR2	Fine	Moderate	08:11	5.8	Middle	-	0.5	55	-	-	-	-	-	-	-		-		-	4.2	-	4	821484	814151
						-	0.5	60	-		-		-		-		-		-		-			
					Bottom	4.8	0.5	26	28.4	28.4	8.3	8.3	30.2	30.2	93.1 94.7	93.9	6.1	6.2	5.0		3			
						4.8	0.5	30	28.4		8.3		30.2				6.2		4.9		3			
					Surface	1.0	0.6	177	28.4	28.4	8.2 8.2	8.2	25.3 25.4	25.4	83.1 82.9	83.0	5.6		2.7		4			
						1.0 4.3	0.5	175 151	28.4 28.1		8.2		25.4				5.6 5.4	5.5	2.6 4.8		4			
SR3	Cloudy	Moderate	08:35	8.5	Middle	4.3	0.6	151	28.1	28.1	8.2	8.2	27.3	27.3	79.6 79.7	79.7	5.4		4.8	4.4	3	3	822161	807582
						7.5	0.6	185	28.0		8.2		27.6		80.7		5.4		4.9 5.7		2			
					Bottom	7.5	0.6	183	28.0	28.0	8.2	8.2	27.0	27.7	81.0	80.9	5.4	5.4	5.8		3			
						1.0	0.0	35	27.8		8.1		28.7		80.7		5.4		6.4		4			
					Surface	1.0	0.0	30	27.8	27.8	8.1	8.1	28.7	28.7	80.8	80.8	5.4		6.3		3			
						4.2	0.0	48	27.6		8.1		29.2				5.3	5.4	8.8		4			
SR4A	Cloudy	Moderate	07:23	8.4	Middle	4.2	0.0	54	27.6	27.6	8.1	8.1	29.2	29.2	79.0 79.0	79.0	5.3		9.0	8.7	4	4	817174	807794
					5.4	7.4	0.0	52	27.6	07.0	8.1		29.3		79.4	70.5	5.0		10.7		5			
					Bottom	7.4	0.0	55	27.6	27.6	8.1	8.1	29.4	29.3	79.5	79.5	5.3	5.3	11.0	1	4			
					Surface	1.0	-	-	29.0	29.0	8.1	0.1	29.2	29.2	95.8	05.9	6.3		5.4		4			
					Surface	1.0	-	-	28.9	29.0	8.1	8.1	29.2	29.2	95.8	95.8	6.3	6.2	5.3	1	4			
SR8	Fine	Moderate	08:38	4.2	Middle	-	-	-	-	_	-	_	-		-		-	6.3	-	5.7	-	4	820371	811626
300	FILLE	wouerate	00.30	4.2	IVIIQUIE	-	-	-	-	-	-		-		-		-		-	5.7	-	4	020371	011020
					Bottom	3.2	-	-	28.8	28.8	8.2	8.2	29.3	29.2	97.0	97.8	6.4	6.5	6.0]	4			
					Bollom	3.2	-	-	28.8	20.0	8.1	0.2	29.2	23.2	98.5	57.0	6.5	0.0	6.1		3			1

DA: Depth-Averaged

Water Quality Monitoring Results on 04 October 22 during Mid-Flood Tide

Water Qual	ity Monit	oring Resu	lts on		04 October 22	during Mid-	Flood Ti	de																
Monitoring	Weather	Sea	Sampling	Water	Sampling De	nth (m)	Current Speed	Current	Water Te	emperature (°C)	р	н	Salin	iity (ppt)		aturation (%)	Disso Oxy		Turbidity	(NTU)	Suspende (mg/		Coordinate HK Grid	Coordinate HK Grid
Station	Condition	Condition	Time	Depth (m)	Sampling De	Pur (III)	(m/s)	Direction	Value	Average	Value	Average	Value	Average	Value	Average	Value	DA	Value	DA	Value	DA	(Northing)	(Easting)
					Surface	1.0	0.1	49	28.0	28.0	8.2	8.2	27.7	27.8	84.4	84.2	5.7		11.4		6			
					Sunace	1.0	0.1	55	28.0	20.0	8.2	0.2	27.8	27.0	84.0	04.2	5.6	5.5	11.5		5			
C1	Rainy	Moderate	19:30	8.2	Middle	4.1	0.1	49	27.6	27.6	8.2	8.2	29.4	29.4	81.3	81.3	5.4	5.5	11.0	11.8	5	5	815635	804239
CI	танту	woderate	19.50	0.2	WILCOLE	4.1	0.1	45	27.6	27.0	8.2	0.2	29.4	29.4	81.3	01.5	5.4		11.8	11.0	6	5	013033	004239
					Bottom	7.2	0.1	23	27.6	27.6	8.2	8.2	29.7	29.7	81.4 81.6	81.5	5.4	5.5	12.8		5			
					Bollom	7.2	0.1	27	27.6	27.0	8.2	0.2	29.7	29.7	81.6	01.5	5.5	5.5	12.4		5			
					Surface	1.0	0.2	335	28.4	28.4	8.2	8.2	23.8	23.8	80.2 80.1	80.2	5.5		4.5		5			
					Gunace	1.0	0.2	342	28.4	20.4	8.2	0.2	23.8	20.0		00.2	5.5	5.3	4.5		4			
C2	Rainy	Moderate	18:38	11.5	Middle	5.8	0.2	355	28.1	28.1	8.2	8.2	27.5	27.6	75.0 74.7	74.9	5.0 5.0	0.0	12.7	9.8	4	5	825691	806963
02	i tairiy	moderate	10.00			5.8	0.1	358	28.1	2011	8.2	0.2	27.6	21.0					12.9	0.0	5	0	020001	000000
					Bottom	10.5	0.1	314	28.1	28.1	8.2	8.2	27.6	27.5	73.4	73.4	4.9	4.9	12.0	_	5			
						10.5	0.2	317	28.1	-	8.2	-	27.5	-	73.3	-	4.9	-	12.4		6			
					Surface	1.0	0.0	88	28.7	28.7	8.1	8.1	30.3	30.4	84.7 84.3	84.5	5.5		4.1	-	5			
						1.0	0.1	94	28.7		8.1		30.4				5.5	5.5	4.2	_	5			
C3	Fine	Moderate	19:55	9.6	Middle	4.8 4.8	0.1	89 94	28.7 28.8	28.8	8.1 8.1	8.1	30.6 30.7	30.7	84.0 84.3	84.2	5.5 5.5	-	5.2 5.1	5.1	4 5	5	822128	817780
						8.6	0.1	94 84	28.8		8.1		30.7				5.6		6.0	-	4			
					Bottom	8.6	0.1	80	28.8	28.8	8.1	8.1	30.7	30.7	86.3 87.6	87.0	5.7	5.7	6.1	-	4			
						1.0	0.1	21	27.8		8.2		29.5				5.4		11.2		6			
					Surface	1.0	0.1	25	27.8	27.8	8.2	8.2	29.5	29.5	80.5 80.5	80.5	5.4		11.8	-	5			
	D .	•• • •	10.17			3.2	0.1	12	27.6	07.0	8.2		29.8		80.5		5.4	5.4	11.1		<i>r</i>	-		
IM1	Rainy	Moderate	19:17	6.3	Middle	3.2	0.1	15	27.6	27.6	8.2	8.2	29.9	29.8	80.5	80.5	5.4		11.3	11.8	4	5	818362	806480
					Bottom	5.3	0.1	43	27.6	27.6	8.2	8.2	30.2	30.2	81.7	82.0	5.4	5.5	12.8		4			
					Bollom	5.3	0.1	37	27.6	27.0	8.2	0.2	30.2	30.2	81.7 82.2	82.0	5.5	5.5	12.6		4			
					Surface	1.0	0.1	13	28.4	28.4	8.3	8.3	28.9	28.9	89.1	89.1	5.9		4.7		5			
					Gunace	1.0	0.1	10	28.4	20.4	8.3	0.5	28.9	20.3	89.1	03.1	5.9	5.7	4.8		6			
IM2	Rainy	Moderate	19:12	6.6	Middle	3.3	0.1	24	27.6	27.6	8.3	8.3	30.0	30.1	81.3	81.3	5.4	0.7	3.8	5.3	4	5	819177	806249
	i tairiy	moderate		0.0		3.3	0.1	21	27.6	2.1.0	8.3	0.0	30.1	00.1	81.2	01.0	5.4		3.7	0.0	4	0	010111	000210
					Bottom	5.6	0.1	352	27.5	27.5	8.3	8.3	30.3	30.3	81.9 82.4	82.2	5.5	5.5	7.7		4			
						5.6	0.1	348	27.5	-	8.3		30.3			-	5.5		7.0		4			
					Surface	1.0	0.1	47	28.3	28.3	8.1	8.1	26.1	26.1	83.4 83.5	83.5	5.6		4.6	4	5			
						1.0	0.1	50	28.3		8.1		26.1				5.6	5.7	4.9	4	5			
IM7	Rainy	Moderate	18:55	7.5	Middle	3.8 3.8	0.1	55 53	28.3 28.3	28.3	8.1 8.1	8.1	26.4 26.4	26.4	84.4 84.6	84.5	5.7 5.7		7.8 8.3	7.9	5	5	821349	806816
						6.5	0.2	43	28.3				26.4						10.8	-	4			
					Bottom	6.5	0.2	43	28.3	28.3	8.1 8.1	8.1	26.4	26.4	87.1 87.5	87.3	5.9 5.9	5.9	10.8	4	4			
						0.0	U. I	31	20.3	L	0.1		20.4		01.0		0.9		11.1		4			

DA: Depth-Averaged

Water Quality Monitoring Water Quality Monitoring Results on 04 October 22 during Mid-Flood Tide

Water Qual	ity Monit	oring Resu	Its on		04 October 22	during Mid-	Flood Ti	de															
Monitoring	Weather	Sea	Sampling	Water	Sampling Dep	th (m)	Current Speed	Current	Water Te	emperature (°C)	рН	Sa	linity (ppt)	DO S	Saturation (%)	Dissol Oxyg		Turbidity	(NTU)	Suspende (mg/		Coordinate HK Grid	Coordinate HK Grid
Station	Condition	Condition	Time	Depth (m)	Camping Dep	ui (iii)	(m/s)	Direction	Value	Average	Value Averag	je Valu	ie Average	Value	Average	Value	DA	Value	DA	Value	DA	(Northing)	(Easting)
					Surface	1.0	0.1	307	29.0	29.0	8.0 8.0	26.9		91.1	91.2	6.0		1.4		6			
					Canado	1.0	0.2	313	29.0	20:0	8.0	27.0	0	91.3	02	6.0	6.1	1.4		5			
IM10	Fine	Moderate	18:41	8.4	Middle	4.2	0.1	297	29.0	29.0	8.0 8.0	27.2		91.8	91.9	6.1	-	2.6	2.6	5	5	822247	809823
						4.2	0.2	293	29.0		8.0	27.2	2	91.9		6.1		2.6		5 5			
					Bottom	7.4	0.2	293 289	29.0 29.0	29.0	8.0 8.0	27.2	2 27.1	92.4 92.6	92.5	6.1 6.1	6.1	3.6 3.7		5			
						1.0	0.1	209	29.0		8.2	24.9	0			6.2		1.0		5			
					Surface	1.0	0.2	274	29.0	29.0	8.2 8.2	25.0		92.0 91.8	91.9	6.2		1.1		4			
	-		40.00			4.0	0.2	278	28.9		0.2	28.2	2	92.2		6.1	6.2	2.3		5	-		
IM11	Fine	Moderate	19:00	8.0	Middle	4.0	0.2	280	28.8	28.9	8.2 8.2	28.4		92.6	92.4	6.1		2.3	2.0	4	5	821510	810540
					Dettern	7.0	0.1	269	28.8	28.9	8.2 8.2	28.7	7	94.5	95.2	6.2	6.3	2.8		5			
					Bottom	7.0	0.1	264	29.0	28.9	8.2 8.2	27.9	28.3 9	95.8	95.2	6.3	0.3	2.8		6			
					Surface	1.0	0.2	286	28.8	28.8	8.1 8.1	28.6		89.4	89.4	5.9		6.2		4			
					Sunace	1.0	0.2	287	28.8	20.0	8.1	28.7	1	89.4	09.4	5.9	5.9	6.3		4			
IM12	Fine	Moderate	19:05	7.4	Middle	3.7	0.2	271	28.9	28.9	8.2 8.2	29.1		89.4	89.4	5.9	0.0	7.1	7.1	5	5	821156	811503
10112	1 110	Moderate	10.00	7.4	Wilddie	3.7	0.3	271	28.9	20.0	8.2	29.2	2	89.4	00.4	5.9		7.2		4	0	021100	011000
					Bottom	6.4	0.2	268	29.4	29.5	8.2 8.2	29.0		90.9 91.3	91.1	5.9	5.9	8.0		5			
						6.4	0.2	262	29.5		8.2	28.9	9			5.9		8.1		5			
					Surface	1.0	0.1	261	28.8	28.8	8.1 8.1	29.6		87.2	87.2	5.7		2.2		4			
						1.0	0.0	260	28.8		8.1	29.6	0	87.2		5.7	5.7	2.2		4			
SR1A	Fine	Moderate	19:24	5.2	Middle	2.6 2.6	0.0	254 250	-	-		-		-		-		-	2.7	-	5	819977	812662
						4.2	0.0	250	28.9		-	29.6	•			- 5.7		3.2		6			
					Bottom	4.2	0.0	249	28.9	28.9	8.1 8.1	29.5		87.1 90.5	88.8	5.9	5.8	3.2		5			
			1			1.0	0.0	207	28.3		0.1	30.1	1	91.1		6.0		4.7		4			
					Surface	1.0	0.0	200	28.2	28.3	8.1 8.1	30.3	30.2	91.0	91.1	6.0		4.7		4			
	_					-	0.1	183	-		-	-		-		-	6.0	-		-			
SR2	Fine	Moderate	19:35	5.8	Middle	-	0.0	184	-	-	-	-		-	-	-		-	5.1	-	4	821448	814150
					Dellar	4.8	0.1	200	28.0	00.0	8.1	31.0	0 04.0	93.7	95.0	6.2	0.0	5.4		4			
					Bottom	4.8	0.1	202	28.0	28.0	8.1 8.1	31.0	31.0	93.7 96.2	95.0	6.4	6.3	5.5		5			
					Surface	1.0	0.1	10	28.4	28.5	8.1 8.1	25.1		84.3	84.4	5.7		2.6		4			
					Sunace	1.0	0.2	12	28.5	20.5	8.1	25.0	0	84.4	04.4	5.7	5.6	2.6		4			
SR3	Rainy	Moderate	18:50	8.1	Middle	4.1	0.2	9	28.1	28.1	8.1 8.1	27.2		80.2	80.3	5.4	0.0	4.9	5.3	4	4	822143	807571
0110	. comy	modeluie	10.00	0.11	maalo	4.1	0.2	2	28.1	2011	8.1	27.2	2	80.4	00.0	5.4		5.3	0.0	4		022110	001011
					Bottom	7.1	0.2	16	28.1	28.1	8.1 8.1	27.3		81.9	82.0	5.5	5.5	7.8		4			
						7.1	0.2	15	28.1	_	8.1	27.3	3	82.0		5.5		8.9		4			
					Surface	1.0	0.0	81	28.2	28.2	8.5 8.5	28.9	28.9	81.8	81.9	5.4		10.7		4			
						1.0 4.4	0.1	74	28.2					81.9		5.4	5.5	10.5		4			
SR4A	Rainy	Moderate	19:46	8.8	Middle	4.4	0.0	84 86	28.2 28.2	28.2	8.5 8.5	28.9		82.1 82.2	82.2	5.5 5.5		8.7 8.6	10.0	5	5	817181	807802
						7.8	0.0	63	28.2		0 5		0			5.0		10.7		6			
					Bottom	7.8	0.0	65	28.2	28.2	8.5 8.5	28.9		83.8 84.3	84.1	5.6	5.6	10.7		5			
						1.0	-	-	20.2		9.1	28.8	0	94.3		6.2		7.1		4			
					Surface	1.0	-	-	29.4	29.4	8.2 8.1	28.7		94.5	94.4	6.2		7.1	1	4			
000						-	-	-	-		-	-		-		-	6.2	-		-			
SR8	Fine	Moderate	19:10	5.0	Middle	-	-	-	-	-		-		-	-	-		-	7.6	-	4	820404	811617
					Dettern	4.0	-	-	29.0	20.4	8.1 0.4	27.5	5 07 0	96.3	00.0	6.4	C 4	8.0	1	4			
					Bottom	4.0	-	-	29.1	29.1	8.1 8.1	27.0		97.5	96.9	6.4	6.4	8.1	1	4			
						1.0						21.0	- 1	1 07.0		V. T		0.1					

DA: Depth-Averaged

Water Quality Monitoring Water Quality Monitoring Results on

n 06 October 22 during Mid-Ebb Tide

Water Qua	ity wonit	bring Resu	its on		06 October 22	during Mid-																		
Monitoring	Weather	Sea	Sampling	Water	Sampling Dept	h (m)	Current Speed	Current	Water Te	emperature (°C)		рН	Salir	ity (ppt)		aturation (%)	Disso Oxy	olved ⁄gen	Turbidity	(NTU)	Suspende (mg/		Coordinate HK Grid	Coordinate HK Grid
Station	Condition	Condition	Time	Depth (m)	Sampling Dept		(m/s)	Direction	Value	Average	Value	Average	Value	Average	Value	Average	Value	DA	Value	DA	Value	DA	(Northing)	(Easting)
					Surface	1.0	0.5	215	28.1	28.1	8.2	8.2	29.0	29.0	87.1	87.1	5.8		3.2		4			
					Sunace	1.0	0.5	209	28.1	20.1	8.2	0.2	29.0	29.0	87.1	07.1	5.8	5.8	3.3		5			
C1	Cloudy	Moderate	10:08	8.7	Middle	4.4	0.5	218	28.0	28.0	8.2	8.2	30.1	30.1	86.7	86.8	5.7	5.0	12.6	9.8	3	4	815602	804238
CI	Cibudy	Wouerate	10.00	0.7	Midule	4.4	0.5	225	28.0	20.0	8.2	0.2	30.1	50.1	86.8	00.0	5.8		12.3	9.0	4	4	013002	004230
					Bottom	7.7	0.5	188	28.0	28.0	8.2	8.2	30.0	30.0	87.9 88.0	88.0	5.8	5.8	13.3		3			
					Dottom	7.7	0.5	180	28.0	20.0	8.2	0.2	30.0	50.0		00.0	5.8	5.0	13.9		4			
					Surface	1.0	0.6	179	28.4	28.4	8.1	8.1	26.2	26.2	82.8 82.5	82.7	5.6		5.3		3			
					Gunace	1.0	0.7	176	28.4	20.4	8.1	0.1	26.3	20.2	82.5	02.7	5.6	5.6	6.0		4			
C2	Cloudy	Moderate	11:22	10.9	Middle	5.5	0.6	171	28.2	28.2	8.1	8.1	26.5	26.5	81.1	81.0	5.5	5.0	12.6	10.3	3	4	825669	806938
02	Cloudy	woderate	11.22	10.5	Middle	5.5	0.5	176	28.2	20.2	8.1	0.1	26.5	20.5	80.9	01.0	5.5		12.5	10.5	4	-	023003	000330
					Bottom	9.9	0.6	167	28.2	28.2	8.0	8.0	28.1	28.1	72.9 73.2	73.1	4.9	4.9	12.7		4			
					Bottom	9.9	0.7	173	28.2	20.2	8.0	0.0	28.1	20.1		75.1	4.9	4.5	12.7		5			
					Surface	1.0	0.4	64	28.4	28.4	7.9	7.9	32.2	32.3	77.1	77.1	5.0		2.7		4			
					Guilace	1.0	0.3	61	28.3	20.4	7.9	1.5	32.3	52.5	77.0	77.1	5.0	5.0	2.8		5			
C3	Fine	Moderate	09:39	9.6	Middle	4.8	0.3	74	28.3	28.3	7.9	7.9	32.7	32.7	77.5 77.7	77.6	5.0	5.0	3.9	3.6	4	4	822116	817794
00	1 1110	Woderate	03.55	5.0	Middle	4.8	0.2	72	28.3	20.5	7.9	1.5	32.7	52.7		11.0	5.0		3.9	5.0	4	-	022110	017734
					Bottom	8.6	0.4	60	28.3	28.3	7.8	7.8	32.7	32.7	79.0 79.4	79.2	5.1	5.2	4.2		3			
					Bottom	8.6	0.3	56	28.3	20.5	7.8	7.0	32.7	52.7		13.2	5.2	5.2	4.2		4			
					Surface	1.0	0.3	181	28.1	28.1	8.2	8.2	29.3	29.3	85.0 84.9	85.0	5.7		4.6		4			
					Gundee	1.0	0.3	184	28.1	20.1	8.2	0.2	29.3	20.0		00.0	5.6	5.6	4.7		5			
IM1	Cloudy	Moderate	10:27	6.5	Middle	3.3	0.3	192	28.0	28.0	8.2	8.2	29.5	29.5	84.3	84.3	5.6	0.0	5.8	6.0	4	4	818331	806437
	cicady	modorato	10.21	0.0	middio	3.3	0.4	188	28.0	20.0	8.2	0.2	29.6	20.0	84.2	00	5.6		5.4	0.0	4	·	010001	000101
					Bottom	5.5	0.4	173	28.0	28.0	8.2	8.2	29.6	29.6	84.8 84.9	84.9	5.6	5.6	7.6		4			
					Bottom	5.5	0.4	175	28.0	20.0	8.2	0.2	29.6	20.0		01.0	5.6	0.0	7.7		4			
					Surface	1.0	0.4	200	28.1	28.1	8.1	8.1	29.2	29.2	84.6 84.6	84.6	5.6		4.0		2			
						1.0	0.4	198	28.1		8.1		29.2				5.6	5.6	4.1		3			
IM2	Cloudy	Moderate	10:32	6.7	Middle	3.4	0.4	207	28.0	28.0	8.1	8.1	29.3	29.3	84.1	84.0	5.6	0.0	5.5	5.5	3	3	819176	806238
	,			••••		3.4	0.4	206	28.0		8.1		29.4		83.9	••	5.6		5.7		4	-		
					Bottom	5.7	0.4	222	28.0	28.0	8.1	8.1	29.4	29.4	84.4 84.5	84.5	5.6	5.6	7.0		4			
						5.7	0.4	218	28.0		8.1		29.4			••	5.6		7.1		4			
					Surface	1.0	0.3	210	28.2	28.2	8.1	8.1	26.7	26.7	87.2	87.2	5.9		2.2	_	6			
						1.0	0.3	212	28.2		8.1		26.7		87.1		5.9	5.7	2.2	_	6			
IM7	Cloudy	Moderate	10:54	8.5	Middle	4.3	0.3	226	28.0	28.0	8.2	8.2	26.9	27.0	82.1	81.8	5.5	-	4.2	5.8	5	5	821328	806828
						4.3	0.3	227	28.0		8.2		27.0		81.4		5.5		6.2		4	-		
					Bottom	7.5	0.3	188	27.9	27.9	8.2	8.2	29.0	29.0	81.6	81.7	5.4	5.5	9.8	_	4		1	1
						7.5	0.3	192	27.9		8.2		29.0		81.7		5.5		9.9		4			

DA: Depth-Averaged

Calm: Small or no wave; Moderate: Between calm and rough; Rough : White capped or rougher

Water Quality Monitoring Water Quality Monitoring Results on

06 October 22 during Mid-Ebb Tide

Water Qual	ity Monit	oring Resu	lts on		06 October 22	during Mid-	Ebb Tide	÷																
Monitoring	Weather	Sea	Sampling	Water	Complian Do		Current Speed	Current	Water Te	emperature (°C)		pН	Salin	nity (ppt)		aturation (%)	Disso Oxy		Turbidity	(NTU)	Suspende (mg/		Coordinate	Coordinate
Station	Condition	Condition	Time	Depth (m)	Sampling De	otn (m)	(m/s)	Direction	Value	Average	Value	Average	Value	Average	Value	Average	Value	DA	Value	DA	Value	DA	HK Grid (Northing)	HK Grid (Easting)
					Surface	1.0	0.5	117	28.5	28.5	8.0	8.0	30.6	30.6	84.1	84.1	5.5		5.0		5			
					Sunace	1.0	0.5	114	28.5	20.5	8.0	0.0	30.7	50.0	84.0	04.1	5.5	5.5	5.1		4			
IM10	Fine	Moderate	10:55	8.6	Middle	4.3	0.4	133	28.4	28.4	8.0	8.0	30.8	30.8	84.0	84.2	5.5	0.0	6.3	6.4	4	4	822256	809845
	1	moderate	10.00	0.0		4.3	0.4	131	28.4	2011	8.0	0.0	30.8	00.0	84.3	02	5.5		6.2	0.1	5		022200	000010
					Bottom	7.6	0.5	108	28.4	28.4	8.0	8.0	30.8	30.7	85.5	85.8	5.6	5.7	7.9		4			
						7.6	0.5	107	28.4		8.0		30.7		86.1		5.7		7.9		4			
					Surface	1.0	0.4	103	28.5 28.5	28.5	8.0 8.0	8.0	30.2 30.3	30.2	85.5 85.4	85.5	5.6 5.6		4.8 4.7	-	4			
						4.0	0.4	110 109	28.5				30.3 30.4		85.4 85.4		5.6 5.6	5.6	4.7 5.4	-	4			
IM11	Fine	Moderate	10:47	8.0	Middle	4.0	0.5	109	28.5	28.5	8.0 8.0	8.0	30.4	30.4	85.4 85.6	85.5	5.6		5.5	5.4	4	4	821497	810552
						7.0	0.5	78	28.4		8.0		30.4		85.6		5.6		5.5 6.1	-	4			
					Bottom	7.0	0.5	73	28.3	28.3	8.0	8.0	30.5	30.5	87.5	87.2	5.8	5.8	6.2		4			
						1.0	0.5	106	28.5		8.0		30.3		83.7		5.5		5.1		4			
					Surface	1.0	0.5	100	28.5	28.5	8.0	8.0	30.4	30.4	83.5	83.6	5.5		5.1	-	5			
						3.8	0.5	116	28.4		8.0		30.6		83.7		5.5	5.5	6.7	-	5			
IM12	Fine	Moderate	10:40	7.6	Middle	3.8	0.5	121	28.3	28.4	8.0	8.0	30.7	30.7	84.0	83.9	5.5		6.7	6.5	4	5	821185	811505
					_	6.6	0.6	105	28.3		8.0		30.7		86.1		5.7		7.8		6			
					Bottom	6.6	0.6	98	28.2	28.3	7.9	7.9	30.7	30.7	87.2	86.7	5.7	5.7	7.9		5			
					<u> </u>	1.0	0.0	72	28.3		7.9		30.9		84.6		5.6		4.4		4			
					Surface	1.0	0.1	72	28.3	28.3	7.9	7.9	30.9	30.9	85.1	84.9	5.6	5.6	4.4		4			
SR1A	Fine	Moderate	10:17	5.0	Middle	2.5	0.0	55	-		-		-		-		-	5.6	-	4.9	-	4	819973	812656
SKIA	Fille	wouerate	10.17	5.0	Middle	2.5	0.0	60	-	-	-	1 -	-	-	-	-	-		-	4.9	-	4	019973	012030
					Bottom	4.0	0.0	85	28.1	28.1	7.9	7.9	31.0	31.0	87.6	87.9	5.8	5.8	5.3		3			
					Bottom	4.0	0.0	90	28.0	20.1	7.9	1.5	31.0	51.0	88.1	07.3	5.8	5.0	5.3		3			
					Surface	1.0	0.5	45	28.3	28.3	7.9	7.9	31.0	31.0	82.0	81.9	5.4		4.1		5			
					Canado	1.0	0.4	48	28.3	2010	7.9		31.1	01.0	81.7	01.0	5.4	5.4	4.2		4			
SR2	Fine	Moderate	10:03	4.8	Middle	-	0.6	48	-	_	-	-	-	-	-	-	-	0	-	5.1	-	5	821459	814167
						-	0.6	50	-		-		-		-		-		-		-	-		
					Bottom	3.8	0.5	47	28.1	28.1	7.9	7.8	31.5	31.4	83.4	84.5	5.5	5.6	6.0		4			
						3.8	0.5	46	28.0		7.8		31.3		85.5		5.6		6.0		5			
					Surface	1.0	0.5	175	28.3	28.3	8.1	8.1	26.9	26.9	87.7	87.7	5.9		2.5	-	5			
						1.0	0.5	176	28.3		8.1		26.9		87.6		5.9	5.8	2.6	-	5			
SR3	Cloudy	Moderate	11:01	8.7	Middle	4.4	0.6	164	28.1	28.1	8.1	8.1	27.2	27.2	85.1 84.7	84.9	5.7		3.5 3.7	6.2	5 4	4	822151	807576
						4.4	0.6	167 150	28.1 27.9		8.1 8.1		27.3 28.3		84.7 80.4		5.7 5.4		3.7		3			
					Bottom	7.7	0.6	150	27.9	27.9	8.1	8.1	28.3	28.3	79.9	80.2	5.4 5.4	5.4	12.8	-	3			
						1.0	0.0	84	27.9		8.2		28.3				5.6		7.8		3			
					Surface	1.0	0.0	79	28.0	28.0	8.2	8.2	29.3	29.3	83.9 83.8	83.9	5.6		7.8		3			
						4.5	0.0	84	28.0		8.2		29.3		83.5		5.6	5.6	7.8	-	4			
SR4A	Cloudy	Moderate	09:52	9.0	Middle	4.5	0.1	82	28.0	28.0	8.2	8.2	29.3	29.3	83.5	83.5	5.6		7.8	8.4	4	4	817176	807788
						8.0	0.1	68	28.0		8.2		29.3		82.8		5.5		9.6		4			
					Bottom	8.0	0.1	73	28.0	28.0	8.2	8.2	29.3	29.3	82.8	82.8	5.5	5.5	9.7	1	5			
					a <i>i</i>	1.0	-	-	28.7	00 7	8.0		30.7	00 -	83.7	00.0	5.5		6.1		4			
					Surface	1.0	-	-	28.6	28.7	8.0	8.0	28.4	29.5	83.5	83.6	5.7		6.1	1	5			
000	F ¹ · · ·	Madanat	10.05	4.0	M data	-	-	-	-		-	1	-	1	-		-	5.6	-	-	-		000007	044000
SR8	Fine	Moderate	10:35	4.2	Middle	-	-	-	-	-	-	1 -	-	1 -	-	1 -	-		-	7.0	-	4	820394	811638
					Bottom	3.2	-	-	28.4	28.4	7.9	7.0	30.8	20.0	85.1	95.7	5.6	E 7	7.9		4			
					Bottom	3.2	-	-	28.4	28.4	7.9	7.9	30.8	30.8	86.3	85.7	5.7	5.7	7.8	1	3			
			1			0.2	-	-	20.7		1.3	1	00.0	1	00.3	1	5.7		1.0	1	5			

Water Quality Monitoring

Water Quality Monitoring Results on 06 October 22 during Mid-Flood Tide

Water Qual	ity Monito	oring Resu	its on		06 October 22	during Mid-	Flood I I	de																
Monitoring	Weather	Sea	Sampling	Water	Sampling De	oth (m)	Current Speed	Current	Water Te	emperature (°C)		pН	Salir	nity (ppt)		Saturation (%)	Disso Oxy		Turbidity	(NTU)	Suspende (mg/		Coordinate HK Grid	Coordinate HK Grid
Station	Condition	Condition	Time	Depth (m)	Samping De	pur (III)	(m/s)	Direction	Value	Average	Value	Average	Value	Average	Value	Average	Value	DA	Value	DA	Value	DA	(Northing)	(Easting)
					a (1.0	0.2	30	28.3		8.2		27.8	07.0	84.7		5.7		12.1		5			
					Surface	1.0	0.2	23	28.3	28.3	8.2 8.2	8.2	27.9	27.8	84.7 84.6	84.7	5.6		13.0		4			
01	Delay	Madaaata	40.50		NAL-J-II-	4.2	0.3	12	28.1	28.1	8.2		29.4	00.4	83.9	00.0	5.6	5.6	10.3	40.4	4		045000	004000
C1	Rainy	Moderate	16:56	8.4	Middle	4.2	0.2	9	28.1	28.1	8.2	8.2	29.4	29.4	83.9	83.9	5.6		10.5	12.1	4	4	815608	804233
					Dellar	7.4	0.3	7	28.1	28.1	8.2	8.2	29.6	00.0	84.7	84.8	5.6	5.6	13.2		4			
					Bottom	7.4	0.3	12	28.1	28.1	8.2	8.2	29.6	29.6	84.9	84.8	5.6	5.6	13.7		3			
					Surface	1.0	0.2	202	28.4	28.4	8.1	8.1	23.9	24.0	86.5	85.8	5.9		5.4		3			
					Sunace	1.0	0.2	206	28.4	28.4	8.1	0.1	24.1	24.0	86.5 85.1	85.8	5.8	5.5	5.1		3			
C2	Rainy	Moderate	16:02	9.3	Middle	4.7	0.2	168	28.2	28.2	8.1	8.1	27.4	27.4	76.0	76.0	5.1	5.5	9.6	8.1	3	3	825659	806952
02	Itality	Woderate	10.02	5.5	Middle	4.7	0.2	165	28.2	20.2	8.1	0.1	27.4	27.4	76.0	70.0	5.1		9.7	0.1	3	5	023039	000952
					Bottom	8.3	0.1	208	28.2	28.2	8.1	8.1	27.6	27.6	77.2 77.4	77.3	5.2	5.2	10.0		3			
					Bottom	8.3	0.1	203	28.2	20.2	8.1	0.1	27.6	21.0		11.0	5.2	0.2	9.1		4			
					Surface	1.0	0.4	272	28.6	28.6	8.0	8.0	31.1	31.1	80.5 80.6	80.6	5.3		2.1		3			
						1.0	0.4	272	28.6		8.0		31.1				5.3	5.3	2.2		3			
C3	Fine	Moderate	17:16	8.8	Middle	4.4	0.4	281	28.5	28.5	8.0	8.0	31.2	31.2	80.7 80.8	80.8	5.3 5.3		3.4	3.3	3	3	822097	817797
						4.4	0.4	275	28.5		8.0		31.2						3.5	_	3			
					Bottom	7.8	0.4	259	28.5	28.6	8.0 8.0	8.0	31.2 31.1	31.2	81.4 81.8	81.6	5.3 5.3	5.3	4.4 4.3		4			
						1.0	0.4	257	28.6										-		4			
					Surface	1.0	0.1	15 18	28.4 28.3	28.4	8.2 8.2	8.2	29.1 29.1	29.1	84.5 84.5	84.5	5.6 5.6		11.9 11.8		2			
						3.4	0.1	30	28.2		8.2		29.1		84.1		5.6	5.6	11.5	-	3			
IM1	Rainy	Moderate	16:43	6.7	Middle	3.4	0.2	28	28.1	28.2	8.2	8.2	29.8	29.8	84.3	84.2	5.6		11.5	11.3	3	3	818353	806464
					_	5.7	0.2	15	28.1		8.2		29.8		85.2		5.6		10.1		4			
					Bottom	5.7	0.1	14	28.1	28.1	8.2	8.2	29.8	29.8	85.3	85.3	5.7	5.7	10.9		3			
					Curtone	1.0	0.1	354	28.2	20.2	8.2	0.0	29.3	20.2		04.0	5.6		9.4	İ	3			
					Surface	1.0	0.1	347	28.2	28.2	8.2	8.2	29.4	29.3	84.2 84.2	84.2	5.6	5.6	9.5	1	4			
IM2	Rainy	Moderate	16:37	6.7	Middle	3.4	0.1	342	28.2	28.2	8.2	8.2	29.6	29.6	84.5	84.6	5.6	0.0	10.6	10.1	4	3	819197	806259
IIVIZ	Rainy	wouerate	10.37	0.7	IVIIQUIE	3.4	0.1	342	28.2	20.2	8.2	0.2	29.6	29.0	84.6	04.0	5.6		10.6	10.1	2	э	01313/	000209
					Bottom	5.7	0.1	348	28.2	28.2	8.2	8.2	29.8	29.8	84.6	84.7	5.6	5.6	10.0]	3			
					Dottom	5.7	0.1	349	28.2	20.2	8.2	0.2	29.8	20.0	84.7	04.7	5.6	0.0	10.3		2			
					Surface	1.0	0.1	287	28.4	28.4	8.1	8.1	26.6	26.6	82.4 82.4	82.4	5.5		5.9		5			
						1.0	0.1	292	28.4	23.4	8.1	0.1	26.6	20.0		02.7	5.5	5.6	6.1		4			
IM7	Rainy	Moderate	16:19	8.1	Middle	4.1	0.1	267	28.4	28.4	8.1	8.1	26.8	26.8	83.1 83.5	83.3	5.6		7.5	7.4	4	4	821356	806811
						4.1	0.1	262	28.4		8.1		26.8				5.6		7.8		3			
					Bottom	7.1	0.1	259	28.4	28.4	8.1	8.1	26.8	26.8	85.6 85.9	85.8	5.7	5.8	8.5	4	4			
						7.1	0.1	251	28.4		8.1		26.8		85.9		5.8		8.6		3			

DA: Depth-Averaged

Water Quality Monitoring

Water Quality Monitoring Results on 06 October 22 during Mid-Flood Tide

water Quai	ity Monite	oring Resu	its on		06 October 22	during Mid-	Flood II	de																
Monitoring	Weather	Sea	Sampling	Water	Sampling De	nth (m)	Current Speed	Current	Water Te	emperature (°C)		pН	Salin	nity (ppt)		aturation (%)	Disso Oxy		Turbidity	/(NTU)	Suspended (mg/l		Coordinate HK Grid	Coordinate HK Grid
Station	Condition	Condition	Time	Depth (m)	Sampling De	pur (m)	(m/s)	Direction	Value	Average	Value	Average	Value	Average	Value	Average	Value	DA	Value	DA	Value	DA	(Northing)	(Easting)
					Surface	1.0	0.1	258	28.8	28.8	8.0	8.0	29.4	29.5	83.1	83.2	5.5		1.7		3			
					Guilace	1.0	0.2	260	28.8	20:0	8.0	0.0	29.5	23.5	83.3	00.2	5.5	5.5	1.7		2			
IM10	Fine	Moderate	16:03	7.4	Middle	3.7	0.2	255	28.8	28.8	8.0	8.0	29.6	29.6	84.2	84.3	5.5	0.0	2.9	2.8	3	3	822227	809817
						3.7	0.2	257	28.8		8.0		29.6		84.4		5.5		3.0		4	-		
					Bottom	6.4	0.1	280	28.8	28.8	7.9	7.9	29.7	29.6	85.9	86.3	5.6	5.7	3.8		3			
						6.4	0.1	286	28.8		7.9		29.6		86.6		5.7		3.8		4			
					Surface	1.0	0.3	285 279	29.0 29.0	29.0	8.0 8.0	8.0	29.3 29.4	29.3	87.6 87.7	87.7	5.7 5.7		2.5 2.5	-	3			
						4.0	0.3	279	29.0		8.0	-	29.4		87.7		5.7	5.8	2.5	-	3			
IM11	Fine	Moderate	16:19	8.0	Middle	4.0	0.3	282	29.0	29.0	8.0	8.0	29.0	29.6	88.4	88.3	5.8		3.5	3.4	3	3	821515	810551
						7.0	0.2	262	28.9		8.0		29.7		89.4		5.8		4.2	-	3			
					Bottom	7.0	0.3	260	28.9	28.9	7.9	7.9	29.7	29.7	90.2	89.8	5.9	5.9	4.2	-	3			
						1.0	0.4	282	29.0		8.0		29.7		88.0		5.7		1.8		2			
					Surface	1.0	0.4	281	29.0	29.0	8.0	8.0	29.8	29.8	88.0	88.0	5.8		1.7		2			
						4.1	0.3	288	29.0		8.0		29.9		88.1		5.7	5.7	2.3		2			
IM12	Fine	Moderate	16:24	8.2	Middle	4.1	0.4	285	29.0	29.0	8.0	8.0	29.9	29.9	88.2	88.2	5.7		2.4	2.7	2	3	821185	811503
					D //	7.2	0.3	274	29.4	00.5	8.0		29.6		88.8		5.8		4.0		4			
					Bottom	7.2	0.3	268	29.6	29.5	8.0	8.0	29.5	29.5	89.3	89.1	5.8	5.8	4.0		3			
					0	1.0	0.0	184	29.0	00.0	8.1	0.4	30.3	00.0	86.4	00.5	5.6		6.1		3			
					Surface	1.0	0.0	181	29.0	29.0	8.1	8.1	30.3	30.3	86.5	86.5	5.6	5.6	6.2		3			
SR1A	Fine	Moderate	16:44	5.8	Middle	2.9	0.0	183	-		-	_	-		-	_	-	5.6	-	6.8	-	3	819973	812654
SKIA	Fille	Moderate	10.44	5.0	Widdle	2.9	0.0	178	-	-	-	-	-	-	-	-	-		-	0.0	-	3	019973	012004
					Bottom	4.8	0.0	195	29.0	29.0	8.1	8.1	30.3	30.3	86.8	86.9	5.7	5.7	7.4		4			
					Bettom	4.8	0.0	197	29.0	20.0	8.1	0.1	30.3	00.0	87.0	00.0	5.7	0.7	7.5		3			
					Surface	1.0	0.1	219	28.9	28.9	8.0	8.0	30.1	30.1	89.1	89.0	5.8		3.0		3			
						1.0	0.0	218	28.9		8.0		30.0		88.8		5.8	5.8	3.1		3			
SR2	Fine	Moderate	16:55	5.6	Middle	-	0.1	219	-	-	-	-	-	-	-	-	-		-	3.8	-	3	821465	814151
_	-					-	0.1	217	-		-		-		-		-		-		-	-		
					Bottom	4.6	0.1	241	29.1	29.2	8.0	7.9	29.9	29.8	89.1	89.7	5.8	5.9	4.4		4			
						4.6	0.0	243	29.2		7.9		29.8		90.3		5.9		4.5		3			
					Surface	1.0	0.1	205	28.4	28.4	8.1	8.1	26.4	26.5	84.2	82.5	5.7		2.5	-	5			
						1.0 4.3	0.1	204 219	28.4 28.3		8.1		26.5 26.8		80.7		5.4 5.5	5.5	2.4 7.4	-	4			
SR3	Rainy	Moderate	16:14	8.5	Middle	4.3	0.1	219	28.3	28.3	8.1 8.1	8.1	26.8	26.8	81.3 81.5	81.4	5.5		7.4	6.5	3	3	822136	807562
						7.5	0.0	197	28.3		8.1		26.9		82.4		5.5		9.9	-	2			
					Bottom	7.5	0.0	197	28.2	28.3	8.1	8.1	20.9	27.0	82.7	82.6	5.6	5.6	9.5	-	3			
						1.0	0.0	233	28.7		8.1		28.2		86.1		5.7		13.0	1	2			
					Surface	1.0	0.0	229	28.7	28.7	8.1	8.1	28.2	28.2	86.1	86.1	5.7		13.6	-	3			
						4.3	0.0	228	28.7		8.1		28.3		86.8		5.7	5.7	13.1		4			
SR4A	Rainy	Moderate	17:11	8.5	Middle	4.3	0.1	220	28.7	28.7	8.1	8.1	28.3	28.3	87.0	86.9	5.8		13.1	13.2	3	4	817200	807789
					.	7.5	0.0	198	28.6		8.1		28.4		88.2		5.8		13.4		5			
					Bottom	7.5	0.0	201	28.6	28.6	8.1	8.1	28.4	28.4	88.4	88.3	5.9	5.9	13.2	1	4			
					Surface	1.0	-	-	29.5	20 F	8.0	0.0	29.6	29.6	91.7	91.7	5.9		3.0		3			
					Surface	1.0	-	-	29.5	29.5	8.0	8.0	29.6	29.0	91.6	91.7	5.9	5.9	3.0	1	3			
SR8	Fine	Moderate	16:28	5.0	Middle	-	-	-	-	_	-	_	-		-	_	-	5.9	-	3.5	-	3	820403	811612
ono	FILIE	wouerate	10.20	5.0	wildule	-	-	-	-		-		-		-	-	-		-	3.5	-	3	020403	011012
					Bottom	4.0	-	-	29.8	29.9	7.9	7.9	29.2	29.2	92.2	92.5	6.0	6.0	4.1		3			
					Dottom	4.0	-	-	29.9	20.0	7.9	1.5	29.2	23.2	92.8	32.5	6.0	0.0	4.1	<u> </u>	4			

DA: Depth-Averaged

Water Quality Monitoring Results on 08 October 22 during Mid-Ebb Tide

Water Qua	ity wonte	oring Resu	its on		08 October 22	during Mid-																		
Monitoring	Weather	Sea	Sampling	Water	Sampling Dept	th (m)	Current Speed	Current	Water Te	emperature (°C)	pН	I	Salin	iity (ppt)		aturation (%)	Disso Oxy		Turbidity	(NTU)	Suspende (mg/		Coordinate HK Grid	Coordinate HK Grid
Station	Condition	Condition	Time	Depth (m)	Sampling Dept	un (nn)	(m/s)	Direction	Value	Average	Value A	verage	Value	Average	Value	Average	Value	DA	Value	DA	Value	DA	(Northing)	(Easting)
					Surface	1.0	0.5	215	28.1	28.1	8.3	8.3	30.0	30.1	93.7	93.7	6.2		12.2		8			
					Sullace	1.0	0.6	214	28.1	20.1	8.3	0.3	30.1	30.1	93.7	93.7	6.2	6.2	12.7		8			
C1	Cloudy	Moderate	11:59	8.4	Middle	4.2	0.5	204	27.9	27.9	8.3	8.3	30.9	30.9	93.5	93.5	6.2	0.2	13.4	13.0	6	7	815613	804236
01	Cloudy	Woderate	11.55	0.4	Middle	4.2	0.5	200	27.9	21.5	8.3	0.5	30.9	50.5	93.4	35.5	6.2		13.3	13.0	6	'	013013	004230
					Bottom	7.4	0.5	228	27.9	27.9	8.3 8.3	8.3	30.9	30.9	93.0 92.9	93.0	6.2	6.2	13.2		6			
					Bottom	7.4	0.5	230	27.8	21.5	8.3	0.5	30.9	50.5		35.0	6.2	0.2	13.2		7			
					Surface	1.0	0.5	176	28.5	28.5	8.1	8.1	26.7	26.7	84.7	84.8	5.7		8.6		4			
					Gunace	1.0	0.5	170	28.5	20.5	8.1	0.1	26.7	20.7	84.8	04.0	5.7	5.7	9.2		4			
C2	Cloudy	Moderate	13:29	10.7	Middle	5.4	0.5	145	28.4	28.4	8.1	8.1	27.0	27.0	85.0	85.0	5.7	5.7	10.8	10.7	4	5	825704	806937
02	Cloudy	Woderate	13.23	10.7	Middle	5.4	0.5	140	28.4	20.4	8.1	0.1	27.0	27.0	84.9	00.0	5.7		10.2	10.7	5	5	023704	000337
					Bottom	9.7	0.4	150	28.4	28.4	8.1	8.1	27.0	27.0	83.3 83.3	83.3	5.6	5.6	12.6		5			
					Bottom	9.7	0.4	145	28.4	20.4	8.1	0.1	27.0	27.0		00.0	5.6	5.0	12.6		6			
					Surface	1.0	0.3	79	28.5	28.5	7.9	7.9	32.4	32.4	79.1	79.1	5.1		2.4		5			
					Guilace	1.0	0.3	73	28.4	20.5	7.9	1.5	32.5	52.4	79.0	73.1	5.1	5.2	2.5		4			
C3	Fine	Moderate	11:44	9.6	Middle	4.8	0.3	64	28.4	28.4	7.9	7.9	32.8	32.8	79.5 79.7	79.6	5.2	5.2	3.8	3.7	5	5	822126	817818
05	1 110	Woderate	11.44	5.0	Middle	4.8	0.3	60	28.4	20.4	7.9	1.5	32.8	52.0		73.0	5.2		3.9	5.7	4	5	022120	017010
					Bottom	8.6	0.4	94	28.4	28.4	7.9	7.9	32.7	32.7	81.4 81.6	81.5	5.3	5.3	4.7		7			
					Dottom	8.6	0.4	96	28.3	20.4	7.9	1.5	32.7	52.7		01.5	5.3	5.5	4.7		6			
					Surface	1.0	0.4	203	28.1	28.1	8.3 8.3	8.3	29.6	29.6	91.3 91.3	91.3	6.1		8.6		10			
					Guildoo	1.0	0.4	200	28.1	20:1		0.0	29.6	20.0		01.0	6.1	6.1	9.0		10			
IM1	Cloudy	Moderate	12:19	6.2	Middle	3.1	0.4	192	28.0	28.0	8.3	8.3	30.1	30.1	91.2	91.2	6.0	0.1	14.0	12.1	10	9	818359	806441
	cicuay	moderate	.20	0.2	middio	3.1	0.3	198	28.0	2010	8.3	0.0	30.1	00.1	91.2	01.2	6.0		13.6		8	0	0.0000	000111
					Bottom	5.2	0.4	201	28.0	28.0	8.2	8.2	30.4	30.4	91.0 91.0	91.0	6.0	6.0	13.9		8			
					Bottom	5.2	0.4	202	28.0	2010	8.2	0.2	30.4	00.1		0110	6.0	0.0	13.5		8			
					Surface	1.0	0.5	209	28.2	28.2	8.2	8.2	29.9	29.8	91.0 91.0	91.0	6.0		6.9		8			
						1.0	0.4	215	28.2		8.2		29.8				6.0	6.0	6.9		9			
IM2	Cloudy	Moderate	12:27	7.0	Middle	3.5	0.5	210	28.1	28.1	8.2	8.2	30.1	30.1	90.7	90.7	6.0	0.0	8.1	9.2	7	8	819163	806240
	,					3.5	0.4	208	28.1		8.2		30.1		90.7		6.0		8.2		8	-		
					Bottom	6.0	0.5	218	28.0	28.0	8.2	8.2	30.4	30.4	90.5	90.7	6.0	6.0	12.9		7			
						6.0	0.5	214	28.0		8.2		30.4		90.8		6.0		12.3		8			
					Surface	1.0	0.4	188	28.3	28.3	8.1	8.1	28.3	28.3	88.0 88.0	88.0	5.9		4.2	4	6			
						1.0	0.4	180	28.3		8.1		28.3	'			5.9	5.9	4.3	4	7			
IM7	Cloudy	Moderate	12:53	7.5	Middle	3.8	0.3	183	28.2	28.2	8.2	8.2	28.5	28.6	89.2	89.3	5.9		4.4	5.7	6	6	821364	806829
	,					3.8	0.3	180	28.2		8.2		28.6		89.3		5.9		4.3		6			
					Bottom	6.5	0.3	208	28.0	28.0	8.2	8.2	29.8	29.8	90.8	90.9	6.0	6.0	8.9	4	6			
						6.5	0.3	210	28.0		8.2		29.8	_5.0	91.0	15.0	6.0	2.0	8.2		6			

DA: Depth-Averaged

Calm: Small or no wave; Moderate: Between calm and rough; Rough : White capped or rougher

Water Quality Monitoring Results on 08 October 22 during Mid-Ebb Tide

Vater Qua	lity Monit	oring Resu	lts on		08 October 22	during Mid-	Ebb Tide	e																
Monitoring	Weather	Sea	Sampling	Water	Sampling Dep	th (m)	Current Speed	Current	Water Te	emperature (°C)		pН	Salin	nity (ppt)		aturation (%)	Dissol Oxyg		Turbidity	(NTU)	Suspende (mg/		Coordinate HK Grid	Coordinate HK Grid
Station	Condition	Condition	Time	Depth (m)	Sampling Dep		(m/s)	Direction	Value	Average	Value	Average	Value	Average	Value	Average	Value	DA	Value	DA	Value	DA	(Northing)	(Easting)
					Surface	1.0	0.4	131	28.7	28.7	8.1	8.1	31.0	31.0	89.6	89.7	5.8		7.7		8			
						1.0	0.5	126	28.7	20.7	8.1	0.1	31.0	01.0	89.7	00.1	5.8	5.9	7.6		7			
IM10	Fine	Moderate	13:11	9.2	Middle	4.6	0.5	122	28.7	28.8	8.1	8.1	31.0	31.0	90.0	90.1	5.9		8.0	8.4	9	9	822248	809829
						4.6	0.5	117	28.8		8.1		31.0		90.2		5.9		8.0		9			
					Bottom	8.2 8.2	0.5	131 131	28.9 28.9	28.9	8.0 8.0	8.0	30.9 30.9	30.9	90.7 91.1	90.9	5.9 5.9	5.9	9.4 9.5		10 10			
						1.0	0.5	98	28.9		8.0		30.9		89.7		5.9		9.5 7.5		6			
					Surface	1.0	0.5	91	28.8	28.8	8.1	8.1	30.8	30.8	89.6	89.7	5.8		7.5	-	6			
						4.1	0.5	118	28.7		8.1		30.9		89.8		5.9	5.9	8.1		6			
IM11	Fine	Moderate	13:07	8.2	Middle	4.1	0.5	123	28.7	28.7	8.1	8.1	30.9	30.9	89.9	89.9	5.9		8.1	8.2	6	7	821484	810561
					5.4	7.2	0.5	92	28.7		8.0		30.9		90.6		5.9		9.1		7			
					Bottom	7.2	0.5	96	28.7	28.7	8.0	8.0	30.9	30.9	91.2	90.9	5.9	5.9	9.0		8			
					Curface	1.0	0.6	96	28.7	20.7	8.0		30.7	20.7	88.4	88.4	5.8		6.8		10			
					Surface	1.0	0.6	98	28.6	28.7	8.0	8.0	30.7	30.7	88.4	88.4	5.8	5.8	6.7		10			
IM12	Fine	Moderate	12:46	7.6	Middle	3.8	0.5	87	28.6	28.6	8.0	8.0	30.8	30.7	88.7	88.8	5.8	5.0	7.4	7.4	13	12	821168	811521
IIVI 12	1 me	Woderate	12.40	7.0	WILCOLE	3.8	0.5	83	28.6	20.0	8.0	0.0	30.7	30.7	88.9	00.0	5.8		7.5	7.4	12	12	021100	011321
					Bottom	6.6	0.5	108	28.7	28.7	8.0	8.0	30.7	30.7	90.3	90.7	5.9	5.9	8.0		13			
					Bettom	6.6	0.6	103	28.7	20.1	8.0	0.0	30.7	00.1	91.0	50.1	5.9	0.0	8.0		14			
					Surface	1.0	0.0	57	28.8	28.8	8.0	8.0	30.9	30.9	87.8	88.0	5.7		4.0		6			
						1.0	0.0	60	28.7		8.0		30.9		88.1		5.7	5.7	4.0		8			
SR1A	Fine	Moderate	12:24	4.4	Middle	2.2	0.1	80	-	-	-	-	-	-	-	-	-	-	-	4.0	-	6	819981	812663
						2.2	0.1	74	-		-		-		-		-		-	-	-			
					Bottom	3.4 3.4	0.0	61	28.7 28.7	28.7	7.9 7.9	7.9	30.9	30.9	89.6 91.0	90.3	5.8 5.9	5.9	4.1	-	4			
						3.4	0.1	67 34					30.9						4.1 5.3		5			
					Surface	1.0	0.5	34	28.6 28.6	28.6	8.0 8.0	8.0	30.6 30.7	30.7	88.1 88.1	88.1	5.8 5.8		5.4	-	5 4			
						-	0.5	21	- 20.0		- 0.0		-		-		-	5.8			-			
SR2	Fine	Moderate	12:12	5.0	Middle	-	0.5	27	-	-	-	-	-	-	-		-			5.7		5	821455	814169
					_	4.0	0.5	29	28.5		7.9		30.8		89.4		5.9		6.0		5			
					Bottom	4.0	0.4	32	28.4	28.5	7.9	7.9	30.3	30.5	92.1	90.8	6.1	6.0	6.1		6			
					o /	1.0	0.4	177	28.6		8.1		28.0		86.7		5.8		3.8		6			
					Surface	1.0	0.4	170	28.6	28.6	8.1	8.1	28.0	28.0	86.7	86.7	5.8	5.9	3.8		5			
SR3	Claudu	Madavata	10.00	8.6	Middle	4.3	0.5	176	28.2	28.2	8.2	8.2	28.8	28.8	88.2	88.3	5.9	5.9	9.1	7.9	6	7	822155	807573
583	Cloudy	Moderate	13:03	8.0	widdie	4.3	0.5	178	28.2	28.2	8.2	8.2	28.8	28.8	88.3	88.3	5.9		9.6	7.9	7	'	822155	807573
					Bottom	7.6	0.4	173	28.2	28.2	8.2	8.2	28.9	28.9	90.5	90.6	6.0	6.0	10.7		8			
					Dollom	7.6	0.5	178	28.2	20.2	8.2	0.2	28.9	20.9	90.6	90.0	6.0	0.0	10.7		8			
					Surface	1.0	0.0	68	28.1	28.1	8.2	8.2	30.1	30.1	91.7	91.7	6.1		8.6		11			
						1.0	0.0	63	28.1	2011	8.2	0.2	30.1	00.1	91.6	0	6.1	6.1	8.8		12			
SR4A	Cloudy	Moderate	11:42	9.2	Middle	4.6	0.0	93	28.0	28.0	8.2	8.2	30.4	30.4	90.7	90.7	6.0		11.6	10.5	11	11	817210	807810
	,					4.6	0.0	99	28.0		8.2	-	30.4		90.7		6.0		11.6		11			
					Bottom	8.2	0.0	95	28.0	28.0	8.2	8.2	30.4	30.4	91.0	91.1	6.0	6.0	11.4	-	10			
						8.2	0.0	98	28.0		8.2		30.4		91.1	<u> </u>	6.0		11.1	<u> </u>	9			
					Surface	1.0 1.0	-	-	28.9 28.8	28.9	8.0 8.0	8.0	30.7 30.7	30.7	89.1 89.0	89.1	5.8 5.8		5.2 5.2		5 6			
							-		- 28.8		8.0		30.7		- 89.0		5.8	5.8						
SR8	Fine	Moderate	12:42	4.2	Middle	-	-	-	-	-	-		-	-	-		-		-	5.9	-	6	820391	811606
						3.2	-	-	28.7		- 8.0		30.8		90.4		- 5.9		6.5		7			
					Bottom	3.2	-	-	28.7	28.7	8.0	8.0	30.8	30.6	90.4	90.9	6.0	6.0	6.5	-	6			
			1		1	3.2	-	-	20.1		0.0	1	30.4		31.4		0.0		0.5	1	U			1

DA: Depth-Averaged

Water Quality Monitoring Results on 08 October 22 during Mid-Flood Tide

ather Idition	Sea	Sampling	Water			Current									aturation	Disso	hvod			Suspended	Solide		
dition			mator	Sampling Dep	th (m)	Speed	Current	Water Te	emperature (°C)		pН	Salin	ity (ppt)		%)	Oxy		Turbidity	(NTU)	(mg/l		Coordinate HK Grid	Coordina HK Gri
1	Condition	Time	Depth (m)	Sampling Dep	ur (m)	(m/s)	Direction	Value	Average	Value	Average	Value	Average	Value	Average	Value	DA	Value	DA	Value	DA	(Northing)	(Eastin
				Curfeee	1.0	0.3	21	28.2	28.2	8.2	8.2	29.2	29.2	90.4	90.5	6.0		15.7		20			
				Surface	1.0	0.3	23	28.2	28.2	8.2	8.2	29.2	29.2	90.5	90.5	6.0		15.9		21			
	Madavata	40.40	0.5	Middle	4.3	0.4	15	28.2	20.2	8.2	0.0	29.4	20.4	91.2	01.0	6.0	6.0	13.7	12.0	20	10	045020	80426
budy	woderate	18:10	8.5	widdle	4.3	0.3	19	28.2	28.2	8.2	8.2	29.4	29.4	91.3	91.3	6.1	Ī	13.7	13.9	19	19	815638	80426
				Datter	7.5	0.3	17	28.1	00.4	8.2		29.6	00.0	92.0	00.4	6.1	0.4	12.6		16			
				Bottom	7.5	0.4	16	28.1	28.1	8.2	8.2	29.6	29.6	92.1	92.1	6.1	6.1	12.1		17			
				0(1.0	0.1	167	28.5	00.5	8.1	0.4	26.7	00.7	84.4	04.4	5.6		4.4		9			
				Surrace	1.0	0.0	162	28.5	28.5	8.1	8.1	26.7	26.7	84.4	84.4	5.7	F 7	4.4		8			
	Madavata	47.00	10.4	Midalla	5.2	0.2	185	28.4	20.4	8.1	0.4	27.1	07.4	85.1	05.4	5.7	5.7	10.3	0.7	8	0	005000	80695
budy	woderate	17:02	10.4	widdle	5.2	0.2	188	28.4	28.4	8.1	8.1	27.1	27.1	85.1	85.1	5.7	Ī	10.3	8.7	8	8	820689	80695
				Pottom	9.4	0.1	158	28.4	29.4	8.1	0.1	27.1	07.4	84.8	04.0	5.7	E 7	11.6		8			
				Bollom	9.4	0.2	163	28.4	20.4	8.1	0.1	27.1	27.1	84.8	04.0	5.7	5.7	11.1		7			
				Surface	1.0	0.4	271	28.5	29.5	8.0	8 0	31.4	21.0	87.6	97 1	5.7		7.5		9			
				Suilace	1.0	0.4	276	28.5	20.5	8.0	0.0	30.6	31.0	86.5	07.1	6.0	5.5	7.6		8			
ino	Moderate	17.58	8.6	Middle	4.3	0.5	247	28.5	28.5	8.0	8.0	32.1	32.1	79.1	78.0	5.1	5.5	8.2	83	6	7	822126	8177
	Woderate	17.50	0.0	Widdle		0.5		28.5	20.5	8.0	0.0	32.1	52.1	78.7	10.3			8.2	0.5	7	'	022120	01173
				Bottom		0.4		28.5	28.5	8.0	8.0	32.1	32.1	77.6	79 1		51	9.1		6			
				Bottom	-				20.0		0.0		02.1		70.1		0.1			6			
				Surface					28.3	8.2	8.2	29.8	29.8	92.4	92.3								
																	6.1						
oudy	Moderate	17:54	6.0	Middle					28.2		8.2	29.9	30.0	91.3	91.3	6.0			7.5		7	818334	80647
,									_														
				Bottom					28.0		8.3		30.8	91.3	91.3		6.0						
																		-		÷			
				Surface					28.2		8.2		29.8	93.9	93.9		-						
																	6.2						
oudy	Moderate	17:47	7.0	Middle					28.1		8.2		30.3	92.3	92.3		-		9.2		8	819200	80623
				-																-			
				Bottom					28.0	8.3	8.3		30.7	91.9	92.0		6.1						
																				÷			
				Surface					28.3		8.1		27.9	00.4	86.5		-						
										-						5.0	5.9						
oudy	Moderate	17:28	8.0	Middle					28.3	0.Z	8.2		28.1	00.0 88.6	88.6	5.9	ŀ		9.5		10	821356	80682
																				-			
				Bottom					28.1	0.2	8.2		28.3	90.Z	90.4		6.1			-			
bud	iy iy	ly Moderate Moderate ly Moderate	ly Moderate 17:02 Moderate 17:58 ly Moderate 17:54 ly Moderate 17:47	ly Moderate 17:52 10.4 Moderate 17:58 8.6 ly Moderate 17:54 6.0	y Moderate 17:54 6.0 Middle Moderate 17:54 6.0 Middle Bottom Moderate 17:54 8.6 Middle Bottom Moderate 17:54 8.6 Middle Bottom Surface Bottom Surface Bottom Bottom Surface Bottom Bot	Moderate 18:10 8.5 Middle 4.3 Bottom 7.5 7.5 7.5 Moderate 17:02 10.4 Surface 1.0 Moderate 17:02 10.4 Middle 5.2 Bottom 9.4 5.2 8.6 9.4 Moderate 17:58 8.6 Middle 4.3 Moderate 17:54 6.0 Middle 3.0 Moderate 17:54 6.0 Middle 3.0 Moderate 17:47 7.0 Middle 3.5 Bottom 5.0 5.0 5.0 5.0 Bottom 5.0 5.0 3.5 3.5 Bottom 6.0 3.5 3.5 3.5 Moderate 17:47 7.0	Moderate 18:10 8.5 Middle 4.3 0.3 Bottom 7.5 0.3 7.5 0.4 Moderate 17:02 10.4 Surface 1.0 0.0 Moderate 17:02 10.4 Surface 1.0 0.1 Moderate 17:02 10.4 Surface 1.0 0.0 Moderate 17:58 8.6 Surface 1.0 0.4 Moderate 17:58 8.6 Surface 1.0 0.4 Moderate 17:58 8.6 Middle 4.3 0.5 Moderate 17:58 8.6 Surface 1.0 0.4 Moderate 17:58 8.6 Middle 4.3 0.5 Moderate 17:54 6.0 Middle 3.0 0.1 Moderate 17:54 6.0 Middle 3.0 0.1 Moderate 17:47 7.0 Middle 3.5 0.0 Moderate 1		Moderate 18:10 8:5 Middle 4.3 0.3 19 28.2 Bottom 7.5 0.3 17 28.1 Moderate 17:02 10.4 Surface 1.0 0.1 167 28.5 Moderate 17:02 10.4 Surface 1.0 0.0 162 28.5 Moderate 17:02 10.4 Middle 5.2 0.2 185 28.4 Moderate 17:58 8.6 Surface 1.0 0.4 158 28.4 Moderate 17:58 8.6 Surface 1.0 0.4 271 28.5 Moderate 17:58 8.6 Surface 1.0 0.4 272 28.5 Bottom 7.6 0.4 272 28.5 28.4 28.3 28.4 Moderate 17:54 6.0 Surface 1.0 0.4 272 28.5 Bottom 5.0 0.2 18 28.3 1.	y Moderate 18:10 8.5 Middle 4.3 0.3 19 28.2 28.2 Bottom 7.5 0.4 16 28.1 28.1 28.1 y Moderate 17.02 10.4 Surface 1.0 0.1 167 28.5 28.5 y Moderate 17.02 10.4 Surface 1.0 0.0 162 28.4 28.4 Moderate 17.02 10.4 Surface 1.0 0.0 162 28.4 28.4 Moderate 17.58 8.6 Surface 1.0 0.4 271 28.5 28.5 Moderate 17.58 8.6 Surface 1.0 0.4 271 28.5 28.5 Moderate 17.54 6.0 Surface 1.0 0.2 18 28.3 28.3 Moderate 17.54 6.0 Surface 1.0 0.2 18 28.3 28.3 Moderate 17	y Moderate 18:10 8.5 Middle 4.3 0.3 19 28.2 28.2 8.2 Bottom 7.5 0.4 16 28.1 28.1 8.2 8.2 8.2 ty Moderate 17:02 10.4 Surface 1.0 0.1 167 28.5 28.5 8.1 y Moderate 17:02 10.4 Middle 5.2 0.2 188 28.4 28.4 8.1 Bottom 9.4 0.1 158 28.4 28.4 8.1 8.1 Bottom 9.4 0.2 163 28.4 28.4 8.1 Moderate 17:58 8.6 Surface 1.0 0.4 271 28.5 8.0 Moderate 17:58 8.6 Middle 4.3 0.5 244 28.4 8.1 Moderate 17:58 8.6 Middle 4.3 0.5 244 28.5 8.0 Moderat	y Moderate 18:10 8.5 Middle 4.3 0.3 19 28.2 22.2 8.2 8.2 8.2 Bottom 7.5 0.3 17 28.1 8.2 8.1 8.1 8.1 8.1 8.1 8.1 8.1 8.1 8.1 8.1 8.1 8.1 8.1 8.1 <	y Moderate 18:10 8.5 Middle 4.3 0.3 19 28.2 28.2 8.2 8.2 8.2 29.4 Bottom 7.5 0.3 17 28.1 28.1 8.2 8.2 29.6 28.6 8.0 8.0 30.6 30.6 30.6 30.6 30.6 30.6 30.6 30.6 30.6 30.6 30.6 30.6 30.6 30.6 30.6	y Model 4.3 0.3 19 28.2 2.2 8.2 8.2 29.4 29.4 Bottom 7.5 0.3 17 28.1 28.1 8.2 29.6	y Moderate 16:10 6.5 Middle 4.3 0.3 19 28.2 28.4 8.2 29.4 29.4 91.3 Bottom 7.5 0.3 17 26.1 28.1 8.2 8.2 28.6 92.6 <td>y Moderate 16:10 6.5 Middle 4.3 0.3 19 28.2 20.2 82 8.2 29.4 29.4 91.3 91.3 Boltom 7.5 0.3 117 28.1 28.1 28.2 28.2 29.6 29.6 20.6 30.0 92.1 92.1 y Moderate 17:02 10.4 Middle 5.2 0.4 167 28.5 28.6 8.1 8.1 26.7 26.7 84.4 84.4 Moderate 17:02 10.4 Middle 5.2 0.2 185 28.4</td> <td>y Model at b 18:10 8.5 Model at b 4.3 0.3 19 28.2 28.4 8.2 29.4</td> <td>y Model and biases Middle 4.3 0.3 19 28.2 6.2 8.2 8.2 8.2 9.3 9.3 9.3 6.1 Bottom 7.5 0.3 117 28.1 8.2 8.2 29.6 28.6 92.0 92.1 6.1 7.7 7.8 6.7 7.7 6.1 6.7 7.7 7.8 7.7 7.7 7.8 7.7 7.8 7.7 7.8 7.7 7.8 7.7 7.8 7.7 7.8 7.7</td> <td>y Moderate 18:10 6.5 Mode 4.3 0.3 19 28.2 28.2 28.2 28.4 29</td> <td>y Moderate 16:10 6:5 Mode 4.3 0.3 19 26.2 26.4 26.4 26.4 29</td> <td>y Moderate 6:10 6:50 Middle 4:3 0:3 19 2 2:4 2:4 13 6:1 13:7<td>Moderale 16:10 8.5 Mode 4.3 0.3 19 22.2 26.2 6.2 29.4 29.4 91.3</td><td>Moderate 18:10 6.5 Mode 4.3 0.3 19 22 2.2 2.6 2.2 2.4 2.4 4.3 1.3 6.1 1.3 6.1 1.3 6.1 1.3 6.1 1.3 6.1 1.3 6.1 1.3 6.1 1.3 6.1 1.3 6.1 1.3 6.1 1.3 6.1 6</td></td>	y Moderate 16:10 6.5 Middle 4.3 0.3 19 28.2 20.2 82 8.2 29.4 29.4 91.3 91.3 Boltom 7.5 0.3 117 28.1 28.1 28.2 28.2 29.6 29.6 20.6 30.0 92.1 92.1 y Moderate 17:02 10.4 Middle 5.2 0.4 167 28.5 28.6 8.1 8.1 26.7 26.7 84.4 84.4 Moderate 17:02 10.4 Middle 5.2 0.2 185 28.4	y Model at b 18:10 8.5 Model at b 4.3 0.3 19 28.2 28.4 8.2 29.4	y Model and biases Middle 4.3 0.3 19 28.2 6.2 8.2 8.2 8.2 9.3 9.3 9.3 6.1 Bottom 7.5 0.3 117 28.1 8.2 8.2 29.6 28.6 92.0 92.1 6.1 7.7 7.8 6.7 7.7 6.1 6.7 7.7 7.8 7.7 7.7 7.8 7.7 7.8 7.7 7.8 7.7 7.8 7.7 7.8 7.7 7.8 7.7	y Moderate 18:10 6.5 Mode 4.3 0.3 19 28.2 28.2 28.2 28.4 29	y Moderate 16:10 6:5 Mode 4.3 0.3 19 26.2 26.4 26.4 26.4 29	y Moderate 6:10 6:50 Middle 4:3 0:3 19 2 2:4 2:4 13 6:1 13:7 <td>Moderale 16:10 8.5 Mode 4.3 0.3 19 22.2 26.2 6.2 29.4 29.4 91.3</td> <td>Moderate 18:10 6.5 Mode 4.3 0.3 19 22 2.2 2.6 2.2 2.4 2.4 4.3 1.3 6.1 1.3 6.1 1.3 6.1 1.3 6.1 1.3 6.1 1.3 6.1 1.3 6.1 1.3 6.1 1.3 6.1 1.3 6.1 1.3 6.1 6</td>	Moderale 16:10 8.5 Mode 4.3 0.3 19 22.2 26.2 6.2 29.4 29.4 91.3	Moderate 18:10 6.5 Mode 4.3 0.3 19 22 2.2 2.6 2.2 2.4 2.4 4.3 1.3 6.1 1.3 6.1 1.3 6.1 1.3 6.1 1.3 6.1 1.3 6.1 1.3 6.1 1.3 6.1 1.3 6.1 1.3 6.1 1.3 6.1 6

DA: Depth-Averaged

Water Quality Monitoring Results on 08 October 22 during Mid-Flood Tide

Nater Qual	ity Monit	oring Resu	its on		08 October 22	during Mid-	Flood Ti	de															
Monitoring	Weather	Sea	Sampling	Water	Sampling Dep	th (m)	Current Speed	Current	Water Te	emperature (°C)	рН	Sali	inity (ppt)		aturation (%)	Disso Oxyg		Turbidity	(NTU)	Suspende (mg/		Coordinate HK Grid	Coordinate HK Grid
Station	Condition	Condition	Time	Depth (m)	Sampling Dep	ur (m)	(m/s)	Direction	Value	Average	Value Averag	e Value	e Average	Value	Average	Value	DA	Value	DA	Value	DA	(Northing)	(Easting)
					Surface	1.0	0.2	236	28.6	28.6	8.1 8.1	31.0		89.3	89.3	5.8		5.7		7			
					Cunado	1.0	0.2	235	28.6	20.0	8.1	31.0		89.3	00.0	5.8	5.8	5.8		6			
IM10	Fine	Moderate	17:07	7.4	Middle	3.7	0.2	263	28.6	28.6	8.1 8.1	31.0		89.4	89.4	5.8		6.7	6.7	9	8	822238	809860
						3.7	0.2	259	28.6		8.1	31.0		89.4		5.8		6.8	-	8			
					Bottom	6.4 6.4	0.2	252 251	28.6 28.6	28.6	8.1 8.1	31.0 31.0		89.4 89.4	89.4	5.8 5.8	5.8	7.6 7.6		10 9			
						1.0	0.1	251	28.6		9.1	31.0		89.4 90.2		5.8		7.6		8			
					Surface	1.0	0.4	270	28.7	28.7	8.1 8.1	31.0		90.2	90.2	5.9		7.7	-	8			
						3.6	0.4	257	28.7		81	31.0		90.5		5.9	5.9	8.8		8			
IM11	Fine	Moderate	17:11	7.2	Middle	3.6	0.4	251	28.8	28.8	8.0	31.0		90.8	90.7	5.9		8.7	8.5	9	9	821480	810560
						6.2	0.3	287	28.9		80	31.0		91.9		6.0		9.0		10			
					Bottom	6.2	0.3	281	28.9	28.9	8.0 8.0	30.9		92.5	92.2	6.0	6.0	9.0		9			
					Curtana	1.0	0.3	269	28.7	28.7	8.1	31.0	24.0	88.4	88.5	5.8		6.1		10			
					Surface	1.0	0.4	270	28.7	20.7	8.1 8.1	31.0	31.0	88.5	00.0	5.8	5.8	6.2		10			
IM12	Fine	Moderate	17:13	8.6	Middle	4.3	0.3	276	28.7	28.7	8.1 8.1	31.0		88.7	88.8	5.8	5.0	7.1	7.1	11	11	821141	811506
INTZ	1 110	Woderate	17.15	0.0	Middle	4.3	0.4	274	28.6	20.7	8.1	31.1		88.8	00.0	5.8		7.1	7.1	12		021141	011300
					Bottom	7.6	0.3	282	28.7	28.7	8.0 8.0	31.0		89.6	89.9	5.8	5.9	8.0		12			
						7.6	0.3	274	28.7		8.0	31.0		90.2		5.9		8.1		12			
					Surface	1.0	0.1	203	28.8	28.8	8.0 8.0	30.8		84.9	85.0	5.5		5.9	-	4			
						1.0	0.1	209	28.8		8.0	30.8		85.0		5.5	5.5	5.9		5			
SR1A	Fine	Moderate	17:31	5.6	Middle	2.8 2.8	0.0	186 182	-	-		-	-	-	-	-		-	6.0	-	5	819977	812656
						4.6	0.0	173	28.7		8.0 0.0	30.8		- 85.3		5.6		6.0		5			
					Bottom	4.6	0.0	166	28.7	28.7	8.0 8.0	30.8		85.6	85.5	5.6	5.6	6.0	-	6			
						1.0	0.2	220	28.6		8.0	31.1		89.2		5.8		8.3		6			
					Surface	1.0	0.2	216	28.6	28.6	8.0 8.0	31.1		89.4	89.3	5.8		8.3		5			
0.00	F 1	Madanata	47.40	5.0	Mi dalla	-	0.2	214	-		-	-		-		-	5.8	-	0.7	-	-	004440	044445
SR2	Fine	Moderate	17:42	5.0	Middle	-	0.2	208	-	-		-	-	-	-	-		-	8.7	-	7	821446	814145
					Bottom	4.0	0.1	235	28.6	28.6	8.0 8.0	31.3	31.3	91.4	91.8	6.0	6.0	9.0		9			
					Bollom	4.0	0.2	235	28.6	20.0	8.0	31.3	51.5	92.1	91.0	6.0	0.0	9.0		9			
					Surface	1.0	0.1	251	28.2	28.2	8.2 8.2	27.7		84.7	84.7	5.7		12.0		10			
					Canado	1.0	0.1	251	28.2	20.2	8.2	27.8		84.6	0	5.7	5.7	12.2		9			
SR3	Cloudy	Moderate	17:21	8.3	Middle	4.2	0.1	283	28.2	28.2	8.2 8.2	28.1	28.1	84.7	84.7	5.7	-	14.2	14.1	8	8	822148	807587
						4.2	0.1	283	28.2		8.2	28.1		84.7		5.7		14.4	-	7			
					Bottom	7.3	0.1	244	28.1	28.1	8.2 8.2 8.2	28.3 28.2		85.3 85.3	85.3	5.7 5.7	5.7	15.8		6			
						1.0	0.1	244 219	28.1 28.3						1			15.9		25			
					Surface	1.0	0.0	219	28.3	28.3	8.2 8.2 8.2	29.0 29.0		87.4 87.5	87.5	5.8 5.8		11.0 10.3		25			
						4.2	0.0	215	28.3		82	29.0		88.1		5.8	5.8	11.3		24			
SR4A	Cloudy	Moderate	18:29	8.4	Middle	4.2	0.1	213	28.3	28.3	8.2 8.2	29.0		88.3	88.2	5.9		11.3	12.5	22	23	817186	807793
					D	7.4	0.0	212	28.3	00.0	9.2	29.0		90.0	00 f	6.0	0.0	15.1		20			
					Bottom	7.4	0.0	209	28.3	28.3	8.2 8.2	29.0		90.2	90.1	6.0	6.0	15.7		22			
					Surface	1.0	-	-	28.8	28.8	8.0 8.0	30.7	30.7	89.4	89.6	5.8		3.2		10			
					Sunace	1.0	-	-	28.8	28.8	8.0	30.7		89.7	0.60	5.8	5.8	3.2		8			
SR8	Fine	Moderate	17:16	5.4	Middle	-	-	-	-	_	-	-		-		-	D.O	-	4.1	-	10	820391	811616
010		wouerate	17.10	5.4	IVIIGUIE	-	-	-	-	-	-	-	<u> </u>	-	-	-		-	4.1	-	10	020391	011010
					Bottom	4.4	-	-	28.9	28.9	8.0 8.0	30.6		90.7	91.4	5.9	6.0	5.0		10			
					Dottom	4.4	-	-	28.9	20.0	8.0	28.8	20	92.1		6.0	0.0	4.9		11			

DA: Depth-Averaged

Water Quality Monitoring Water Quality Monitoring Results on

s on 11 October 22 during Mid-Ebb Tide

Water Qua	lity Monit	oring Resu	its on		11 October 22	during Mid-																		
Monitoring	Weather	Sea	Sampling	Water	Sampling Dep	oth (m)	Current Speed	Current	Water T	emperature (°C)	F	рН	Salir	nity (ppt)		aturation (%)	Disso Oxy		Turbidity	(NTU)	Suspende (mg/		Coordinate HK Grid	Coordinate HK Grid
Station	Condition	Condition	Time	Depth (m)	Sampling Dep	om (m)	(m/s)	Direction	Value	Average	Value	Average	Value	Average	Value	Average	Value	DA	Value	DA	Value	DA	(Northing)	(Easting)
					Surface	1.0	0.2	216	26.7	00.7	8.2	8.2	31.9	01.0	95.3	05.0	6.4		5.8		4			
					Sunace	1.0	0.2	219	26.7	26.7	8.2	8.2	31.9	31.9	95.3	95.3	6.4		5.8		6			
64	Dainu	Madarata	10.00	0.0	Middle	4.1	0.3	220	26.6	26.6	8.2	8.2	31.9	24.0	93.6	93.6	6.3	6.4	6.6	7.5	5	5	815625	804247
C1	Rainy	Moderate	13:06	8.2	IVIIdale	4.1	0.2	226	26.6	20.0	8.2	8.2	31.9	31.9	93.6	93.0	6.3		6.6	7.5	5	5	813623	804247
					Bottom	7.2	0.2	220	26.5	26.5	8.2	8.2	31.8	31.8	93.6	93.7	6.3	6.3	10.4		5			
					DOLLOITI	7.2	0.2	223	26.5	20.5	8.2	0.2	31.8	31.0	93.8	93.7	6.3	0.5	10.1		5			
					Surface	1.0	0.0	17	26.7	26.7	8.1	8.1	29.6	29.6	89.5	89.6	6.1		4.1		7			
					Sunace	1.0	0.0	17	26.7	20.7	8.1	0.1	29.6	29.0	89.6	09.0	6.1	6.2	4.2		7			
C2	Rainy	Moderate	12:05	11.1	Middle	5.6	0.0	17	26.4	26.4	8.1	8.1	30.1	30.1	91.5	91.6	6.2	0.2	7.8	7.5	8	8	825688	806960
02	Rainy	wouerate	12.05	11.1	IVIIQUIE	5.6	0.0	10	26.4	20.4	8.1	0.1	30.2	30.1	91.6	91.0	6.2		8.2	7.5	8	0	023000	800900
					Bottom	10.1	0.1	10	26.2	26.2	8.1	8.1	30.5	30.5	91.1	91.1	6.2	6.2	10.7		7			
					Dottom	10.1	0.1	8	26.2	20.2	8.1	0.1	30.4	30.5	91.0	91.1	6.2	0.2	10.2		9			
					Surface	1.0	0.3	67	27.6	27.6	8.2	8.2	33.6	33.6	90.7	90.9	5.9		1.1		11			
					Suilace	1.0	0.3	71	27.6	27.0	8.2	0.2	33.6	55.0	91.0	30.5	5.9	6.0	1.2		13			
C3	Fine	Moderate	13:08	8.6	Middle	4.3	0.3	93	27.6	27.6	8.2	8.2	33.7	33.7	92.3	92.6	6.0	0.0	3.0	2.4	12	12	822121	817782
03	Fille	wouerate	13.00	0.0	IVIIQUIE	4.3	0.4	99	27.6	27.0	8.2	0.2	33.7	33.7	92.8	92.0	6.1		3.0	2.4	11	12	022121	017702
					Bottom	7.6	0.3	94	27.6	27.6	8.2	8.2	33.7	33.7	94.1 95.1	94.6	6.2	6.2	3.1		12			
					Bottom	7.6	0.3	97	27.6	27.0	8.2	0.2	33.6	55.7	95.1	94.0	6.2	0.2	3.1		11			
					Surface	1.0	0.2	190	26.4	26.4	8.2 8.2	8.2	30.9	30.9	93.4 93.3	93.4	6.3		6.6		5			
					Suilace	1.0	0.1	194	26.4	20.4	8.2	0.2	30.9	30.9	93.3	93.4	6.3	6.3	6.8		6			
IM1	Rainy	Moderate	12:54	6.8	Middle	3.4	0.1	180	26.3	26.3	8.2	8.2	31.2	31.2	92.2	92.2	6.2	0.5	8.4	8.8	9	7	818356	806463
	rearry	moderate	12.04	0.0	Middle	3.4	0.1	179	26.3	20.0	8.2	0.2	31.2	01.2	92.2	52.2	6.2		8.5	0.0	9	,	010000	000400
					Bottom	5.8	0.1	208	26.4	26.4	8.2	8.2	31.5	31.4	90.2 89.9	90.1	6.1	6.1	11.4		7			
					Bottom	5.8	0.1	212	26.4	20.4	8.2	0.2	31.4	01.4	89.9	00.1	6.1	0.1	11.4		8			
					Surface	1.0	0.1	144	26.3	26.3	8.2	8.2	30.9	31.0	92.9	92.9	6.3		5.4		6			
					oundoo	1.0	0.1	136	26.3	20.0	8.2	0.2	31.0	00	92.8	02.0	6.3	6.3	5.6		7			
IM2	Rainy	Moderate	12:49	7.5	Middle	3.8	0.1	153	26.3	26.3	8.2	8.2	31.3	31.3	92.7	92.8	6.3	0.0	7.2	6.7	6	6	819195	806249
	. touriy	moderate	.2		inidato	3.8	0.1	158	26.3	20.0	8.2	0.2	31.3	01.0	92.8	02.0	6.3		7.2	0	5	Ũ	0.0100	000210
					Bottom	6.5	0.0	131	26.4	26.4	8.2	8.2	31.4	31.4	93.6 93.7	93.7	6.3	6.3	6.9		6			
					Bottom	6.5	0.0	127	26.4	20.1	8.2	0.2	31.4	0		00.1	6.3	0.0	7.7		6			
					Surface	1.0	0.2	91	26.4	26.4	8.2	8.2	30.4	30.4	89.3	89.3	6.1		6.1		8			
					22.11000	1.0	0.1	89	26.4		8.2		30.5		89.2	25.0	6.1	6.1	6.2		7			
IM7	Rainy	Moderate	12:28	8.1	Middle	4.1	0.1	85	26.3	26.3	8.2	8.2	30.6	30.6	88.8	88.8	6.0		9.1	10.0	6	7	821331	806814
			0	2.1		4.1	0.1	90	26.3	_5.0	8.2		30.6	25.0	88.8	23.0	6.0		9.2	. 510	7			
					Bottom	7.1	0.2	81	26.3	26.3	8.2	8.2	30.7	30.7	89.3	89.4	6.1	6.1	14.6		7		1	
			1		Dottoin	7.1	0.2	81	26.3	20.0	8.2	0.2	30.7		89.4		6.1	0	14.9	1	7			1

DA: Depth-Averaged

Calm: Small or no wave; Moderate: Between calm and rough; Rough : White capped or rougher

Water Quality Monitoring

Water Quality Monitoring Results on 11 October 22 durina Mid-Ebb Tide

Water Quali	ity Monite	oring Resu	lts on		11 October 22	during Mid-	Ebb lide	;																
Monitoring	Weather	Sea	Sampling	Water	Sampling Dep	th (m)	Current Speed	Current	Water Te	emperature (°C)	1	pН	Salin	nity (ppt)		aturation (%)	Disso Oxy		Turbidity	/(NTU)	Suspende (mg		Coordinate HK Grid	Coordinate HK Grid
Station	Condition	Condition	Time	Depth (m)	Sampling Dep		(m/s)	Direction	Value	Average	Value	Average	Value	Average	Value	Average	Value	DA	Value	DA	Value	DA	(Northing)	(Easting)
					Surface	1.0	0.2	73	26.8	26.8	8.2	8.2	32.5	32.5	93.4	93.5	6.2		5.6		12			
					Gundee	1.0	0.2	78	26.8	20.0	8.2	0.2	32.6	02.0	93.6	00.0	6.2	6.3	5.6		11			
IM10	Fine	Moderate	12:07	7.2	Middle	3.6	0.1	83	26.8	26.8	8.2	8.2	32.7	32.7	94.4	94.5	6.3	0.0	6.1	6.3	10	12	822261	809835
						3.6	0.1	84	26.8		8.2		32.7		94.5		6.3		6.1		12			
					Bottom	6.2	0.1	85	26.8	26.8	8.3	8.3	32.7	32.7	95.3	95.5	6.3	6.4	7.1	_	12			
						6.2	0.1	82	26.8		8.3		32.7		95.6		6.4		7.2		12			
					Surface	1.0 1.0	0.2	75 68	27.2 27.2	27.2	8.2 8.2	8.2	32.1 32.1	32.1	92.7 92.8	92.8	6.2 6.2		2.4 2.5	-	11 12			
						3.6	0.2	91	27.2		8.2		32.1		92.0		6.2	6.2	3.8	-	12			
IM11	Fine	Moderate	12:17	7.2	Middle	3.6	0.2	85	27.2	27.2	8.2	8.2	32.2	32.2	93.6	93.4	6.2		3.8	3.6	12	12	821512	810550
						6.2	0.2	104	27.2		8.2		32.2		94.5		6.3		4.7	-	12			
					Bottom	6.2	0.2	104	27.2	27.2	8.2	8.2	32.2	32.2	96.3	95.4	6.4	6.4	4.7	-	11			
						1.0	0.2	93	27.2		8.1		32.5		89.4		5.9		5.4	<u> </u>	11			
					Surface	1.0	0.2	95	27.3	27.3	8.1	8.1	32.5	32.5	89.5	89.5	5.9		5.4	-	11			
						3.9	0.2	78	27.3		8.1		32.5		89.8		5.9	5.9	5.8	1	11			
IM12	Fine	Moderate	12:21	7.8	Middle	3.9	0.2	73	27.3	27.3	8.1	8.1	32.5	32.5	90.1	90.0	6.0		5.8	5.8	10	11	821157	811535
					Detter	6.8	0.2	92	27.3	07.0	8.1	0.4	32.5	00.5	91.5	00.4	6.0	0.4	6.2	1	10			
					Bottom	6.8	0.2	91	27.3	27.3	8.2	8.1	32.5	32.5	92.7	92.1	6.1	6.1	6.2	1	11			
					Curtons	1.0	0.1	25	26.9	20.0	8.1	8.1	31.8	31.8	87.0	87.2	5.8		6.1	1	10			
					Surface	1.0	0.0	31	26.9	26.9	8.1	8.1	31.8	31.8	87.4	87.2	5.8	5.8	6.1		11			
SR1A	Fine	Moderate	12:40	5.8	Middle	2.9	0.0	20	-	-	-	-	-	_	•	_	-	5.0	-	6.6	-	10	819978	812653
ONTA	1 1110	Woderate	12.40	5.0	Middle	2.9	0.1	26	-		-		-		-	_	-		-	0.0	-	10	013370	012000
					Bottom	4.8	0.0	52	26.9	26.9	8.1	8.1	31.9	31.9	87.7	87.8	5.9	5.9	7.2		10			
					Bottom	4.8	0.0	46	26.8	20.0	8.1	0.1	31.9	01.0	87.9	0110	5.9	0.0	7.2	<u> </u>	10			
					Surface	1.0	0.2	44	27.3	27.3	8.1	8.1	32.3	32.3	94.2	96.1	6.2		3.4	_	11			
						1.0	0.2	38	27.3		8.1		32.4		98.0		6.5	6.4	3.5	_	12			
SR2	Fine	Moderate	12:51	5.0	Middle	-	0.2	35	-	-	-	-	-	-	-		-	-	-	3.9	-	11	821470	814161
						-	0.3	35	-		-		-		-		-		-	_	-			
					Bottom	4.0	0.3	36	27.1	27.2	8.1	8.1	32.5	32.5	100.1	100.9	6.6	6.7	4.2	_	11			
						4.0	0.3	33	27.2		8.1		32.4		101.7		6.7		4.3	┿━━━	10			
					Surface	-	0.1	83	26.6	26.6	8.1 8.1	8.1	29.7 29.7	29.7	88.8 88.8	88.8	6.0		5.1	-	6			
						1.0 4.6	0.2	88 69	26.6 26.5		8.1						6.0 6.1	6.1	5.1 7.6	-				
SR3	Rainy	Moderate	12:22	9.2	Middle	4.6	0.1	65	26.5	26.5	8.2	8.2	29.9 30.0	29.9	89.5 89.7	89.6	6.1		7.9	8.1	8	7	822135	807573
						8.2	0.1	82	26.3		8.2		30.0		90.9		6.2		11.5	-	8			
					Bottom	8.2	0.1	84	26.4	26.4	8.2	8.2	30.4	30.4	91.0	91.0	6.2	6.2	11.7	-	7			
i						1.0	0.0	70	26.4		8.2		31.1		92.9		6.3		6.6	<u>+</u>	9			
					Surface	1.0	0.0	70	26.4	26.4	8.2	8.2	31.1	31.1	92.9	92.9	6.3		6.6	1	8			
						4.4	-	84	26.3		8.2		31.2		92.2		6.2	6.3	8.6	1	8			
SR4A	Rainy	Moderate	13:24	8.7	Middle	4.4	0.0	87	26.3	26.3	8.2	8.2	31.2	31.2	92.2	92.2	6.2		8.8	8.3	8	8	817198	807798
					Detterr	7.7	0.0	85	26.3	20.0	8.2	0.0	31.2	24.0	92.5	00.0	6.3	~ ~	9.8	1	8			
					Bottom	7.7	0.0	86	26.3	26.3	8.2	8.2	31.2	31.2	92.6	92.6	6.3	6.3	9.8	1	8			
ļ					Surface	1.0	-	-	27.3	27.3	8.1	8.1	32.3	22.2	94.4	94.9	6.3		7.7	Т	10			
					Surface	1.0	-	-	27.2	21.3	8.1	ö. I	32.3	32.3	95.3	94.9	6.3	6.3	7.8	1	12			
SR8	Fino	Moderate	12:26	5.0	Middle	-	-	-	-		-		-	_	-		-	0.3	-	7.9	-	11	820403	811641
ono	Fine	wouerate	12.20	5.0	widule	-	-	-	-	-	-	-	-		•		-		-	1.9	-		020403	011041
					Bottom	4.0	-	-	27.1	27.2	8.1	8.1	32.3	32.3	97.0	97.5	6.4	6.5	8.0]	11			
ļ					Dottom	4.0	-	-	27.2	21.2	8.1	0.1	32.2	52.5	98.0	31.3	6.5	0.0	8.1		10			

DA: Depth-Averaged

Water Quality Monitoring

Water Quality Monitoring Results on 11 October 22 during Mid-Flood Tide

Water Qua	ity wonite	bring Resu	its on		11 October 22	during Mid-	F100a 11	ae																
Monitoring	Weather	Sea	Sampling	Water	Sampling Dep	th (m)	Current Speed	Current	Water Te	emperature (°C)		pН	Salin	ity (ppt)		aturation (%)	Disso Oxyg		Turbidity	(NTU)	Suspender (mg/		Coordinate HK Grid	Coordinate HK Grid
Station	Condition	Condition	Time	Depth (m)	Sampling Dep		(m/s)	Direction	Value	Average	Value	Average	Value	Average	Value	Average	Value	DA	Value	DA	Value	DA	(Northing)	(Easting)
					Curtana	1.0	0.4	25	26.5	26.5	8.2	8.2	31.8	31.8	91.3	01.0	6.1		9.7		15			
					Surface	1.0	0.4	30	26.5	20.5	8.2	8.2	31.8	31.8	91.2	91.3	6.1	6.1	9.8		14			
C1	Claudu	Moderate	08:02	0.0	Middle	4.1	0.5	16	26.5	26.5	8.2	8.2	31.8	31.8	91.1	91.2	6.1	0.1	11.4	10.1	13	14	815619	804270
C1	Cloudy	Moderate	00.02	8.2	IVIIQUIE	4.1	0.5	16	26.5	20.5	8.2	0.2	31.8	31.0	91.2	91.2	6.1		11.0	10.1	14	14	013019	004270
					Bottom	7.2	0.5	57	26.5	26.5	8.2	8.2	31.8	31.8	91.9	92.0	6.2	6.2	9.2		12			
					Bollom	7.2	0.5	55	26.5	20.5	8.2	0.2	31.8	31.0	92.0	92.0	6.2	0.2	9.5		14			
					Surface	1.0	0.4	2	26.5	26.5	8.1	8.1	29.8	29.8	88.5	88.6	6.0		6.4		13			
					Suilace	1.0	0.4	1	26.5	20.5	8.1	0.1	29.8	29.0	88.6	00.0	6.0	6.1	6.7		14			
C2	Cloudy	Moderate	09:06	11.3	Middle	5.7	0.5	351	26.3	26.3	8.1	8.1	30.2	30.2	88.9	89.0	6.1	0.1	9.7	8.5	8	11	825663	806966
02	Cloudy	Moderate	00.00	11.0	Middle	5.7	0.5	344	26.3	20.0	8.1	0.1	30.2	00.2	89.0	00.0	6.1		9.6	0.0	9		020000	000000
					Bottom	10.3	0.5	342	26.3	26.3	8.1	8.1	30.3	30.2	89.8	90.0	6.1	6.1	9.6		10			
						10.3	0.5	341	26.3		8.1		30.2		90.1		6.1		8.9		9			
					Surface	1.0	0.5	252	27.3	27.3	8.0	8.0	32.7	32.7	85.4	85.4	5.6		6.5		12			
						1.0	0.5	253	27.3		8.0		32.7		85.4		5.6	5.6	6.6		11			
C3	Fine	Moderate	08:30	9.4	Middle	4.7	0.5	273	27.3	27.3	8.0	8.0	32.7	32.7	85.5	85.5	5.6		7.6	7.4	13	12	822129	817806
						4.7	0.5	276 274	27.3		8.0		32.7		85.5		5.7		7.6		12			
					Bottom	8.4 8.4	0.5	274	27.3 27.3	27.3	8.0 8.0	8.0	32.7 32.7	32.7	85.6 85.8	85.7	5.7 5.7	5.7	8.0 8.1	-	13 12			
						1.0	0.3	207	26.3				31.0				-		12.7		12			
					Surface	1.0	0.3	30	26.2	26.3	8.2 8.2	8.2	31.0	31.0	90.9 90.9	90.9	6.2 6.2		12.7		15			
						3.5	0.3	18	26.2		8.2		31.1		91.0		6.2	6.2	13.2		15			
IM1	Cloudy	Moderate	08:17	7.0	Middle	3.5	0.3	18	26.2	26.2	8.2	8.2	31.1	31.1	91.0	91.0	6.2		13.3	13.2	14	14	818358	806456
					2.4	6.0	0.3	40	26.2		8.2		31.1				6.2		13.9		13			
					Bottom	6.0	0.3	35	26.2	26.2	8.2	8.2	31.1	31.1	90.9 90.9	90.9	6.2	6.2	13.7		13			
					Surface	1.0	0.4	21	26.2	26.2	8.2	8.2	30.9	30.9	90.0 90.0	90.0	6.1		12.0		13			
					Sunace	1.0	0.3	13	26.2	20.2	8.2	8.2	30.9	30.9	90.0	90.0	6.1	6.1	12.1		12			
IM2	Cloudy	Moderate	08:22	7.3	Middle	3.7	0.3	1	26.2	26.2	8.2	8.2	30.9	30.9	89.9	89.9	6.1	0.1	12.1	11.5	13	14	819165	806232
IIVIZ	Cloudy	Moderate	00.22	1.5	Wilddie	3.7	0.3	8	26.2	20.2	8.2	0.2	30.9	50.5	89.9	03.3	6.1		12.1	11.5	12	14	013105	000232
					Bottom	6.3	0.3	37	26.2	26.2	8.2	8.2	30.9	30.9	91.4	91.5	6.2	6.2	10.6		15			
					Bottom	6.3	0.3	40	26.2	20.2	8.2	0.2	30.9	00.0	91.5	0110	6.2	0.2	10.3		16			
					Surface	1.0	0.3	358	26.3	26.3	8.1	8.1	30.4	30.4	88.6 88.6	88.6	6.0		9.7	1	15			
						1.0	0.3	354	26.3		8.1	-	30.4				6.0	6.0	9.8	l	16			
IM7	Cloudy	Moderate	08:42	8.5	Middle	4.3	0.3	4	26.3	26.3	8.1	8.1	30.4	30.4	88.8	88.8	6.0	ļ	14.2	12.6	13	14	821338	806811
						4.3	0.3	359	26.3		8.1		30.4		88.8		6.0		14.6	4	13			
					Bottom	7.5	0.3	356	26.3	26.3	8.1	8.1	30.4 30.4	30.4	90.0 90.2	90.1	6.1	6.1	13.6	4	13			
						7.5	0.3	352	26.3		8.1		30.4		90.2		6.1		13.5		14			

DA: Depth-Averaged

Calm: Small or no wave; Moderate: Between calm and rough; Rough : White capped or rougher

Water Quality Monitoring

Water Quality Monitoring Results on 11 October 22 during Mid-Flood Tide

Image: base base base base base base base base		
Salahi Condition Time Day (ma) Condition Value Average Value Value Value Valu	Coordinate HK Grid	Coordinate HK Grid
Image: boom of the section o	(Northing)	(Easting)
Into Fine 029 021 Midia 10 03 031 221 222 221 231 030 032 030 </td <td>1</td> <td></td>	1	
Image Image <th< td=""><td></td><td></td></th<>		
Image: brain	822245	809831
Image: bolic		
M11 Fine Moderate 00.24 8.2 Surface 1.0 0.4 277 7.2 2.7.2 6.1 6.1 3.25 3.2.5 91.2 91.4 0.0 6.1 6.1 3.25 91.6 91.2 91.4 0.0 6.1 6.1 3.25 92.7 91.6 0.1 6.1 6.1 3.25 92.7 91.6 0.1 6.1 6.1 7.2 91.6		
Image: binomic line b	'	───
M11 Fine Moderate 09:24 8.2 Midele 4.1 0.4 264 27.2 27.2 8.1 1.1 32.5 32.5 32.7 30.7 6.1 1.7 7.5 7.6 11 <		
M11 Fine Moderate 00:24 8.2 Mode 4.1 0.4 250 27.2 21.2 8.1 8.1 22.5 32.5 93.2 93.0 6.2 7.6 1.6 1.2 1.2 1.4 1.4 1.2 1.4 <th1.4< th=""> <th1.4< th=""> <th1.4< th=""></th1.4<></th1.4<></th1.4<>		
Image: bolic	821506	810527
Image: bolic		
M12 Fine Moderate 08:18 7.6 Surface 10 0.5 287 27.2 27.2 8.1 8.1 32.5 32.6 32.7 32.7 32.7 32.7 32.7 32.7 32.7 32.7 32.7 32.7 32.7 32.7 32.7 32.7 <th< td=""><td></td><td></td></th<>		
IM12 Fine Moderate 06:16 Contract 100 0.5 281 27.2 27.4 8.1 6.1 32.5 92.5 92.6		
IM12 Fine Moderate 09:18 7.6 Middle 3.8 0.4 227 27.2 27.2 8.1 8.1 32.5 32.5 93.4 93.4 93.6 6.2 0.2 8.0 8.0 9.1 93.4 <th< td=""><td></td><td></td></th<>		
IM12 Fine Moderate 05:18 7.6 Middle 3.8 0.4 292 27.2 27.2 8.1 8.1 3.2 3.2.4 9.1.1 9.3.6 6.2 8.1 9.2 9.1.5 9.2.5 9.2.5 9.2.5 9.1.5 9.2.7 8.1 9.2.7 8.1 9.2.7 9.1.5 9.2.7 9.1.5 9.2.7 9.1.5 9.2.7 9.1.5 9.2.7 9.1.5 9.2.7 9.1.5 9.2.7 9.1.5 9.2.7 9.1.5 9.2.7 9.1.5 9.2.7 9.1.5 9.2.7 9.1.5 9.2.7 9.1.5 9.2.7 9.1.5 9.2.7 9.1.5 9.2.7 9.1.5 9.2.7 9.1.5 9.2.7 9.1.5 9.2.7 9.1.5 9.1.7 9.2.7 6.3.7 9.2.7		
Image: bolic boli	821139	811513
Image: bolic		
SR1A Fine Moderate 06:57 4.0 Surface 1.0 0.1 211 2.6 2.0 0.0 211 -		
SR1A Fine Moderate 08:57 4.0 Middle 01.0 0.1 211 26.6 8.0 3.0 0.0 211 26.6 8.0 3.0 0.0 211 26.6 7.0 6.0 7.0 6.0 7.0	1	
SR1A Fine Moderate 08:57 4.0 Middle 2.0 0.1 211 - <		
$ \ \ \ \ \ \ \ \ \ \ \ \ \ \ \ \ \ \ \$	819978	812663
SR2 Fine Moderate 08:49 9.2 Surface 1.0 0.1 233 26.6 26.5 8.1 8.1 31.6 31.6 31.6 101.7 6.8 0.5 7.1 12 SR2 Fine Moderate 08:45 Surface 1.0 0.1 248 27.3 27.3 8.0 8.0 32.7 32.7 85.3 85.6 5.6 7.6	013370	012003
SR2 Fine Moderate 08:45 4.4 10.0 0.1 243 26.6 7.7 10.8 10.8 10.8 10.8 10.8 10.8 10.8 10.8 10.8 10.8 10.8 10.8 10.8 10.8 10.8 27.3 85.3 80.8 25.7 85.3 85.3 85.3 65.6 56.6 <th< td=""><td></td><td></td></th<>		
SR2 Fine Moderate 08:45 4.4 1.0 0.1 249 27.3 21.3 8.0 0.5 32.7 32.7 85.3 $0.5.7$ $56.$ $56.$ $76.$	<u> </u>	
SR2 Fine Moderate 08:45 4.4 1.0 0.1 249 27.3 6.0 32.7 65.3 5.6 5.6 7.6		
SR2 Fine Moderate 08:45 4.4 Middle - 0.1 257 - - <th< td=""><td></td><td></td></th<>		
$ \begin{array}{c c c c c c c c c c c c c c c c c c c $	821456	814173
$ \begin{array}{ c c c c c c c c c c c c c c c c c c c$		
$ \begin{array}{c c c c c c c c c c c c c c c c c c c $		
$ SR3 Cloudy Moderate 08:49 9.2 Middle 4.6 0.4 328 26.5 26.3 \\ \hline Middle 4.6 0.4 327 26.3 \\ \hline 8.1 8.1 8.1 30.2 \\ \hline 8.1 8.1 30.2 \\ \hline 30.2 30.2 89.7 6.1 \\ \hline 9.5 6.1 6.1 \\ \hline 12.1 \\ \hline 12.8 \\ \hline 13.4 \\ \hline 10 \\ \hline 1$	 '	┢────
$\begin{array}{c c c c c c c c c c c c c c c c c c c $		
$\begin{array}{c c c c c c c c c c c c c c c c c c c $		
$ \begin{array}{ c c c c c c c c c c c c c c c c c c c$	822146	807583
BOILDITI 8.2 0.5 331 26.2 20.4 8.2 30.5 90.5 90.5 90.5 90.6 6.2 13.5 13 No 0.0 1.0 0.0 178 26.1 26.1 26.1 30.7 30.7 90.6 90.6 6.2 13.5 13 SP40 Cloudy Moderate 0.743 8.8 Middle 4.4 0.0 201 26.1 26.1 8.1 8.1 30.7 30.7 90.6 6.2 6.2 14 12 SP40 Cloudy Moderate 0.743 8.8 Middle 4.4 0.0 201 26.1 26.1 8.1 8.1 30.7 30.7 90.5 6.2 6.2 14 12 12 13 13 14 12 14 12 13 13 14 12 14 12 14 12 14 12 14 12 14 12 14 12 14 12 14 12 14 12 14 14 14		
$\begin{array}{c c c c c c c c c c c c c c c c c c c $		
SP4A Cloudy Moderate 07/43 8.8 Middle 4.4 0.0 201 26.1 8.1 8.1 30.7 30.7 90.6 6.2 12.0 12.5 13 13	<u>+</u>	+
SP4A Cloudy Mederate 07:43 8.8 Middle 4.4 0.0 201 26.1 26.1 26.1 8.1 8.1 8.1 30.7 20.7 90.5 0.05 6.2 6.2 6.2 14.5 12.5 13 13	1	
	'	
314A Cloudy Wouldiale 07.43 0.6 Wildlife 4.4 0.1 194 26.1 20.1 8.1 0.1 30.7 90.5 80.3 6.2 14.7 12.3 12	817175	807795
	1	
Bottom 7.8 0.0 171 26.1 26.1 26.1 8.0 8.0 30.6 90.5 90.5 6.2 6.2 11.6 13	1	
Surfage 1.0 27.2 27.2 8.1 8.4 32.1 20.2 96.3 05.5 6.4 7.1 12	1	
Surface 1.0 - - 27.2 27.2 8.1 32.2 96.5 6.4 6.4 7.1 12	1	
SR8 Fine Moderate 09:14 5.6 Middle	820376	811615
SR0 Fine Moderate 09:14 5.0 Middle - <td>020310</td> <td>011015</td>	020310	011015
Bottom 4.6 27.0 27.0 8.1 8.1 32.3 32.2 99.1 99.8 6.6 6.7 8.0 11	1	
A: Depth-Averaged	'	

DA: Depth-Averaged

Water Quality Monitoring Results on 13 October 22 during Mid-Ebb Tide

Water Qual	ity Monite	oring Resu	its on		13 October 22	during Mid-	EDD IIDE																
Monitoring	Weather	Sea	Sampling	Water	Sampling De	oth (m)	Current Speed	Current	Water Te	emperature (°C)	pН	S	Salinity (pp	Dt) D	O Saturation (%)	Disso Oxy	olved /gen	Turbidity	(NTU)	Suspende (mg/		Coordinate HK Grid	Coordinate HK Grid
Station	Condition	Condition	Time	Depth (m)	Sampling De	pur (m)	(m/s)	Direction	Value	Average	Value Aver	age Va	lue Aver	age Va	lue Average	Value	DA	Value	DA	Value	DA	(Northing)	(Easting)
					Surface	1.0	0.2	222	26.8	26.8	8.3 8.	34		4 92	2.7 92.5	6.1		6.3		4			
					Sunace	1.0	0.2	228	26.7	20.0	8.3 8.3	34	1.5	.4 92	2.3	6.1	6.1	6.9		5			
C1	Rainy	Moderate	14:20	8.0	Middle	4.0	0.1	189	26.7	26.7	8.3 8.	34			91.9	6.1	0.1	9.5	8.7	4	5	815631	804248
01	reality	woderate	14.20	0.0	Wilddie	4.0	0.1	195	26.7	20.7	8.3 8.3	34	l.6	.0 9	1.9	6.1		9.8	0.7	4	5	013031	004240
					Bottom	7.0	0.2	187	26.7	26.7	8.3 8.	34		6 92	2.3 92.4	6.1	6.1	9.8		5			
					Dottom	7.0	0.1	187	26.7	20.7	8.3 8.	34	l.6			6.1	0.1	9.7		5			
					Surface	1.0	0.1	350	26.5	26.5	8.3 8.	32		7 92	2.4 92.5	6.2		3.6		4			
					Guilace	1.0	0.1	343	26.5	20.5	8.3 8.	32	2.7	. 92	2.5	6.2	6.2	3.7		5			
C2	Rainy	Moderate	13:10	11.0	Middle	5.5	0.0	350	26.5	26.5	8.3 8.	33			2.5 92.4	6.2	0.2	7.4	8.4	5	5	825690	806952
02	reality	woderate	13.10	11.0	Wilddie	5.5	0.0	345	26.5	20.5	8.3	33	3.4	92	2.3	6.2		8.4	0.4	5	5	023030	000332
					Bottom	10.0	0.1	348	26.4	26.4	8.3 8.	, 33		.9 93	2.1 92.2	6.1	6.1	13.5		5			
					Boltom	10.0	0.1	350	26.4	20.4	8.3 8.3	33	3.9			6.1	0.1	13.6		6			
					Surface	1.0	0.2	89	27.0	27.0	8.2 8.	, 31		.5 8	7.5 87.6	5.9		1.0		6			
					Sunace	1.0	0.2	90	26.9	27.0	8.2 0.	31	.5	.5 8	7.7	5.9	6.0	1.1		7			
C3	Fine	Moderate	14:13	8.2	Middle	4.1	0.2	75	26.9	26.9	8.2 8.	31	.5 31.	E 89	9.2 9.6 89.4	6.0	0.0	1.8	1.8	5	6	822122	817788
03	Fille	woderate	14.15	0.2	INIQUIE	4.1	0.2	75	26.9	20.9	8.2 0.	31	.5	.5 89	0.6	6.0		1.7	1.0	6	0	022122	01//00
					Bottom	7.2	0.2	63	26.9	26.9	8.2 8.	31	.5 31.	ے 9	91.7	6.1	6.2	2.7		5			
					Bollom	7.2	0.3	60	26.9	20.9	8.2 0.	31	.5	.5 92	2.2	6.2	0.2	2.7		5			
					Surface	1.0	0.1	168	26.5	26.5	8.3 8.3	34	1.1 34.	.1 92	92.2	6.1		8.1		5			
					Sunace	1.0	0.1	160	26.5	20.5	8.3 0.	34	l.1 34.	. 92	2.1 92.2	6.1	6.1	8.1		5			
IM1	Rainy	Moderate	14:02	7.3	Middle	3.7	0.1	185	26.4	26.4	8.3 8.	34		2 92	2.2 92.3	6.1	0.1	8.2	7.8	4	5	818356	806447
IIVI I	Rainy	woderate	14.02	7.5	Middle	3.7	0.1	190	26.4	20.4	8.3 0.	34	1.2 34.	.2 92	92.3	6.1		7.8	1.0	5	5	010000	000447
					Bottom	6.3	0.0	185	26.4	26.4	8.3 8.	34		.2 92	2.8 92.9	6.2	6.2	7.3		5			
					Dottom	6.3	0.0	186	26.4	20.4	8.3 0.	34	1.2	.2 92	2.9	6.2	0.2	7.4		4			
					Surface	1.0	0.1	119	26.6	26.6	8.4 8.	34		0 96	6.9 96.8	6.4		4.8		4			
					Sunace	1.0	0.1	116	26.6	20.0	8.4 0.	34	1.0 34.	.0 90	90.0 6.7	6.4	6.4	4.8		5			
IM2	Rainy	Moderate	13:57	7.6	Middle	3.8	0.0	112	26.4	26.4	8.3 8.	34	1.1 34.	1 94	1.5 94.5	6.3	0.4	6.1	5.7	5	5	819193	806230
IIVIZ	Rainy	woderate	13.57	7.0	Middle	3.8	0.0	112	26.4	20.4	8.3 0.	34	l.1 34.	. 94	1.4 94.5	6.3		6.2	5.7	5	5	019193	000230
					Bottom	6.6	0.1	108	26.4	26.4	8.3 8.	34	l.1 34.	1 94	4.4 94.5	6.3	6.3	6.1		5			
					DOLLOIN	6.6	0.1	102	26.4	20.4	8.3 0.	34	l.1 34.	. 94	1.6	6.3	0.5	6.1		5			
					Surface	1.0	0.1	90	26.6	26.6	8.3 8.	33		9	3.1 93.0	6.2		2.6		4			
					Sunace	1.0	0.1	82	26.6	20.0	8.3 8.	33	3.1	.0 92	2.8	6.2	6.2	2.6	1	5			
IM7	Rainy	Moderate	13:37	7.9	Middle	4.0	0.1	97	26.4	26.4	8.3 8.	33		7 9		6.1	0.2	3.6	5.5	5	4	821325	806845
11117	Rainy	NUCLEI ALE	13.37	1.9	IVIIQUIE	4.0	0.1	104	26.4	20.4	8.3 8.	33	3.8 33.	.' 9'	1.5	6.1]	3.6	5.5	4	4	021323	000045
					Pottom	6.9	0.2	62	26.4	26.4	8.2 8.	33	3.8 33.	。 93	3.7 93.9	6.2	6.3	10.1	1	4			
					Bottom	6.9	0.2	67	26.4	20.4	8.2 8.	33		.0 94	8.7 93.9	6.3	0.3	10.6	1	4			1

DA: Depth-Averaged

Calm: Small or no wave; Moderate: Between calm and rough; Rough : White capped or rougher

Water Quality Monitoring Results on 13 October 22 during Mid-Ebb Tide

Water Qua	lity Monit	oring Resu	lts on		13 October 22	during Mid-	Ebb Tide	e																
Monitoring	Weather	Sea	Sampling	Water	Compline Dee	He ()	Current Speed	Current	Water Te	emperature (°C)		pН	Salin	nity (ppt)		aturation (%)	Disso Oxyg		Turbidity	(NTU)	Suspender (mg/		Coordinate	Coordinate
Station	Condition	Condition	Time	Depth (m)	Sampling Dep	(m)	(m/s)	Direction	Value	Average	Value	Average	Value	Average	Value	Average	Value	DA	Value	DA	Value	DA	HK Grid (Northing)	HK Grid (Easting)
					Surface	1.0	0.1	24	26.4	26.4	8.2	8.2	31.0	31.0	86.4	86.4	5.8		3.2		5			
					Sunace	1.0	0.2	19	26.4	20.4	8.2	0.2	31.0	51.0	86.3	00.4	5.8	5.9	3.2		6			
IM10	Fine	Moderate	13:11	7.0	Middle	3.5	0.1	34	26.4	26.4	8.2	8.2	31.0	31.0	86.4	86.5	5.9	5.5	4.3	4.3	6	6	822249	809853
	1 1110	modorato		1.0		3.5	0.1	26	26.4	20.1	8.2	0.2	31.0	0110	86.5	00.0	5.9		4.3		6	Ũ	0222.10	000000
					Bottom	6.0	0.1	22	26.4	26.4	8.2	8.2	31.0	31.0	86.7 86.7	86.7	5.9	5.9	5.4		8			
						6.0	0.1	23	26.4	-	8.2	_	31.0				5.9		5.5		7			
					Surface	1.0	0.0	27	26.5	26.5	8.2	8.2	31.1	31.1	86.6 86.7	86.7	5.8		3.0		6			
						1.0	0.1	34	26.5		8.2		31.1				5.9	5.9	3.1		7			
IM11	Fine	Moderate	13:16	8.8	Middle	4.4	0.1	57	26.5	26.5	8.3 8.3	8.3	31.1	31.1	87.3 87.4	87.4	5.9 5.9		4.4	4.4	6	6	821505	810546
						4.4 7.8	0.0	52 65	26.5 26.5		8.3		31.1 31.1		87.4 87.7		5.9 5.9		4.5 5.7	-	6			
					Bottom	7.8	0.0	67	26.5	26.5	8.3	8.3	31.1	31.1	88.2	88.0	6.0	6.0	5.7	-	5			
						1.0	0.0	73	26.6		8.2		31.1		90.1		6.1		4.4		5			
					Surface	1.0	0.1	66	26.5	26.6	8.2	8.2	31.1	31.1	90.3	90.2	6.1		4.4		6			
						3.9	0.1	65	26.5		8.2		31.1		91.0		6.1	6.1	4.7	-	6			
IM12	Fine	Moderate	13:25	7.8	Middle	3.9	0.1	62	26.5	26.5	8.2	8.2	31.1	31.1	91.3	91.2	6.2		4.8	4.8	5	5	821142	811530
						6.8	0.1	107	26.5		8.2		31.0		93.3		6.3		5.2		5			
					Bottom	6.8	0.1	107	26.5	26.5	8.2	8.2	31.0	31.0	94.1	93.7	6.4	6.4	5.1	-	4			
						1.0	0.0	32	26.3		8.2		30.6		90.1		6.1		2.6		4			
					Surface	1.0	0.0	26	26.3	26.3	8.2	8.2	30.6	30.6	90.1	90.1	6.1		2.5		5			
SR1A	F 1	Madaaata	10.10	4.0	Madalla	2.3	0.0	31	-		-		-		-		-	6.1	-	~ 4	-	-	040070	040050
SRIA	Fine	Moderate	13:46	4.6	Middle	2.3	0.1	26	-	-	-	-	-	-	-	-	-		-	3.1	-	5	819976	812653
					Bottom	3.6	0.0	33	26.2	26.2	8.2	8.2	30.6	30.6	91.0	91.0	6.2	6.2	3.6		6			
					Bollom	3.6	0.1	26	26.2	20.2	8.2	0.2	30.6	30.0	91.0	91.0	6.2	0.2	3.6		5			
					Surface	1.0	0.2	65	26.6	26.6	8.2	8.2	30.9	30.9	92.9	93.1	6.3		2.8		5			
					Sunace	1.0	0.2	65	26.6	20.0	8.2	0.2	30.9	50.9	93.2	93.1	6.3	6.3	2.8		5			
SR2	Fine	Moderate	13:56	5.8	Middle	-	0.2	46	-	_	-		-		-		-	0.5	-	3.3	-	6	821486	814172
0112	1 1110	moderate	10.00	0.0	Wilddie	-	0.2	48	-		-		-		-		-		-	0.0	-	0	021400	014172
					Bottom	4.8	0.2	67	26.6	26.6	8.2	8.2	31.0	31.0	96.2	96.2	6.5	6.5	3.9		6			
						4.8	0.2	71	26.6		8.2		31.0		96.2		6.5		3.9		6			
					Surface	1.0	0.1	55	26.6	26.6	8.4	8.4	32.8	32.8	93.2	93.2	6.2		4.7		6			
						1.0	0.1	53	26.6		8.4	_	32.8		93.2		6.2	6.2	4.8		5			
SR3	Rainy	Moderate	13:31	9.2	Middle	4.6	0.0	30	26.5	26.5	8.4	8.4	33.1	33.2	93.3	93.3	6.2		5.6	7.5	4	4	822160	807573
						4.6	0.1	22	26.5		8.4		33.2		93.3		6.2		5.6	-	4			
					Bottom	8.2	0.1	28	26.4	26.4	8.4 8.4	8.4	33.8 33.8	33.8	93.4 93.5	93.5	6.2	6.2	12.0		4 3			
						8.2	0.1	24	26.4								6.2		12.3					
					Surface	1.0	0.0	61 54	26.5 26.5	26.5	8.2 8.2	8.2	34.1 34.2	34.1	93.8 93.7	93.8	6.2 6.2		6.8 7.1	-	5			
						4.5	0.0	57	26.5		8.2		34.2		93.4		6.2	6.2	8.7		5			
SR4A	Rainy	Moderate	14:39	9.0	Middle	4.5	0.0	52	26.5	26.5	8.2	8.2	34.2	34.2	93.4	93.5	6.2		8.9	8.4	6	6	817208	807821
			1		_	8.0	0.0	54	26.4		8.3		34.2		94.4		6.3		9.5	1	6			
					Bottom	8.0	0.0	52	26.4	26.4	8.3	8.3	34.2	34.2	94.6	94.5	6.3	6.3	9.5	1	7			
			1	1		1.0	-	-	26.7		8.2		30.9		90.8		6.1		3.1	İ	4			
			1		Surface	1.0	-	-	26.7	26.7	8.2	8.2	30.9	30.9	90.8	90.8	6.1	_	3.1		5			
0.50			10.05			-	-	-	-		-		-		-		-	6.1	-	1	-	_		o / / oo -
SR8	Fine	Moderate	13:29	5.6	Middle	-	-	-	-	-	-	-	-		-	1 -	-		-	3.8	-	5	820397	811626
					D - ''	4.6	-	-	26.6	00.0	8.2	0.0	30.9	00.0	91.6	00 -	6.2	0.0	4.6		5			
					Bottom	4.6	-	-	26.6	26.6	8.2	8.2	30.9	30.9	95.3	93.5	6.4	6.3	4.5	1	6			
			1				1		20.0		0.2	1	00.0	1	00.0		0			1	~			

Water Quality Monitoring Water Quality Monitoring Results on 13 October 22 during Mid-Flood Tide

Nater Qual	ity Monit	oring Resu	Its on		13 October 22	during Mid-	Flood Ti	de																
Monitoring	Weather	Sea	Sampling	Water	Sampling De	oth (m)	Current Speed	Current	Water Te	emperature (°C)		pН	Salin	iity (ppt)		aturation (%)	Disso Oxyg		Turbidity	/(NTU)	Suspende (mg/		Coordinate HK Grid	Coordina HK Grid
Station	Condition	Condition	Time	Depth (m)	Sampling De	pui (iii)	(m/s)	Direction	Value	Average	Value	Average	Value	Average	Value	Average	Value	DA	Value	DA	Value	DA	(Northing)	(Easting
					Surface	1.0	0.4	36	26.5	26.5	8.1	8.1	34.5	34.5	92.1	92.1	6.1		11.2		6			
					Sunace	1.0	0.4	40	26.5	20.5	8.1	0.1	34.5	54.5	92.1	92.1	6.1	6.1	11.3		4			
C1	Claudu	Madavata	09:07	0.0	Middle	4.1	0.4	33	26.5	26.5	8.1	8.1	34.5	34.5	92.2	92.3	6.1	6.1	9.8	10.3	5	6	815621	80422
C1	Cloudy	Moderate	09:07	8.2	wilddie	4.1	0.4	33	26.5	20.0	8.1	8.1	34.5	34.5	92.3	92.3	6.1	Ī	9.3	10.3	6	6	813021	80422
					Dettern	7.2	0.4	40	26.5	26.5	8.1	0.4	34.5	24.5	92.8	93.0	6.2	6.2	10.0		6			
					Bottom	7.2	0.5	46	26.5	20.0	8.1	8.1	34.5	34.5	92.8 93.1	93.0	6.2	6.2	10.3		6			
					Curface	1.0	0.4	354	26.5	26.5	8.1	8.1	32.0	32.0	91.1	91.1	6.1		3.8		3			
					Surface	1.0	0.4	353	26.5	20.0	8.1	0.1	32.0 32.0	32.0	91.1 91.1	91.1	6.1	6.1	4.0		4			
C2	Cloudy	Modoroto	10:11	12.1	Middle	6.1	0.4	351	26.4	26.4	8.1	8.1	32.1	32.1	90.6 90.5	90.6	6.1	0.1	3.4	5.9	4	4	825678	80696
02	Cioudy	Moderate	10.11	12.1	Middle	6.1	0.4	355	26.4	20.4	8.1	0.1	32.1	32.1	90.5	90.6	6.1		3.5	5.9	5	4	023070	00090
					Bottom	11.1	0.4	334	26.4	26.4	8.1	0.1	32.2	32.2	89.6	89.6	6.0	6.0	10.6		5			
					Bollom	11.1	0.4	337	26.4	20.4	8.1	8.1	32.2	32.2	89.6 89.6	69.0	6.0	6.0	10.3		5			
					Surface	1.0	0.5	254	26.1	26.1	7.9	7.9	30.4	30.4	87.4	87.6	6.0		5.2		4			
					Sunace	1.0	0.5	247	26.1	20.1	7.9	7.9	30.4	30.4	87.7	07.0	6.0	6.0	5.2	1	5			
C3	Fine	Moderate	08:59	9.2	Middle	4.6	0.5	261	26.1	26.1	7.9	7.9	30.4	30.4	88.5	88.5	6.0	0.0	6.3	6.2	5	5	822093	81781
05	1 1110	Woderate	00.55	5.2	Middle	4.6	0.5	268	26.1	20.1	7.9	1.5	30.4	50.4	88.5	00.5	6.0		6.4	0.2	5	5	022033	01701
					Bottom	8.2	0.5	244	26.1	26.1	7.9	7.9	30.4	30.4	90.3 90.8	90.6	6.2	6.2	7.0		7			
					Bottom	8.2	0.4	248	26.1	20:1	7.9	1.0	30.4	00.4		00.0	6.2	0.2	6.9		6			
					Surface	1.0	0.2	31	26.3	26.3	8.1	8.1	34.1	34.1	92.5 92.5	92.5	6.2		9.6		4			
						1.0	0.2	36	26.3	20.0	8.1	0.1	34.1	0		02.0	6.2	6.2	9.6		5			
IM1	Cloudy	Moderate	09:23	6.9	Middle	3.5	0.3	26	26.3	26.3	8.1	8.1	34.2	34.2	92.0	92.0	6.1	0.2	11.2	10.8	5	5	818363	80647
	,					3.5	0.3	23	26.3		8.1		34.2		92.0		6.1		11.3		5	-		
					Bottom	5.9	0.2	354	26.3	26.3	8.1	8.1	34.3	34.3	92.8 92.9	92.9	6.2	6.2	11.6		5			
						5.9	0.3	358	26.3		8.1		34.3				6.2	•••	11.6		4			
					Surface	1.0	0.2	6	26.3	26.3	8.2 8.2	8.2	33.8	33.8	92.2 92.2	92.2	6.2	-	8.1		4			
						1.0	0.3	0	26.3				33.8			_	6.2	6.2	8.2	_	5			
IM2	Cloudy	Moderate	09:29	8.1	Middle	4.1	0.3	358	26.2	26.2	8.1	8.1	34.0	34.0	91.9	91.9	6.1	-	10.1	10.7	4	5	819172	80624
	,					4.1	0.3	357	26.2		8.1		34.0		91.9		6.1		10.8	_	4			
					Bottom	7.1	0.3	16	26.2	26.2	8.1	8.1	33.9	33.9	91.6	91.6	6.1	6.1	13.3	-	5			
						7.1	0.3	9	26.2		8.1		33.9		91.6		6.1		13.5		5			
					Surface	1.0	0.3	345	26.4	26.4	8.1 8.1	8.1	32.7 32.8	32.7	89.1 89.0	89.1	6.0	ŀ	3.5	4	5			
						1.0	0.3	349	26.4		-						6.0	6.0	3.5	4	6			
IM7	Cloudy	Moderate	09:46	8.5	Middle	4.3 4.3	0.2	8	26.3 26.3	26.3	8.1 8.1	8.1	33.1 33.2	33.1	89.0 89.1	89.1	6.0 6.0	ŀ	4.4 4.6	5.5	5	5	821347	80681
						4.3														4	-			
					Bottom	7.5	0.3	345 339	26.2 26.2	26.2	8.2 8.2	8.2	34.0 34.0	34.0	89.9 89.9	89.9	6.0 6.0	6.0	8.4 8.8	4	5			
						7.5	0.2	339	26.2		8.2		34.0		89.9		ь.0		8.8		4			

DA: Depth-Averaged

Water Quality Monitoring Water Quality Monitoring Results on

13 October 22 during Mid-Flood Tide

Water Qual	lity Monite	oring Resu	lts on		13 October 22	during Mid-	Flood Ti	de																
Monitoring	Weather	Sea	Sampling	Water	Sampling Dep	oth (m)	Current Speed	Current	Water Te	emperature (°C)		pН	Salin	ity (ppt)	DO S	aturation (%)	Disso Oxy	olved /gen	Turbidity	(NTU)	Suspended (mg/l		Coordinate HK Grid	Coordinate HK Grid
Station	Condition	Condition	Time	Depth (m)	Camping Dop		(m/s)	Direction	Value	Average	Value	Average	Value	Average	Value	Average	Value	DA	Value	DA	Value	DA	(Northing)	(Easting)
					Surface	1.0	0.4	305	26.0	26.0	8.2	8.2	30.8	30.8	90.8	90.9	6.2		6.8		5			
					Gundoe	1.0	0.3	302	26.0	20.0	8.2	0.2	30.8	00.0	91.0	00.0	6.2	6.2	6.7		5			
IM10	Fine	Moderate	09:42	9.0	Middle	4.5	0.4	307	26.0	26.0	8.2	8.2	30.7	30.7	91.6	91.7	6.2	0.2	7.2	7.3	6	6	822234	809837
	1 110	modorato	00.12	0.0	madio	4.5	0.4	313	26.0	20.0	8.2	0.2	30.7	00.1	91.8	0	6.3		7.2		5	Ũ	022201	000001
					Bottom	8.0	0.4	301	26.0	26.0	8.2	8.2	30.7	30.7	93.3 94.1	93.7	6.4	6.4	8.1		6			
						8.0	0.5	294	26.0		8.2		30.7				6.4		8.0		7			
					Surface	1.0	0.5	275	26.1	26.1	8.2	8.2	30.7	30.7	90.2	90.3	6.1		7.5		5			
						1.0	0.5	270	26.1		8.2		30.7		90.3		6.2	6.2	7.6		4			
IM11	Fine	Moderate	09:37	9.2	Middle	4.6	0.5	293	26.1	26.1	8.2	8.2	30.7	30.7	90.8	90.9	6.2		8.6	8.4	5	5	821505	810558
						4.6	0.4	294	26.1		8.2		30.7		90.9		6.2		8.6		5			
					Bottom	8.2	0.4	278	26.1	26.1	8.2	8.2	30.7	30.7	96.0	96.4	6.5	6.6	9.1	_	6			
						8.2	0.4	284	26.1		8.2		30.7		96.7		6.6		9.1		5			
					Surface	1.0	0.5	272	26.1	26.1	8.2	8.2	30.7	30.7	89.5	89.6	6.1		6.6	_	5			
						1.0	0.5	274	26.1		8.2		30.7		89.7		6.1	6.1	6.5	_	4			
IM12	Fine	Moderate	09:32	8.0	Middle	4.0	0.5	280	26.1	26.1	8.2	8.2	30.7	30.7	90.1	90.3	6.1		7.3	7.3	6	6	821176	811537
						4.0	0.5	285	26.1		8.2		30.7		90.5		6.2		7.2	_	5			
					Bottom	7.0	0.5	285	26.1	26.1	8.2 8.2	8.2	30.7	30.7	91.9 95.9	93.9	6.3	6.4	8.0		7			
						7.0	0.5	280	26.1				30.7				6.5		8.1		6			
					Surface	1.0	0.1	183	26.1	26.1	8.1	8.1	30.5	30.5	89.2	89.4	6.1		6.2		6			
						1.0	0.1	187	26.1		8.1		30.5		89.5		6.1	6.1	6.2		6			
SR1A	Fine	Moderate	09:11	5.2	Middle	2.6 2.6	0.0	181 186	-	-	-	-	-	-	-	-	-		-	6.6	-	6	819983	812662
						4.2	- 0.1	207	- 26.1		-								- 7.1	-	- 5			
					Bottom	4.2	0.1	207	26.1	26.1	8.1 8.1	8.1	30.5 30.5	30.5	92.0 93.2	92.6	6.3 6.4	6.4	7.1	-	5			
						1.0	0.1	250	26.1				30.5				5.9		6.1		6			
					Surface	1.0	0.2	256	26.1	26.1	7.9 7.9	7.9	30.5	30.5	86.5 86.6	86.6	5.9		6.0		7			
						-	0.1	260	- 20.1		-		-		-		-	5.9	-		-			
SR2	Fine	Moderate	09:00	5.2	Middle	-	0.1	265	-	-	-	-	-	-	-	-	-		-	6.6		6	821471	814180
						4.2	0.1	203	26.1		7.9		30.5		86.9		5.9		7.2		5			
					Bottom	4.2	0.2	244	26.1	26.1	7.9	7.9	30.5	30.5	87.0	87.0	5.9	5.9	7.2		6			
						1.0	0.3	348	26.5		8.1		32.5		89.6		6.0		4.1		5			
					Surface	1.0	0.4	345	26.5	26.5	8.1	8.1	32.6	32.6	89.6	89.6	6.0		4.2		4			
						4.6	0.4	323	26.4		8.1		33.1		89.7		6.0	6.0	5.4		4			
SR3	Cloudy	Moderate	09:53	9.2	Middle	4.6	0.4	323	26.4	26.4	8.1	8.1	33.2	33.1	89.8	89.8	6.0		5.5	5.2	5	5	822164	807583
					_	8.2	0.4	358	26.4		8.1		33.2		90.7		6.1		5.8		5			
					Bottom	8.2	0.4	0	26.4	26.4	8.1	8.1	33.3	33.2	90.9	90.8	6.1	6.1	5.9		4			
						1.0	0.0	199	26.2		8.1		33.6		90.7		6.1		4.8		5			
					Surface	1.0	0.0	196	26.2	26.2	8.1	8.1	33.6	33.6	90.7	90.7	6.1		4.9		5			
	<u>.</u>					4.4	0.0	215	26.2		8.1		33.8		90.4		6.0	6.1	5.9		6	_		
SR4A	Cloudy	Moderate	08:46	8.8	Middle	4.4	0.1	219	26.2	26.2	8.1	8.1	33.9	33.9	90.4	90.4	6.0	1	6.1	6.6	6	6	817198	807802
					Dellara	7.8	0.1	182	26.2	00.0	8.1	0.4	34.1	04.4	90.6	00.7	6.1		9.1	1	6			
					Bottom	7.8	0.1	185	26.2	26.2	8.1	8.1	34.1	34.1	90.7	90.7	6.1	6.1	9.1		6			
				-	0	1.0	-	-	26.0	20.0	8.2		30.7	20.7	94.7	04.0	6.5		5.7		6			
					Surface	1.0	-	-	26.0	26.0	8.2	8.2	30.7	30.7	95.0	94.9	6.5	0-	5.7		5			
000	Eler-	Maderete	00.00	4.0	N.4: -1 -11 -	-	-	-	-		-	1	-		-	1	-	6.5	-		-	<u> </u>	000000	044000
SR8	Fine	Moderate	09:28	4.8	Middle	-	-	-	-	-	-	1 -	-	1 -	-	- 1	-	1	-	6.2	-	6	820398	811622
					Dettern	3.8	-	-	26.0	20.0	8.2	0.0	30.7	20.7	96.8	07.4	6.6	6.7	6.8		6			
					Bottom	3.8	-	-	26.0	26.0	8.2	8.2	30.7	30.7	98.0	97.4	6.7	6.7	6.8	1	7			
									-		· · · · · ·	-			-	· · · · · · · · · · · · · · · · · · ·	-	_						

DA: Depth-Averaged

Water Quality Monitoring Water Quality Monitoring Results on

15 October 22 during Mid-Ebb Tide

water Quar	ity wonit	oring Resu	its on		15 October 22	during Mid-																		
Monitoring	Weather	Sea	Sampling	Water	0 1 -		Current Speed	Current	Water Te	emperature (°C)		pН	Salir	nity (ppt)	DO S	Saturation (%)	Disso Oxy		Turbidity	(NTU)	Suspende (mg/		Coordinate	Coordinate
Station	Condition	Condition	Time	Depth (m)	Sampling Dep	oth (m)	(m/s)	Direction	Value	Average	Value	Average	Value	Average	Value	1	Value	DA	Value	DA	Value	DA	HK Grid (Northing)	HK Grid (Easting)
						1.0	0.1	203	26.4		8.3		31.1		97.2		6.6		2.9	1	6			
					Surface	1.0	0.1	200	26.4	26.4	8.3	8.3	31.1	31.1	97.2	97.2	6.6		2.9	-	5			
						3.7	0.0	201	26.4		8.2		31.4		95.0		6.4	6.5	6.1	1	4	_		
C1	Rainy	Moderate	15:38	7.4	Middle	3.7	0.0	195	26.4	26.4	8.2	8.2	31.5	31.4	94.7	94.9	6.4		6.3	6.8	5	5	815636	804250
					Dattern	6.4	0.1	210	26.4	26.4	8.2	8.2	31.9	31.9	90.5	90.5	6.1	6.1	11.3		5			
					Bottom	6.4	0.1	207	26.4	20.4	8.2	8.2	31.9	31.9	90.5 90.5	90.5	6.1	6.1	11.3		4			
					Surface	1.0	0.1	346	26.2	26.2	8.2	8.2	29.5	29.5	90.7	90.7	6.2		3.8		5			
					Sunace	1.0	0.1	352	26.2	20.2	8.2	0.2	29.5	29.5	90.6	90.7	6.2	6.1	3.8		6			
C2	Rainy	Moderate	14:19	11.8	Middle	5.9	0.1	333	26.1	26.1	8.1	8.1	29.6	29.6	87.6	87.6	6.0	0.1	5.8	5.4	6	6	825701	806931
02	ташу	Woderate	14.15	11.0	IVIIGUIE	5.9	0.1	327	26.1	20.1	8.1	0.1	29.6	29.0	87.5	07.0	6.0		6.1	5.4	7	0	023701	000931
					Bottom	10.8	0.1	2	26.2	26.2	8.1	8.1	29.7	29.7	88.4 88.8	88.6	6.1	6.1	6.7		6			
					Bottom	10.8	0.2	6	26.2	20.2	8.1	0.1	29.7	20.1		00.0	6.1	0.1	6.5		7			
					Surface	1.0	0.0	68	27.4	27.4	8.2	8.2	34.1	34.1	85.9	85.9	5.6		1.4		6			
					edilaco	1.0	0.1	66	27.4		8.2	0.2	34.1	0	85.9	00.0	5.6	5.6	1.5		5			
C3	Sunny	Rough	15:47	12.6	Middle	6.3	0.0	88	27.3	27.3	8.2	8.2	34.1	34.1	84.5	84.6	5.5		1.8	2.0	5	5	822119	817817
						6.3	-	90	27.3		8.2		34.1		84.6		5.6		1.8		5	-		
					Bottom	11.6	0.0	101	27.2	27.2	8.2	8.2	34.1	34.1	83.9 84.1	84.0	5.5	5.5	2.9	_	4			
						11.6	0.0	100	27.2		8.2	-	34.1				5.5		2.9		5			
					Surface	1.0	0.1	102	26.3	26.3	8.2 8.2	8.2	30.5	30.5	96.5 96.5	96.5	6.6		4.2	_	6			
						1.0	0.1	100	26.3				30.5				6.6	6.6	4.2	_	6			
IM1	Rainy	Moderate	15:20	6.8	Middle	3.4 3.4	0.0	102 102	26.3 26.3	26.3	8.2 8.2	8.2	30.8 30.8	30.8	95.1 95.1	95.1	6.5 6.5		4.3 4.3	6.3	6	7	818361	806454
						5.8	0.0	102	26.3										4.3	-	8			
					Bottom	5.8	0.1	127	26.3	26.3	8.2 8.2	8.2	31.3 31.3	31.3	93.6 93.6	93.6	6.3 6.3	6.3	10.4	-	8			
						1.0	0.0	69	26.3		8.2		30.7				6.3		5.8		7			
					Surface	1.0	0.0	76	26.3	26.3	8.2	8.2	30.7	30.7	93.4 93.2	93.3	6.3		5.9	-	6			
						3.5	-	66	26.1		8.2		31.0		90.6		6.2	6.3	8.4	-	8			
IM2	Rainy	Moderate	15:12	7.0	Middle	3.5	-	69	26.1	26.1	8.2	8.2	31.0	31.0	90.6	90.6	6.2		8.4	8.7	6	8	819171	806251
						6.0	0.0	64	26.0		8.3		31.2		91.9		6.2		11.9	-	10			
					Bottom	6.0	0.0	61	26.0	26.0	8.3	8.3	31.2	31.2	91.9	91.9	6.3	6.3	11.6	-	11			
					. <i>i</i>	1.0	0.0	58	26.4		8.2		29.6				6.4		2.1	İ.	3			
					Surface	1.0	0.0	64	26.4	26.4	8.2	8.2	29.6	29.6	93.2 93.2	93.2	6.4		2.1	1	4			
11.47	Delay		44.40	7.0	N 41-1-11-	3.9	0.1	55	26.3	00.0	8.2		30.0	00.0	92.6	00.0	6.3	6.4	2.4	1	4		004000	000045
IM7	Rainy	Moderate	14:46	7.8	Middle	3.9	0.0	56	26.3	26.3	8.2	8.2	30.0	30.0	92.5	92.6	6.3		2.5	3.1	4	4	821362	806815
					Datter	6.8	0.1	49	26.2	20.2	8.2	0.0	31.0	24.0	91.7	04.7	6.2	~ ~	4.7	1	5			
					Bottom	6.8	0.1	43	26.2	26.2	8.2	8.2	31.0	31.0	91.7	91.7	6.2	6.2	4.8	1	4			

DA: Depth-Averaged

Calm: Small or no wave; Moderate: Between calm and rough; Rough : White capped or rougher

Water Quality Monitoring Water Quality Monitoring Results on

15 October 22 during Mid-Ebb Tide

Water Qua	lity Monit	oring Resu	its on		15 October 22	during Mid-	Ebb lide	•																
Monitoring	Weather	Sea	Sampling	Water	Sampling Dep	th (m)	Current Speed	Current	Water Te	emperature (°C)	1	pН	Salir	nity (ppt)		aturation (%)	Disso Oxy		Turbidity	(NTU)	Suspende (mg		Coordinate HK Grid	Coordinate HK Grid
Station	Condition	Condition	Time	Depth (m)	Gamping Dep		(m/s)	Direction	Value	Average	Value	Average	Value	Average	Value	Average	Value	DA	Value	DA	Value	DA	(Northing)	(Easting)
					Surface	1.0	0.1	331 326	26.9 26.9	26.9	8.2 8.2	8.2	33.2 33.2	33.2	95.0 95.0	95.0	6.3 6.3		1.7 1.7		6			
						4.6	0.1	331	26.9		8.2		33.2		95.0		6.3	6.3	2.1		6			
IM10	Sunny	Rough	14:18	9.1	Middle	4.6	0.1	323	26.9	26.9	8.2	8.2	33.2	33.2	94.5	94.5	6.3		2.1	2.3	7	7	822250	809850
					Bottom	8.1	0.1	336	26.7	26.7	8.2	8.2	33.2	33.2	91.9	91.9	6.1	6.1	3.0		8			
					Dottom	8.1	0.1	337	26.7	20.1	8.2	0.2	33.2	00.2	91.9	01.0	6.1	0.1	3.2		7			
					Surface	1.0	0.1	310	26.9	26.9	8.2	8.2	33.3	33.3	93.7	93.7	6.2		6.1		5			
						1.0 4.5	0.1	311	26.9		8.2		33.3		93.7		6.2	6.2	6.1		5			
IM11	Sunny	Rough	14:34	8.9	Middle	4.5	0.1	312 313	26.9 26.9	26.9	8.2 8.2	8.2	33.3 33.3	33.3	93.6 93.5	93.6	6.2 6.2		2.0	3.4	6 6	6	821482	810531
						7.9	0.1	298	26.9		8.2		33.3		93.5		6.3		2.0		6			
					Bottom	7.9	0.1	298	26.8	26.8	8.2	8.2	33.3	33.3	94.5	94.5	6.3	6.3	2.2		7			
						1.0	0.1	352	26.9		8.2		33.4		92.9		6.2		2.1		7			
					Surface	1.0	0.1	348	26.9	26.9	8.2	8.2	33.4	33.4	92.9	92.9	6.2		2.1		8			
1140	0	Danak	44.00		M dalla	4.1	0.1	353	26.9	00.0	8.2		33.4	00.4	92.6	00.7	6.1	6.2	1.9		5	•	004444	044500
IM12	Sunny	Rough	14:39	8.2	Middle	4.1	0.0	346	26.9	26.9	8.2	8.2	33.4	33.4	92.7	92.7	6.1		2.0	2.0	5	6	821141	811530
					Bottom	7.2	0.0	5	26.9	26.9	8.2	8.2	33.4	33.4	92.4	92.5	6.1	6.1	2.0		4			
					Bollom	7.2	0.0	0	26.9	26.9	8.2	0.2	33.4	33.4	92.5	92.5	6.1	0.1	2.1		4			
					Surface	1.0	0.0	13	26.9	27.0	8.2	8.2	33.3	33.3	96.6	96.7	6.4		1.4		4			
					Guilace	1.0	0.0	7	27.0	27.0	8.2	0.2	33.3	55.5	96.8	30.7	6.4	6.4	1.5		6			
SR1A	Sunny	Moderate	15:05	5.2	Middle	2.6	0.0	15	-	-	-	-	-		-		-	0. 1	-	1.8	-	5	819970	812665
	· · · · · · · · · · · · · · · · · ·					2.6	0.0	10	-		-		-		-		-		-		-			
					Bottom	4.2	0.0	23	26.9	26.9	8.2	8.2	33.3	33.3	95.5	95.6	6.3	6.3	2.0		4			
						4.2	0.0	28	26.9		8.2		33.3		95.6		6.3		2.1		5			1
					Surface	1.0	0.0	39 32	27.0 27.0	27.0	8.2 8.2	8.2	33.4 33.4	33.4	95.1 95.1	95.1	6.3 6.3		3.4 3.4		4			
						-	0.1	28	- 27.0		- -		- 33.4		- 95.1		-	6.3	-		-			
SR2	Sunny	Rough	15:16	5.8	Middle	-	0.0	28	-	-	-	-	-	-	-	-	-		-	5.1	-	5	821486	814173
						4.8	0.1	70	26.9		8.2		33.4		92.7		6.1		6.8		6			
					Bottom	4.8	0.0	62	26.9	26.9	8.2	8.2	33.4	33.4	92.7	92.7	6.1	6.1	6.8		6			
						1.0	0.0	42	26.2		8.2		29.8		89.7		6.1		3.7		4			
					Surface	1.0	0.1	43	26.2	26.2	8.2	8.2	29.9	29.8	89.7	89.7	6.1		3.8		4			
000	Deine	Madanata	44.00		M dalla	4.6	0.0	39	26.1	00.4	8.2		30.3	00.0	89.6	00.0	6.1	6.1	4.6		5	•	000400	007575
SR3	Rainy	Moderate	14:38	9.2	Middle	4.6	0.1	46	26.1	26.1	8.2	8.2	30.3	30.3	89.6	89.6	6.1		4.6	6.3	6	6	822132	807575
					Bottom	8.2	0.0	18	26.1	26.1	8.2	8.2	30.9	30.9	92.6	92.7	6.3	6.3	10.7		8			
					Bollom	8.2	0.1	22	26.1	20.1	8.2	0.2	30.9	30.9	92.7	92.1	6.3	0.5	10.6		6			
					Surface	1.0	0.0	68	26.4	26.4	8.2	8.2	30.8	30.8	98.6	98.6	6.7		4.4		7			
					Guildoo	1.0	0.0	63	26.4	20.4	8.2	0.2	30.8	00.0	98.6	00.0	6.7	6.7	4.4		7			
SR4A	Rainy	Moderate	15:59	9.0	Middle	4.5	0.0	68	26.4	26.4	8.2	8.2	30.9	30.9	97.5	97.5	6.6		4.7	4.8	7	7	817197	807826
	,					4.5	0.0	67	26.4		8.2	-	30.9		97.4		6.6		4.7		8			
					Bottom	8.0	0.0	54	26.4	26.4	8.2 8.2	8.2	31.0	31.0	96.3	96.3	6.5	6.5	5.1		7			
				1		8.0	0.0	50	26.4				31.0		96.3		6.5		5.4		8			
					Surface	1.0	-	-	27.0 27.0	27.0	8.2 8.2	8.2	33.2 33.2	33.2	96.4 96.3	96.4	6.4 6.4		2.0 2.0		4			
						-	-	-	- 27.0		8.2		- 33.2		90.3		- 0.4	6.4	2.0		-			
SR8	Sunny	Moderate	14:43	5.1	Middle	-		-	-	-	-	-	-		-		-		-	1.9	-	4	820368	811621
						4.1	_	-	26.9		8.2		33.3		94.4		6.3		1.8		4			
					Bottom	4.1	-	-	26.9	26.9	8.2	8.2	33.3	33.3	94.5	94.5	6.3	6.3	1.8	1	4			
A: Dopth Avo	1				1		1		20.0		0.2		00.0	1	04.0	1	0.0		1.0					

DA: Depth-Averaged

Water Quality Monitoring

Water Quality Monitoring Results on 15 October 22 during Mid-Flood Tide

Water Qual	ity Monite	oring Resu	lts on		15 October 22	during Mid-	Flood I	de																
Monitoring	Weather	Sea	Sampling	Water	Sampling De	nth (m)	Current Speed	Current	Water Te	emperature (°C)		pН	Salir	nity (ppt)		aturation (%)	Disso Oxy		Turbidity	(NTU)	Suspende (mg/		Coordinate HK Grid	Coordinate HK Grid
Station	Condition	Condition	Time	Depth (m)	Sampling De	ptri (m)	(m/s)	Direction	Value	Average	Value	Average	Value	Average	Value	Average	Value	DA	Value	DA	Value	DA	(Northing)	(Easting)
					Surface	1.0	0.3	23	26.2	26.2	8.2	8.2	30.6	30.6	94.0	93.9	6.4		4.2		4			
					Sullace	1.0	0.3	18	26.2	20.2	8.2	0.2	30.6	30.0	94.0 93.8	93.9	6.4	6.3	4.3		4			
C1	Cloudy	Rough	10:29	8.4	Middle	4.2	0.3	28	26.2	26.2	8.2	8.2	31.3	31.3	91.6	91.6	6.2	0.5	10.8	9.5	6	6	815603	804241
C1	Cloudy	Rough	10.25	0.4	WILCOLE	4.2	0.4	25	26.2	20.2	8.2	0.2	31.3	51.5	91.6	91.0	6.2		10.9	9.5	7	0	813003	004241
					Bottom	7.4	0.3	21	26.2	26.2	8.2	8.2	31.4	31.4	94.7	94.7	6.4	6.4	13.5		7			
					Bollom	7.4	0.3	15	26.2	20.2	8.2	0.2	31.4	51.4	94.7	54.7	6.4	0.4	13.5		6			
					Surface	1.0	0.3	345	26.2	26.2	8.1	8.1	29.5	29.5	91.2 91.1	91.2	6.2		3.6		6			
					Gunace	1.0	0.3	341	26.2	20.2	8.1	0.1	29.5	23.5		31.2	6.2	6.2	3.6		5			
C2	Cloudy	Rough	11:59	11.5	Middle	5.8	0.2	0	26.1	26.1	8.1	8.1	29.5	29.5	88.7 88.6	88.7	6.1	0.2	5.1	5.1	6	6	825684	806963
02	cicuaj	riougn		1110	madio	5.8	0.2	4	26.1	2011	8.1	0.1	29.5	20.0		00	6.1		5.2	0.1	6	U	020001	000000
					Bottom	10.5	0.3	357	26.2	26.2	8.1	8.1	29.6	29.6	88.4 88.4	88.4	6.1	6.1	6.5		7			
						10.5	0.2	355	26.2		8.1		29.6				6.1		6.7		8			
					Surface	1.0	0.4	256 249	27.2 27.2	27.2	8.3 8.3	8.3	33.7 33.7	33.7	89.4 89.4	89.4	5.9 5.9		1.8 1.8		6 5			
						6.0	0.4	249	27.2				33.7				5.9 5.7	5.8	1.8		5 5			
C3	Sunny	Moderate	10:32	11.9	Middle	6.0	0.4	259	27.0	27.0	8.2 8.2	8.2	33.8	33.8	86.6 86.6	86.6	5.7		1.1	1.7		5	822113	817823
						10.9	0.4	248	27.0		8.3		33.9				5.6		2.3		4			
					Bottom	10.9	0.5	249	27.1	27.1	8.3	8.3	33.9	33.9	84.8 84.8	84.8	5.6	5.6	2.4		3			
						1.0	0.2	9	26.2		8.2		30.9				6.4		6.3		6			
					Surface	1.0	0.2	15	26.2	26.2	8.2	8.2	30.9	30.9	94.0 93.9	94.0	6.4		6.3		7			
IM1	Claudu	Moderate	10:49	C 4	Middle	3.2	0.2	24	26.1	26.1	8.2	8.2	31.1	31.1	93.8	93.8	6.4	6.4	7.4	7.5	8	8	818358	806437
IIVI I	Cloudy	Moderate	10:49	6.4	Widdle	3.2	0.2	27	26.1	20.1	8.2	8.2	31.1	31.1	93.8	93.8	6.4		7.4	7.5	7	8	818358	806437
					Bottom	5.4	0.1	0	26.1	26.1	8.2	8.2	31.3	31.3	94.5 94.7	94.6	6.4	6.4	8.6		11			
					Dottom	5.4	0.1	359	26.1	20.1	8.2	0.2	31.3	51.5		34.0	6.4	0.4	8.9		10			
					Surface	1.0	0.2	5	26.2	26.2	8.2	8.2	30.8	30.8	94.4 94.3	94.4	6.4		4.2		4			
					Canado	1.0	0.1	2	26.2	2012	8.2	0.2	30.8	00.0		0	6.4	6.4	4.2		4			
IM2	Cloudy	Moderate	10:58	7.5	Middle	3.8	0.1	348	26.0	26.0	8.2	8.2	31.1	31.1	94.1	94.1	6.4		8.1	7.8	5	5	819169	806229
	5					3.8	0.1	348	26.0		8.2		31.1		94.1		6.4		8.1		6			
					Bottom	6.5	0.2	3	26.0	26.0	8.2	8.2	31.1	31.1	95.3 95.5	95.4	6.5	6.5	11.0	-	6			
						6.5	0.2	2 339	26.0		8.2		31.1				6.5		11.1		,			
					Surface	1.0	0.1	339	26.3 26.3	26.3	8.2 8.2	8.2	29.5 29.6	29.5	90.8 90.6	90.7	6.2 6.2		2.3 2.4	-	4			
						4.3	0.1	336	26.3		8.2		29.6				6.2	6.2	3.2	-	4			
IM7	Cloudy	Moderate	11:30	8.6	Middle	4.3	0.1	340	26.1	26.1	8.2	8.2	29.8	29.8	89.5 89.6	89.6	6.1		3.2	3.7	5	5	821352	806828
						7.6	0.1	337	26.1		8.2		30.9				6.3		5.7		6			
					Bottom	7.6	0.1	339	26.1	26.1	8.2	8.2	30.9	30.9	92.5 92.7	92.6	6.3	6.3	5.7	1	5			
			1			1.0	0.1	000	20.1		0.2		00.0		02.1		0.0		0.1	1	, v			1

DA: Depth-Averaged

Calm: Small or no wave; Moderate: Between calm and rough; Rough : White capped or rougher

Water Quality Monitoring

Water Quality Monitoring Results on 15 October 22 during Mid-Flood Tide

vater Qual	ity Monite	oring Resu	its on		15 October 22	during Mid-	Flood Ti	de																
Monitoring	Weather	Sea	Sampling	Water	Compliant Day	ath (m)	Current Speed	Current	Water Te	emperature (°C)		pН	Salir	nity (ppt)	DO S	aturation (%)	Disso Oxy		Turbidity	(NTU)	Suspender (mg/		Coordinate	Coordinate
Station	Condition	Condition	Time	Depth (m)	Sampling Dep	otn (m)	(m/s)	Direction	Value	Average	Value	Average	Value	Average	Value	Average	Value	DA	Value	DA	Value	DA	HK Grid (Northing)	HK Grid (Easting)
					Surface	1.0	0.3	313	26.9	26.9	8.2	8.2	33.3	33.3	94.4	94.4	6.3		1.6	Ì	4			
					Guilace	1.0	0.2	318	26.9	20.5	8.2	0.2	33.3	00.0	94.3	34.4	6.3	6.3	1.6		3			
IM10	Sunny	Moderate	11:57	8.9	Middle	4.5	0.2	284	26.7	26.7	8.2	8.2	33.3	33.3	93.3	93.3	6.2	0.0	3.0	2.9	4	4	822236	809836
-	,		-			4.5	0.2	288	26.7	-	8.2	-	33.3		93.3		6.2		3.0		4			
					Bottom	7.9	0.3	292	26.7	26.7	8.2 8.2	8.2	33.3	33.3	92.9 92.9	92.9	6.2	6.2	4.2		4			
						7.9 1.0	0.3	288 289	26.7 26.8				33.3				6.2 6.3		4.3 2.9		5 6			
					Surface	1.0	0.2	289	26.8	26.8	8.2 8.2	8.2	33.4 33.4	33.4	94.1 94.1	94.1	6.3		2.9		5			
						4.2	0.2	290	26.7		8.2		33.4		94.1		6.2	6.3	3.2		6			
IM11	Sunny	Moderate	11:42	8.3	Middle	4.2	0.3	290	26.7	26.7	8.2	8.2	33.4	33.4	94.1	94.1	6.2		3.2	3.5	4	5	821508	810567
						7.3	0.3	260	26.7		8.2		33.4		85.2		5.6		4.6		4			
					Bottom	7.3	0.3	262	26.7	26.7	8.2	8.2	33.4	33.4	85.2	85.2	5.6	5.6	4.6		4			
						1.0	0.3	274	26.9		8.2		33.3		91.8		6.1		3.2		8			
					Surface	1.0	0.3	277	26.9	26.9	8.2	8.2	33.3	33.3	91.8	91.8	6.1		3.2		7			
11440	0	Madamata	44.05	7.0	NAL-L-II-	3.9	0.4	293	26.7	00.7	8.2		33.3	00.0	91.1		6.1	6.1	5.3		6	-	004444	044540
IM12	Sunny	Moderate	11:35	7.8	Middle	3.9	0.3	287	26.7	26.7	8.2	8.2	33.3	33.3	91.1	91.1	6.1		5.4	5.1	7	7	821141	811512
					Bottom	6.8	0.3	295	26.6	20.0	8.2	8.2	33.3	22.2	91.1	91.2	6.1	6.1	6.9		6			
					Bottom	6.8	0.3	293	26.6	26.6	8.2	8.2	33.3	33.3	91.2	91.2	6.1	6.1	6.7		6			
					Surface	1.0	0.0	180	26.9	26.9	8.2	8.2	33.2	33.2	97.7	97.7	6.5		2.6		4			
					Sullace	1.0	0.0	173	26.9	20.9	8.2	0.2	33.2	33.Z	97.6	97.7	6.5	6.5	2.5		5			
SR1A	Sunny	Calm	11:04	4.1	Middle	2.1	0.1	169	-	-	-		-	_	-		-	0.5	-	3.1	-	4	819976	812666
U.U.U.	Conny	Califi	11.04		middle	2.1	0.1	165	-		-		-		-		-		-	0.1	-	-	010070	012000
					Bottom	3.1	-	168	26.9	26.9	8.2	8.2	33.3	33.3	98.3	98.3	6.5	6.5	3.6		3			
						3.1	0.0	173	26.9		8.2		33.3		98.3		6.5		3.6		4			
					Surface	1.0	0.1	276	26.8	26.8	8.2	8.2	33.3	33.3	97.3	97.3	6.4		2.8		4			
						1.0	0.1	280	26.8		8.2		33.4		97.3		6.4	6.4	2.8		4			
SR2	Sunny	Moderate	10:51	4.7	Middle	-	0.1	283	-	-	-	-	-		-		-		-	3.4	-	4	821444	814188
						-	0.1	282	-									-	-		-			
					Bottom	3.7 3.7	0.0	245	26.8	26.8	8.2 8.2	8.2	33.3 33.3	33.3	91.3 91.3	91.3	6.1 6.1	6.1	4.1 4.1		3			
						1.0	0.0	238 354	26.8 26.3										4.1		4			
					Surface	1.0	0.2	354	26.3	26.3	8.1 8.1	8.1	29.4 29.5	29.4	92.1 92.0	92.1	6.3 6.3		1.8		4 4			
						4.5	0.2	357	26.1		8.2		29.8		89.7		6.1	6.2	3.4		3			
SR3	Cloudy	Rough	11:38	8.9	Middle	4.5	0.2	353	26.1	26.1	8.2	8.2	29.8	29.8	89.8	89.8	6.2		3.5	3.2	4	4	822149	807562
						7.9	0.2	339	26.1		8.2		30.2		92.1		6.3		4.3		4			
					Bottom	7.9	0.2	336	26.1	26.1	8.2	8.2	30.2	30.2	92.2	92.2	6.3	6.3	4.4		3			
						1.0	0.0	237	26.3		8.5		31.0		94.8		6.4		6.3		7			
					Surface	1.0	0.1	233	26.3	26.3	8.5	8.5	31.0	31.0	94.8	94.8	6.4		6.3		6			
05.44	<u>.</u>		10.07			4.5	0.0	245	26.2		8.5		31.1		92.4		6.3	6.4	7.6		7		o / 700 /	
SR4A	Cloudy	Moderate	10:07	9.0	Middle	4.5	0.1	240	26.2	26.2	8.5	8.5	31.1	31.1	92.2	92.3	6.3		7.6	7.6	6	6	817201	807788
					Battom	8.0	0.0	221	26.2	26.2	8.5	8.5	31.1	31.1	91.6	91.6	6.2	6.2	8.7	1	6			
					Bottom	8.0	0.0	227	26.2	20.2	8.5	0.0	31.1	31.1	91.6	91.0	6.2	0.2	8.8	1	5			
					Surface	1.0	-	-	26.8	26.8	8.2	8.2	33.0	33.0	95.2	95.2	6.3		1.8		6			
					Sullace	1.0	-	-	26.8	20.0	8.2	0.2	33.0	33.0	95.2	9 3 .2	6.3	6.3	1.9]	7			
SR8	Sunny	Calm	11:26	4.8	Middle	-	-	-	-		-		-		-		-	0.5	-	2.1	-	6	820371	811631
OINO	Sunny	Cann	11.20	4.0	INIQUIS	-	-	-	-	-	-	-	-	-	-	_	-		-	2.1	-	U	520511	011001
					Bottom	3.8	-	-	26.8	26.8	8.2	8.2	33.0	33.0	94.8	94.8	6.3	6.3	2.3		6			
					20110111	3.8	-	-	26.8	20.0	8.2	0.2	33.1	00.0	94.7	00	6.3	0.0	2.3		5			

DA: Depth-Averaged

Water Quality Monitoring Results on 20 October 22 during Mid-Ebb Tide

Water Qual	lity Monit	oring Resu	its on		20 October 22	during Mid-																	
Monitoring	Weather	Sea	Sampling	Water	Sampling Dep	ath (m)	Current Speed	Current	Water Te	emperature (°C)	pН	Sa	alinity (ppt)		aturation (%)	Disso Oxy		Turbidity	(NTU)	Suspende (mg/		Coordinate HK Grid	Coordinate HK Grid
Station	Condition	Condition	Time	Depth (m)	Sampling Dep	501 (11)	(m/s)	Direction	Value	Average	Value Avera	ge Valu	ue Average	Value	Average	Value	DA	Value	DA	Value	DA	(Northing)	(Easting)
					Surface	1.0	0.3	215	24.4	24.4	8.2 8.2	32.	4 32.4	92.6 92.5	92.6	6.4		8.1		4			
					Sunace	1.0	0.3	213	24.4	24.4	8.2 0.2	32.	4 32.4	92.5	92.0	6.4	6.4	8.3		5			
C1	Cloudy	Moderate	08:44	8.6	Middle	4.3	0.3	221	24.4	24.4	8.2 8.2	32.		92.4	92.4	6.4	0.4	9.1	9.2	4	4	815623	804246
01	Cloudy	Woderate	00.44	0.0	Middle	4.3	0.3	214	24.4	24.4	8.2	32.	4 32.4	92.4	32.4	6.4		9.1	3.2	4	-	013023	004240
					Bottom	7.6	0.4	211	24.4	24.4	8.2 8.2	32.	4 32.4	92.0 92.2	92.1	6.4	6.4	10.2		2			
					Dottoin	7.6	0.4	210	24.4	24.4	8.2	32.	4 32.4	92.2	32.1	6.4	0.4	10.2		3			
					Surface	1.0	0.5	164	24.7	24.7	8.2 8.2	32.		91.7	91.7	6.4		2.4		4			
					Guilace	1.0	0.5	168	24.7	24.7	8.2	32.	0	91.7	31.7	6.4	6.5	2.5		4			
C2	Cloudy	Moderate	10:24	11.4	Middle	5.7	0.5	182	24.2	24.2	8.2 8.2	32.		92.7	92.8	6.5	0.5	3.6	3.4	3	3	825659	806939
02	Cloudy	woderate	10.24	11.4	WILCOLE	5.7	0.5	181	24.2	27.2	8.2	32.	1 32.1	92.8	32.0	6.5		3.7	5.4	4	5	020000	000333
					Bottom	10.4	0.4	191	24.1	24.1	8.2 8.2	32.		93.3 93.4	93.4	6.5	6.5	4.1		2			
					Dottoin	10.4	0.5	183	24.1	24.1	8.2 0.2	32.	1		33.4	6.5	0.5	4.1		2			
					Surface	1.0	0.1	48	25.4	25.4	8.0 8.0	34.		92.5 92.5	92.5	6.2		1.1		2			
					Guilace	1.0	0.1	43	25.4	23.4	8.0	34.	9		32.5	6.2	6.2	1.0		3			
C3	Fine	Moderate	07:59	9.0	Middle	4.5	0.1	52	25.4	25.4	8.0 8.0	35.		92.9	93.0	6.2	0.2	1.2	1.2	3	3	822105	817819
05	1 1110	woderate	07.55	5.0	WILCOLE	4.5	0.1	51	25.4	23.4	8.0	34.	9 34.3	93.0	33.0	6.3		1.1	1.2	3	5	022105	017013
					Bottom	8.0	0.1	52	25.4	25.4	8.0 8.0	34.		93.7 94.0	93.9	6.3	6.3	1.5		3			
					Dottoin	8.0	0.1	48	25.4	23.4	8.0	34.	9 9		33.3	6.3	0.5	1.5		4			
					Surface	1.0	0.3	192	23.7	23.7	8.2 8.2 8.2	32.		95.1 95.1	95.1	6.7		3.5		3			
					Ganado	1.0	0.3	189	23.7	20.1		32.	1		00.1	6.7	6.7	3.5		2			
IM1	Cloudy	Moderate	09:00	6.7	Middle	3.4	0.3	174	23.8	23.8	8.2 8.2	32.		94.0	94.0	6.6	0.7	6.1	5.8	3	3	818363	806458
	cicuay	moderate	00.00	0.1	midalo	3.4	0.3	170	23.8	20.0	8.2	32.	1	93.9	00	6.6		6.3	0.0	3	0	010000	000100
					Bottom	5.7	0.3	170	24.0	24.0	8.2 8.2	32.		93.7 93.7	93.7	6.6	6.6	7.5		4			
					Bottom	5.7	0.3	170	24.0	2110	8.2	32.	2		00.1	6.6	0.0	8.1		4			
					Surface	1.0	0.3	206	23.8	23.8	8.2 8.2 8.2	32.		91.9 91.9	91.9	6.5		4.7		2			
						1.0	0.3	202	23.8			32.	1			6.5	6.5	5.0		2			
IM2	Cloudy	Moderate	09:05	7.4	Middle	3.7	0.3	190	23.8	23.8	8.2 8.2	32.		91.5	91.5	6.4	0.0	6.9	6.6	2	3	819161	806225
	,					3.7	0.2	191	23.8		8.2	32.	1	91.5		6.4		7.0		2	-		
					Bottom	6.4	0.3	208	23.8	23.8	8.2 8.2 8.2	32.		91.5 91.5	91.5	6.4	6.4	7.9		3			
						6.4	0.3	211	23.8			32.	1			6.4		7.9		4			
					Surface	1.0	0.2	203	23.8	23.8	8.2 8.2 8.2	32.		94.8 94.7	94.8	6.7		2.7	4	2			
						1.0	0.2	208	23.8			32.	0			6.7	6.7	2.7	4	2			
IM7	Cloudy	Moderate	09:31	7.8	Middle	3.9	0.2	205	23.8	23.8	8.2 8.2	32.		94.5	94.5	6.7	-	2.5	3.9	2	3	821372	806838
						3.9	0.2	198	23.8		8.2	32.	0	94.5		6.7		2.4		3	-		
					Bottom	6.8	0.3	216	23.8	23.8	8.2 8.2	31.		91.2 91.2	91.2	6.4	6.4	6.5	4	3			
					_ 5110111	6.8	0.3	214	23.8	25.0	8.2 8.2	31.	9	91.2	• • • • •	6.4		6.7		3			

DA: Depth-Averaged

Calm: Small or no wave; Moderate: Between calm and rough; Rough : White capped or rougher

Value exceeding Action Level is underlined; Value exceeding Limit Level is bolded and underlined Note: The monitoring session on 18 October 2022 was cancelled due to Strong Wind Signal No. 3 in force.

Water Quality Monitoring Results on 20 October 22 during Mid-Ebb Tide

Water Qua	lity Monit	oring Resu	lts on		20 October 22	during Mid-	Ebb Tide	e																
Monitoring	Weather	Sea	Sampling	Water	Sampling Dep	th (m)	Current Speed	Current	Water T	emperature (°C)	k	рН	Salini	ty (ppt)		aturation %)	Disso Oxyg		Turbidity	(NTU)	Suspended (mg/l		Coordinate HK Grid	Coordinate HK Grid
Station	Condition	Condition	Time	Depth (m)	Sampling Dep	m (m)	(m/s)	Direction	Value	Average	Value	Average	Value	Average	Value	Average	Value	DA	Value	DA	Value	DA	(Northing)	(Easting)
					Surface	1.0	0.2	137	24.4	24.4	8.2	8.2	34.4	34.4	97.0	97.0	6.7		2.1		3			
					Sullace	1.0	0.2	134	24.4	24.4	8.2	0.2	34.4	34.4	97.0	97.0	6.7	6.7	2.2		2			
IM10	Fine	Moderate	09:22	8.6	Middle	4.3	0.2	138	24.2	24.2	8.2	8.2	34.5	34.5	97.6	97.8	6.7	0.7	3.8	3.4	2	3	822239	809824
INTO	1 IIIE	Woderate	09.22	0.0	Widdle	4.3	0.2	133	24.2	24.2	8.2	0.2	34.5	34.5	97.9	97.0	6.7		3.7	3.4	2	5	022239	009024
					Bottom	7.6	0.2	154	24.2	24.2	8.2	8.2	34.5	34.5	98.6	98.8	6.8	6.8	4.4		4			
					Dottom	7.6	0.2	147	24.2	24.2	8.2	0.2	34.5	54.5	99.0	30.0	6.8	0.0	4.3		5			
					Surface	1.0	0.2	113	24.2	24.2	8.2	8.2	34.4	34.5	95.8	95.9	6.6		3.0		6			
					Canade	1.0	0.2	110	24.1	27.2	8.2	0.2	34.5	04.0	95.9	00.0	6.6	6.7	3.1		5			
IM11	Fine	Moderate	09:12	8.8	Middle	4.4	0.2	120	23.9	23.9	8.2	8.2	34.7	34.7	96.1	96.3	6.7	0.7	4.7	4.2	3	4	821510	810546
	1 1110	Moderate	00.12	0.0	Wilduic	4.4	0.2	121	23.8	20.0	8.2	0.2	34.7	04.1	96.5	00.0	6.7		4.6	7.2	4	-	021010	010040
					Bottom	7.8	0.2	112	23.6	23.6	8.2	8.2	34.9	34.9	101.0	101.2	7.0	7.1	5.1		3			
					Bottom	7.8	0.2	105	23.5	20.0	8.2	0.2	34.9	04.0	101.4	101.2	7.1	7.1	5.0		3			
					Surface	1.0	0.2	123	24.3	24.3	8.2	8.2	34.4	34.4	97.2	97.3	6.7		1.6		3			
					Cundoo	1.0	0.2	116	24.3	20	8.2	0.2	34.4	0	97.4	01.0	6.7	6.8	1.5		4			
IM12	Fine	Moderate	09:01	7.8	Middle	3.9	0.3	104	24.3	24.3	8.2	8.2	34.4	34.4	98.4	98.6	6.8	0.0	2.6	2.1	2	3	821181	811520
	1 1110	moderate	00.01	1.0	madio	3.9	0.3	98	24.3	20	8.2	0.2	34.4	0	98.7	00.0	6.8		2.6		3	0	021101	011020
					Bottom	6.8	0.2	113	24.3	24.3	8.2	8.2	34.4	34.3	100.0	100.3	6.9	6.9	2.3		2			
					Bottom	6.8	0.2	107	24.3	20	8.2	0.2	34.3	01.0	100.6	100.0	6.9	0.0	2.4		3			
					Surface	1.0	0.0	104	25.2	25.2	8.2	8.2	34.6	34.6	97.8	98.0	6.6		1.6		3			
					Canado	1.0	0.0	101	25.2	2012	8.2	0.2	34.6	01.0	98.2	00.0	6.7	6.7	1.6		2			
SR1A	Fine	Moderate	08:32	4.8	Middle	2.4	0.0	126	-	-	-	-	-		-		-	•	-	1.9	-	3	819971	812666
-				_		2.4	0.0	131	-		-		-		-		-		-		-	-		
					Bottom	3.8	0.0	97	25.1	25.1	8.2	8.2	34.2	34.4	99.3	100.0	6.7	6.8	2.1		4			
						3.8	0.0	94	25.1		8.2		34.5		100.6		6.8		2.1		3			
					Surface	1.0	0.4	25	25.4	25.4	8.1	8.1	34.9	34.9	92.3	92.4	6.2		3.0		<2			
						1.0	0.4	27	25.4		8.1		34.9		92.4		6.2	6.2	3.1	-	<2			
SR2	Fine	Moderate	08:18	5.8	Middle	-	0.3	29	-	-	-	-	-	-	-		-		-	3.6	•	3	821471	814183
						-	0.4	22	-		-		-		-		-		-	-	-			
					Bottom	4.8	0.4	28	25.4	25.4	8.1	8.1	34.9	34.9	92.4 92.4	92.4	6.2 6.2	6.2	4.1	-	4			
							0.4	31	25.4		8.1		34.9						4.2		3			
					Surface	1.0	0.4	154	24.4	24.4	8.2	8.2	32.0	32.0	94.2 94.2	94.2	6.6		2.3		3			
						1.0 4.6	0.4	159	24.3		8.2		32.0				6.6	6.6	2.4 3.7		3			
SR3	Cloudy	Moderate	09:39	9.2	Middle	4.6	0.5 0.5	173	24.0	24.0	8.2 8.2	8.2	32.0	32.0	93.9 94.0	94.0	6.6 6.6			3.9	4 3	4	822152	807578
						4.6	0.5	175 172	24.0 23.8		8.2		32.0 32.1				6.6 6.7		3.9 5.6		3 6			
					Bottom	8.2	0.4	172	23.8	23.8	8.2	8.2	32.1	32.1	94.5 94.8	94.7	6.7	6.7	5.6		4			
				1			0.4				-													
					Surface	1.0 1.0	0.0	54 57	23.9 23.9	23.9	8.2 8.2	8.2	31.8 31.8	31.8	92.2 92.2	92.2	6.5 6.5		6.1 6.1	-	2			
						4.3	0.0	57	23.9				31.8				6.5	6.5	6.5	-	2			
SR4A	Cloudy	Moderate	08:27	8.6	Middle	4.3	0.0	56 60	23.9	23.9	8.2 8.2	8.2	31.8	31.8	92.3 92.3	92.3	6.5 6.5		6.5	6.4	3	3	817178	807788
						7.6	0.0	63	23.9		8.2		31.8				6.5		6.6		4			
					Bottom	7.6	0.0	59	23.9	23.9	8.2	8.2	31.8	31.8	92.7 92.9	92.8	6.5	6.5	6.6	1	4 5			
			1	1		1.0	-		25.2		8.2		34.5		92.9		6.5		2.5	I	4			
					Surface	1.0	-	-	25.2	25.2	8.2	8.2	34.5	34.5	95.9 96.0	96.0	6.5 6.5		2.5	1	3			
						-	-	-	- 20.2		0.2		34.5		- 90.0		-	6.5	- 2.5		-			
SR8	Fine	Moderate	08:44	4.8	Middle	-	-	-	-	-		-		-	-		-		-	2.9	-	3	820409	811611
						3.8	-	-	25.2		8.2		34.5		96.9		6.6		3.2	1	2			
					Bottom	3.8	-	-	25.2	25.2	8.2	8.2	34.5	34.5	90.9	97.2	6.6	6.6	3.2		3			
	1		1			J.0	-	-	2J.2	1	0.2		J+.J		37.4		0.0		J.Z		5			

DA: Depth-Averaged

Calm: Small or no wave; Moderate: Between calm and rough; Rough : White capped or rougher Value exceeding Action Level is underlined; Value exceeding Limit Level is bolded and underlined Note: The monitoring session on 18 October 2022 was cancelled due to Strong Wind Signal No. 3 in force.

Water Quality Monitoring

Water Quality Monitoring Results on 20 October 22 during Mid-Flood Tide

Water Qual	ity Monito	oring Resu	its on		20 October 22	during Mid-	Flood I I	ae																
Monitoring	Weather	Sea	Sampling	Water	Sampling Dep	th (m)	Current Speed	Current	Water Te	emperature (°C)	pН		Salini	ity (ppt)		aturation (%)	Disso Oxy		Turbidity	(NTU)	Suspende (mg/		Coordinate HK Grid	Coordinate HK Grid
Station	Condition	Condition	Time	Depth (m)	Samping Dep		(m/s)	Direction	Value	Average	Value Ave	erage	Value	Average	Value	Average	Value	DA	Value	DA	Value	DA	(Northing)	(Easting)
					Surface	1.0	0.3	42	24.1	24.1	8.2	.2	32.3	20.0	93.4	93.4	6.5		8.1		5			
					Sunace	1.0	0.3	41	24.1	24.1	8.2	.2 -	32.3	32.3	93.4	93.4	6.5	0.5	8.4		4			
C1	Fine	Madazata	40.47	8.0	Middle	4.0	0.2	14	24.1	24.1	8.2	.2	32.3	32.3	93.6	93.7	6.5	6.5	10.4	8.8	3	4	815609	804251
CI	Fine	Moderate	16:47	8.0	widdie	4.0	0.2	13	24.1	24.1	8.2		32.3	32.3	93.7	93.7	6.5		11.1	8.8	4	4	812009	804251
					Bottom	7.0	0.2	56	24.1	24.1	8.2		32.3	32.3	94.5 94.9	94.7	6.6	6.6	7.7		2			
					Bollom	7.0	0.2	49	24.1	24.1	8.2		32.3	32.3	94.9	94.7	6.6	0.0	7.0		3			
					Surface	1.0	0.0	333	24.7	24.7	8.2		32.0	32.0	91.9 92.0	92.0	6.4		2.6		3			
					Sunace	1.0	0.1	333	24.7	24.7	8.2		32.0	32.0	92.0	92.0	6.4	6.4	2.7		2			
C2	Fine	Moderate	15:41	11.4	Middle	5.7	0.1	323	24.3	24.3	8.2		32.1	32.1	91.7	91.8	6.4	0.4	3.6	4.9	3	3	825703	806934
02	1 1110	Moderate	10.41	11.4	Widdle	5.7	0.1	323	24.3	24.5	8.2		32.1	52.1	91.8	31.0	6.4		3.5	4.5	2	5	023703	000334
					Bottom	10.4	0.0	319	24.2	24.2	8.2		32.1	32.1	91.7	91.6	6.4	6.4	9.8		2			
					Bottom	10.4	0.1	317	24.2	22	8.2		32.1	02.1	91.4	0110	6.4	0	7.3		3			
					Surface	1.0	0.3	264	25.5	25.5	8.3 8		34.7	34.7	97.0 97.1	97.1	6.5		1.5	_	4			
						1.0	0.3	258	25.5		8.3		34.7	-		-	6.5	6.6	1.6	_	3			
C3	Fine	Moderate	17:09	8.2	Middle	4.1	0.3	240	25.5	25.5	8.3 8		34.7	34.7	97.7 98.0	97.9	6.6		1.7	1.7	3	3	822127	817788
						4.1	0.2	246	25.4		8.3		34.7				6.6		1.7	-	4			
					Bottom	7.2	0.3	257 252	25.4 25.4	25.4	8.3 8		34.7 34.7	34.7	99.5 100.1	99.8	6.7 6.7	6.7	1.9 1.9	-	3			
						1.0	0.3	31	25.4				34.7				6.6		4.0	1	2			
					Surface	1.0	0.1	34	24.0	24.0	8.2 8 8.2		32.1	32.1	93.9 93.9	93.9	6.6		4.0	-	2			
						3.1	0.2	20	23.9		0.0		32.1				6.6	6.6	5.7	-	3			
IM1	Fine	Moderate	16:19	6.2	Middle	3.1	0.2	20	23.9	23.9	8.2 8		32.1	32.1	94.0 94.1	94.1	6.6		5.9	6.4	4	3	818330	806445
						5.2	0.2	21	23.9		8.2		32.1				6.7		9.5	-	4			
					Bottom	5.2	0.2	25	23.9	23.9	8.2		32.1	32.1	95.8 96.1	96.0	6.7	6.7	9.4		3			
					0	1.0	0.2	16	24.0	01.0	8.2		32.1	00.4		92.8	6.5		8.0		2			
					Surface	1.0	0.2	10	23.9	24.0	8.2	.2	32.1	32.1	92.8 92.7	92.8	6.5	6.5	8.4		3			
IM2	Fine	Moderate	16:12	6.8	Middle	3.4	0.1	19	23.9	23.9	8.2	.2	32.1	32.1	92.8	92.9	6.5	0.0	9.7	9.8	3	3	819177	806230
IIVIZ	Fille	Moderate	10.12	0.0	WILCOLE	3.4	0.1	25	23.9	23.9	8.2	.2	32.1	32.1	92.9	92.9	6.5		9.5	9.0	2	3	019177	000230
					Bottom	5.8	0.2	28	23.9	23.9	8.2	.2	32.1	32.1	94.2 94.6	94.4	6.6	6.6	11.2		2			
					Dollom	5.8	0.2	27	23.9	23.9	8.2).Z	32.1	32.1		54.4	6.6	0.0	11.9		3			
					Surface	1.0	0.1	325	24.2	24.2	8.2 8.2		31.9	31.9	95.0 94.9	95.0	6.6		2.2		3			
						1.0	0.0	329	24.1	2 62			31.9	00		00.0	6.6	6.6	2.5	1	3			
IM7	Fine	Moderate	15:55	7.6	Middle	3.8	0.0	313	23.9	23.9	8.2 8		32.0	32.0	93.9 93.9	93.9	6.6	2.0	4.3	4.2	3	3	821344	806814
						3.8	0.1	318	23.9		8.2		32.0				6.6		4.4		3	-		
					Bottom	6.6	0.1	336	23.8	23.8	8.2 8		32.0	32.0	93.9 94.0	94.0	6.6	6.6	5.9	4	4			
						6.6	0.1	335	23.8		8.2		32.0		94.0		6.6	-	6.1		3			

DA: Depth-Averaged

Calm: Small or no wave; Moderate: Between calm and rough; Rough : White capped or rougher <u>Value exceeding Action Level is underlined</u>; <u>Value exceeding Limit Level is bolded and underlined</u> Note: The monitoring session on 18 October 2022 was cancelled due to Strong Wind Signal No. 3 in force.

Water Quality Monitoring Results on 20 October 22 during Mid-Flood Tide

Water Qual	<u>ity Monite</u>	oring Resu	lts on		20 October 22	during Mid-	<u>Flood Ti</u>	de																
Monitoring	Weather	Sea	Sampling	Water	Sampling Dep	h (m)	Current Speed	Current	Water Te	emperature (°C)	1	pН	Salin	ity (ppt)		aturation (%)	Dissol Oxyg		Turbidity	(NTU)	Suspended (mg/l		Coordinate HK Grid	Coordinate HK Grid
Station	Condition	Condition	Time	Depth (m)	Sampling Dep	()	(m/s)	Direction	Value	Average	Value	Average	Value	Average	Value	Average	Value	DA	Value	DA	Value	DA	(Northing)	(Easting)
					Surface	1.0	0.2	271	24.4	24.4	8.2	8.2	34.4	34.4	96.0	96.1	6.6		1.7		4			
					Cunade	1.0	0.3	267	24.4	24.4	8.2	0.2	34.4	04.4	96.1	00.1	6.6	6.6	1.6	_	3			
IM10	Fine	Moderate	15:31	8.2	Middle	4.1	0.2	259	24.3	24.3	8.2	8.2	34.5	34.5	96.2	96.3	6.6		3.0	2.6	3	4	822244	809837
				-		4.1	0.2	259	24.3	-	8.2	-	34.5		96.3		6.6		2.9	-	4		-	
					Bottom	7.2	0.2	296	24.4	24.4	8.2	8.2	34.4	34.4	96.7	96.7	6.6	6.6	3.2	-	4			
						7.2	0.3	294	24.4		8.2		34.4		96.7		6.6		3.3	┿━━━	5			
					Surface	1.0 1.0	0.3	282 278	24.3 24.3	24.3	8.2 8.3	8.2	34.4 34.4	34.4	95.8 96.0	95.9	6.6 6.6		2.0 1.9	-	4 4			
						4.3	0.3	295	24.3		8.3		34.4		96.2		6.6	6.6	2.9	-	4 4			
IM11	Fine	Moderate	16:12	8.6	Middle	4.3	0.3	293	24.3	24.3	8.3	8.3	34.4	34.4	96.2	96.2	6.6		2.9	2.8	4	4	821484	810530
						7.6	0.2	293	24.3		8.3		34.4		97.0		6.7		3.7	1	3			
					Bottom	7.6	0.3	274	24.3	24.3	8.3	8.3	34.4	34.4	97.3	97.2	6.7	6.7	3.7	1	2			
						1.0	0.3	270	24.3		8.2		34.5		99.0		6.8		2.6		3			
					Surface	1.0	0.3	266	24.3	24.3	8.2	8.2	34.5	34.5	99.2	99.1	6.8		2.6	1	3			
						3.8	0.3	271	24.2		8.2		34.5		99.7		6.9	6.9	3.7	1	4			
IM12	Fine	Moderate	16:18	7.6	Middle	3.8	0.3	267	24.2	24.2	8.2	8.2	34.5	34.5	99.9	99.8	6.9		3.7	3.5	3	4	821139	811536
					D //	6.6	0.3	284	24.2		8.2		34.5		100.8		6.9	= 0	4.0	1	4			
					Bottom	6.6	0.3	282	24.2	24.2	8.2	8.2	34.5	34.5	101.4	101.1	7.0	7.0	4.1	1	4			
					Curtana	1.0	0.0	214	25.3	25.3	8.2	0.0	34.6	24.0	97.6	97.8	6.6		1.5		4			
					Surface	1.0	-	210	25.3	25.3	8.2	8.2	34.6	34.6	97.9	97.8	6.6	6.6	1.5	1	3			
SR1A	Fine	Moderate	16:31	4.8	Middle	2.4	0.0	187	-	-	-	-	-	-	-	-	-	0.0	-	1.7	-	3	819976	812664
ONIA	1 1110	Moderate	10.51	4.0	Wilddie	2.4	0.1	181	-	-	-		-		-	-	-		-	1.7	-	5	013370	012004
					Bottom	3.8	0.0	217	25.3	25.3	8.2	8.2	34.5	34.5	99.0	99.3	6.7	6.7	1.8		3			
					Bottom	3.8	0.1	213	25.3	20.0	8.2	0.2	34.6	04.0	99.5	00.0	6.7	0.1	1.9		3			
					Surface	1.0	0.1	216	24.9	24.9	8.2	8.2	34.5	34.5	99.7	99.9	6.8		1.5	_	3			
						1.0	0.1	209	24.8	-	8.2	-	34.5		100.0		6.8	6.8	1.6	_	3			
SR2	Fine	Moderate	16:49	5.4	Middle	-	0.1	231	-	-	-	-	-	-	-	-	-		-	1.8	-	4	821451	814186
						-	0.1	234	-		-		-		-		-		-	-	-			
					Bottom	4.4	0.1	210	24.8	24.8	8.2	8.2	34.4	34.4	101.0 101.5	101.3	6.9	6.9	2.0	-	4			
						4.4 1.0	0.2	205	24.8		8.2		34.4				6.9		2.0	──	4			
					Surface	1.0	0.1	331 327	24.4 24.3	24.4	8.2 8.2	8.2	32.1 32.0	32.0	93.9 93.8	93.9	6.5 6.5		2.6	-	3			
						4.8	0.1	327	24.3		8.2		32.0		93.8 93.1		6.5 6.5	6.5	2.8 5.8	-	2			
SR3	Fine	Moderate	15:48	9.5	Middle	4.8	0.0	325	23.9	23.9	8.2	8.2	32.1	32.1	93.1	93.1	6.5		5.8	5.2	3	3	822156	807562
						8.5	0.0	325	23.9		8.2		32.0		93.1		6.6		6.8	-	3			
					Bottom	8.5	0.1	328	23.9	23.9	8.2	8.2	32.0	32.0	94.1	94.0	6.6	6.6	7.2	1	3			
					1	1.0	0.0	206	23.8		8.2		32.0		94.0		6.6		5.3		3			
					Surface	1.0	0.0	200	23.8	23.8	8.2	8.2	32.0	32.0	94.0	94.0	6.6		5.3	1	2			
						4.6	0.0	207	23.7		8.2		32.1		92.9		6.6	6.6	7.7	1	3			
SR4A	Fine	Moderate	17:05	9.2	Middle	4.6	0.0	202	23.7	23.7	8.2	8.2	32.1	32.1	92.9	92.9	6.5		7.9	7.9	2	3	817179	807793
					Dellara	8.2	0.0	224	23.7	00.7	8.3		32.1	00.4	93.0	00.4	6.6	0.0	10.6	1	3			
					Bottom	8.2	0.1	226	23.7	23.7	8.3	8.3	32.1	32.1	93.2	93.1	6.6	6.6	10.7	1	3			
					Curtana	1.0	-	-	25.4	25.4	8.2	0.0	34.4	34.4	97.0	97.1	6.6		1.4	1	3			
					Surface	1.0	-	-	25.4	25.4	8.2	8.2	34.4	34.4	97.1	97.1	6.6	6.0	1.5	1	4			
SR8	Fino	Modorato	16.22	4.9	Middle	-	-	-	-	_	-		-		-		-	6.6	-	1.5	-	4	820376	811633
300	Fine	Moderate	16:22	4.8	IVIIGUIE	-	-	-	-	-	-	-	-	-	-	-	-		-	1.5	-	4	0203/0	011033
					Bottom	3.8	-	-	25.4	25.4	8.2	8.2	34.4	34.4	97.4	97.6	6.6	6.6	1.6		4			
					Dottom	3.8	-	-	25.4	20.4	8.2	0.2	34.4	57.7	97.8	57.0	6.6	0.0	1.6		4			

DA: Depth-Averaged

Calm: Small or no wave; Moderate: Between calm and rough; Rough : White capped or rougher Value exceeding Action Level is underlined; Value exceeding Limit Level is bolded and underlined Note: The monitoring session on 18 October 2022 was cancelled due to Strong Wind Signal No. 3 in force.

Water Quality Monitoring Results on 22 October 22 during Mid-Ebb Tide

vater Qua	lity Monit	oring Resu	Its on		22 October 22	during Mid-	Ebb lide	9															
Monitoring	Weather	Sea	Sampling	Water	Sampling Dept	h (m)	Current Speed	Current	Water Te	emperature (°C)	pН	Salir	nity (ppt)		aturation (%)	Disso Oxyg		Turbidity	(NTU)	Suspende (mg/		Coordinate HK Grid	Coordina HK Grid
Station	Condition	Condition	Time	Depth (m)	Sampling Dep		(m/s)	Direction	Value	Average	Value Average	Value	Average	Value	Average	Value	DA	Value	DA	Value	DA	(Northing)	(Easting
					Surface	1.0	0.2	202	24.4	24.4	8.2 8.2	32.4	32.4	92.6	92.6	6.4		8.1		8			
					Sunace	1.0	0.2	207	24.4	24.4	8.2 0.2	32.4	32.4	92.5	92.0	6.4	6.4	8.3		10			
C1	Fine	Moderate	09:44	8.6	Middle	4.3	0.2	214	24.4	24.4	8.2 8.2	32.4	32.4	92.4	92.4	6.4	0.4	9.1	9.2	12	12	815612	8042
01	1 1110	Woderate	03.44	0.0	Wilddie	4.3	0.3	218	24.4	24.4	8.2 0.2	32.4	52.4	92.4	32.4	6.4		9.1	5.2	13	12	013012	0042
					Bottom	7.6	0.3	185	24.4	24.4	8.2 8.2	32.4	32.4	92.0 92.2	92.1	6.4	6.4	10.2		12			
					Bottom	7.6	0.3	183	24.4	24.4	8.2 0.2	32.4	52.4	92.2	32.1	6.4	0.4	10.2		14			
					Surface	1.0	0.5	169	24.7	24.7	8.2 8.2 8.2	32.0	32.0	91.7	91.7	6.4		2.4		4			
					Sunace	1.0	0.5	163	24.7	24.7	8.2	32.0	52.0	91.7	31.7	6.4	6.5	2.5		3			
C2	Fine	Moderate	11:24	11.4	Middle	5.7	0.6	161	24.2	24.2	8.2 8.2	32.1	32.1	92.7 92.8	92.8	6.5	0.5	3.6	3.4	2	3	825690	8069
02	1 1110	Woderate	11.24	11.4	Middle	5.7	0.6	154	24.2	27.2	8.2 0.2	32.1	52.1	92.8	32.0	6.5		3.7	5.4	3	5	023030	0003
					Bottom	10.4	0.5	151	24.1	24.1	8.2 8.2	32.1	32.1	93.3	93.4	6.5	6.5	4.1		2			
					Bollom	10.4	0.5	144	24.1	24.1	8.2 0.2	32.1	32.1	93.4	93.4	6.5	0.5	4.1		3			
					Surface	1.0	0.2	67	25.4	25.4	8.2 8.2	34.7	34.7	93.1 92.9	93.0	6.3		0.5		4			
					Sunace	1.0	0.2	67	25.4	23.4	8.2 8.2	34.7	34.7	92.9	93.0	6.3	6.2	0.5		5			
C3	Fine	Modoroto	09:22	11.3	Middle	5.7	0.2	80	25.3	25.3	8.1 8.1	34.8	34.8	90.0	90.0	6.1	0.2	1.7	1.6	3	4	822106	8177
03	Fille	Moderate	09.22	11.5	Middle	5.7	0.2	73	25.3	20.5	8.1	34.8	34.0	90.0	90.0	6.1	Γ	1.7	1.0	4	4	022100	0177
					Bottom	10.3	0.2	70	25.3	25.3	8.1 8.1	34.9	34.9	90.2 90.4	90.3	6.1	6.1	2.7		5			
					Bollom	10.3	0.1	75	25.3	25.5	8.2 0.1	34.9	34.9	90.4	90.3	6.1	0.1	2.6		3			
					Surface	1.0	0.1	174	23.7	23.7	8.2 8.2 8.2	32.1	32.1	95.1	95.1	6.7		3.5		4			
					Sunace	1.0	0.1	170	23.7	23.7	8.2 0.2	32.1	32.1	95.1	95.1	6.7	6.7	3.5		3			
IM1	Fine	Moderate	10:00	6.7	Middle	3.4	0.2	194	23.8	23.8	8.2 8.2	32.1	32.1	94.0	94.0	6.6	0.7	6.1	5.8	4	4	818328	8064
IIVII	1 110	Woderate	10.00	0.7	Middle	3.4	0.1	188	23.8	23.0	8.2 0.2	32.1	52.1	93.9	34.0	6.6		6.3	5.0	4	-	010320	0004
					Bottom	5.7	0.1	193	24.0	24.0	8.2 8.2	32.2	32.2	93.7	93.7	6.6	6.6	7.5		4			
					Bottom	5.7	0.1	187	24.0	24.0	8.2 0.2	32.2	52.2	93.7	35.7	6.6	0.0	8.1		4			
					Surface	1.0	0.2	191	23.8	23.8	8.2 8.2 8.2	32.1	32.1	91.9 91.9	91.9	6.5		4.7		6			
					Gunace	1.0	0.1	187	23.8	23.0		32.1	52.1	91.9	31.5	6.5	6.5	5.0		5			
IM2	Fine	Moderate	10:05	7.4	Middle	3.7	0.2	165	23.8	23.8	8.2 8.2	32.1	32.1	91.5	91.5	6.4	0.5	6.9	6.6	6	6	819204	8062
11VIZ	1 1110	Woderate	10.05	7.4	Middle	3.7	0.2	165	23.8	23.0	8.2 0.2	32.1	52.1	91.5	31.5	6.4		7.0	0.0	7	0	013204	0002
					Bottom	6.4	0.2	187	23.8	23.8	8.2 8.2	32.1	32.1	91.5	91.5	6.4	6.4	7.9		5			
					Bollom	6.4	0.2	183	23.8	23.0	8.2 0.2	32.1	32.1	91.5	91.5	6.4	0.4	7.9		7			
					Surface	1.0	0.2	182	23.8	23.8	8.2 8.2	32.0	32.0	94.8	94.8	6.7		2.7		5			
					Sunace	1.0	0.2	179	23.8	23.0	8.2 8.2	32.0	32.0	94.7	34.0	6.7	6.7	2.7		6			
IM7	Fine	Moderate	10:31	7.8	Middle	3.9	0.1	168	23.8	23.8	8.2 8.2	32.0	32.0	94.5	94.5	6.7	0.7	2.5	3.9	5	5	821338	8068
11117	1 1110	wouerate	10.51	7.0	IVIIGUIE	3.9	0.1	173	23.8	25.0	8.2 0.2	32.0	32.0	94.5	34.J	6.7		2.4	3.9	5	5	021550	0000
					Bottom	6.8	0.2	189	23.8	23.8	8.2 8.2	31.9	31.9	91.2	91.2	6.4	6.4	6.5]	3			
					Bottom	6.8	0.3	190	23.8	23.8	8.2 8.2	31.9	51.9	91.2	91.2	6.4	0.4	6.7		3			

DA: Depth-Averaged

Calm: Small or no wave; Moderate: Between calm and rough; Rough : White capped or rougher

Water Quality Monitoring Results on 22 October 22 during Mid-Ebb Tide

Nater Qua	lity Monit	oring Resu	Its on		22 October 22	during Mid-	Ebb Tide	e																
Monitoring	Weather	Sea	Sampling	Water	Sampling Dep	th (m)	Current Speed	Current	Water Te	emperature (°C)		pН	Salin	nity (ppt)		aturation (%)	Dissol Oxyg		Turbidity	(NTU)	Suspender (mg/		Coordinate HK Grid	Coordinate HK Grid
Station	Condition	Condition	Time	Depth (m)	Sampling Dep		(m/s)	Direction	Value	Average	Value	Average	Value	Average	Value	Average	Value	DA	Value	DA	Value	DA	(Northing)	(Easting)
					Surface	1.0	0.4	110	25.2	25.2	8.2	8.2	33.7	33.7	99.8	99.8	6.8		0.5		6			
					Gunace	1.0	0.4	107	25.2	25.2	8.2	0.2	33.7	55.7	99.8	33.0	6.8	6.7	0.5		4			
IM10	Fine	Moderate	10:51	8.2	Middle	4.1	0.4	112	25.1	25.1	8.2	8.2	34.0	34.0	97.2	97.2	6.6	0.1	2.0	2.0	5	4	822223	809852
						4.1	0.4	115	25.1		8.2	-	34.0		97.1	-	6.6		2.3	-	3			
					Bottom	7.2	0.4	118	25.0	25.0	8.2	8.2	34.1	34.1	97.7 97.8	97.8	6.7	6.7	3.4	-	3			
						7.2	0.4	117 109	25.0 25.1		8.2		34.1				6.7		3.5		3			
					Surface	1.0	0.5	109	25.1	25.1	8.2 8.2	8.2	33.9 33.9	33.9	97.9 97.8	97.9	6.7 6.7		1.1 1.3	-	4 3			
						3.9	0.5	103	25.1		8.1		34.1		97.8		6.6	6.6	2.2		3			
IM11	Fine	Moderate	10:43	7.7	Middle	3.9	0.4	103	25.1	25.1	8.1	8.1	34.1	34.1	96.2	96.3	6.5		2.2	2.2	3	4	821521	810526
						6.7	0.4	120	25.0		8.1		34.3		96.6		6.6		3.1		3			
					Bottom	6.7	0.5	112	25.0	25.0	8.1	8.1	34.2	34.2	96.8	96.7	6.6	6.6	3.3		5			
						1.0	0.5	109	25.0		8.2		34.4		95.4		6.5		2.5		4			
					Surface	1.0	0.5	105	25.0	25.0	8.2	8.2	34.4	34.4	95.3	95.4	6.5		2.7		5			
1140	F 1		40.05		Madala	4.3	0.4	98	25.0	05.0	8.2		34.4	04.4	95.3	05.0	6.5	6.5	3.5		6	-	004405	044500
IM12	Fine	Moderate	10:35	8.6	Middle	4.3	0.4	90	25.0	25.0	8.2	8.2	34.4	34.4	95.3	95.3	6.5		6.4	3.8	7	5	821165	811509
					Bottom	7.6	0.5	91	25.0	25.0	8.2	0.0	34.4	34.4	95.5	95.5	6.5	6.5	4.0		5			
					Bollom	7.6	0.4	93	25.0	25.0	8.2	8.2	34.4	34.4	95.5	95.5	6.5	6.5	3.8		4			
					Surface	1.0	0.0	91	25.2	25.2	8.1	8.1	34.4	34.4	94.4	94.4	6.4		1.5		4			
					Guilace	1.0	0.0	97	25.2	20.2	8.1	0.1	34.4	34.4	94.4	34.4	6.4	6.4	1.6		6			
SR1A	Fine	Moderate	10:03	5.3	Middle	2.7	0.0	86	-	-	-	-	-	-	-	-	-	0.4	-	2.6	-	5	819975	812666
						2.7	-	79	-		-		-		-		-		-		-	-		
					Bottom	4.3	0.0	104	25.1	25.1	8.1	8.1	34.5	34.5	94.4	94.5	6.4	6.4	3.6		6			
						4.3	0.0	104	25.1		8.1		34.5		94.5		6.4		3.6		5		1	
					Surface	1.0 1.0	0.3	62 60	25.1 25.1	25.1	8.2 8.2	8.2	34.5 34.5	34.5	94.8 94.8	94.8	6.4		1.9 2.0		3			
						-	0.3	46	- 20.1		- 8.2						6.4 -	6.4		-	-			
SR2	Fine	Moderate	09:47	4.3	Middle	-	0.3	40	-	-	-	-	-	-	-		-		-	2.0	-	4	821472	814171
						3.3	0.3	57	25.0		8.2		34.5		95.0		6.4		2.0	-	5			
					Bottom	3.3	0.4	58	25.0	25.0	8.2	8.2	34.5	34.5	95.0	95.0	6.5	6.5	2.0		5			
						1.0	0.4	145	24.4		8.2		32.0		94.2		6.6		2.3		3			
					Surface	1.0	0.4	146	24.3	24.4	8.2	8.2	32.0	32.0	94.2	94.2	6.6		2.4		4			
0.00	-		10.00			4.6	0.4	174	24.0		8.2		32.0		93.9		6.6	6.6	3.7		3			
SR3	Fine	Moderate	10:39	9.2	Middle	4.6	0.4	171	24.0	24.0	8.2	8.2	32.0	32.0	94.0	94.0	6.6		3.9	3.9	4	3	822147	807577
					Pottom	8.2	0.3	178	23.8	22.0	8.2	0.0	32.1	22.4	94.5	94.7	6.7	6.7	5.6		2			
					Bottom	8.2	0.4	176	23.8	23.8	8.2	8.2	32.1	32.1	94.8	94.7	6.7	6.7	5.6		3			
					Surface	1.0	0.0	99	23.9	23.9	8.2	8.2	31.8	31.8	92.2	92.2	6.5		6.1		14			
					Sunace	1.0	0.0	96	23.9	23.9	8.2	0.2	31.8	51.0	92.2	92.2	6.5	6.5	6.1		13			
SR4A	Fine	Moderate	09:27	8.6	Middle	4.3	-	96	23.9	23.9	8.2	8.2	31.8	31.8	92.3	92.3	6.5	0.0	6.5	6.4	11	12	817200	807795
U.C.		modorato	00.21	0.0	maalo	4.3	0.0	89	23.9	20.0	8.2	0.2	31.8	0110	92.3	02.0	6.5		6.5	0.1	11		011200	001100
					Bottom	7.6	0.0	92	23.9	23.9	8.2	8.2	31.8	31.8	92.7	92.8	6.5	6.5	6.6		12			
					1	7.6	0.1	99	23.9		8.2		31.8		92.9		6.5		6.6		11			
					Surface	1.0	-	-	25.7	25.7	8.2	8.2	34.3	34.3	96.3	96.2	6.5		2.1	-	5			
						1.0	-	-	25.7		8.2		34.3		96.1		6.5	6.5	2.1	-	4			
SR8	Fine	Moderate	10:29	5.0	Middle	-	-	-	-	-	-	-	-	-	-		-		-	4.2	-	5	820402	811599
						- 4.0	-	-	- 25.1				24.2				-		- 6.5		- 6			
					Bottom	4.0	-	-	25.1	25.2	8.7 8.7	8.7	34.3 34.3	34.3	93.9 93.9	93.9	6.4 6.4	6.4	6.5	-	5			
					I	4.0	-	-	20.Z		ö./	1	34.3	1	93.9		0.4		0.3		Э			

DA: Depth-Averaged

Water Quality Monitoring Results on 22 October 22 during Mid-Flood Tide

Water Qua	lity Monit	oring Resu	lts on		22 October 22	during Mid-	Flood I	de																
Monitoring	Weather	Sea	Sampling	Water	Sampling Dep	th (m)	Current Speed	Current	Water Te	emperature (°C)	рH		Salir	nity (ppt)		aturation (%)	Disso Oxy		Turbidity	(NTU)	Suspende (mg/		Coordinate HK Grid	Coordinate HK Grid
Station	Condition	Condition	Time	Depth (m)	Sampling Dep	ur (m)	(m/s)	Direction	Value	Average	Value Av	erage	Value	Average	Value	Average	Value	DA	Value	DA	Value	DA	(Northing)	(Easting)
					Surface	1.0	0.2	41	24.1	24.1	8.2	8.2	32.3	32.3	93.4	93.4	6.5		8.1		5			
					Sunace	1.0	0.2	44	24.1	24.1	8.2	0.2	32.3	32.3	93.4 93.4	93.4	6.5	6.5	8.4		6			
C1	Fine	Moderate	17:07	8.0	Middle	4.0	0.2	23	24.1	24.1	8.2	8.2	32.3	32.3	93.6	93.7	6.5	0.0	10.4	8.8	6	6	815611	804258
CI	FILLE	woderate	17.07	8.0	Middle	4.0	0.2	20	24.1	24.1	8.2	0.2	32.3	32.3	93.7	93.7	6.5		11.1	0.0	5	0	010011	004230
					Bottom	7.0	0.3	33	24.1	24.1	8.2	8.2	32.3	32.3	94.5	94.7	6.6	6.6	7.7		6			
					Bottom	7.0	0.3	36	24.1	24.1	8.2	0.2	32.3	32.5	94.9	34.7	6.6	0.0	7.0		6			
					Surface	1.0	0.0	246	24.7	24.7	8.2	8.2	32.0	32.0	91.9 92.0	92.0	6.4		2.6		6			
					Ounace	1.0	0.0	251	24.7	24.7	8.2	0.2	32.0	52.0	92.0	32.0	6.4	6.4	2.7		5			
C2	Fine	Moderate	16:01	11.4	Middle	5.7	0.1	236	24.3	24.3	8.2	8.2	32.1	32.1	91.7	91.8	6.4	0.4	3.6	4.9	5	5	825666	806941
02		modelate	10.01			5.7	0.1	232	24.3	2.10	8.2	0.2	32.1	02.1	91.8	01.0	6.4		3.5		5	0	020000	000011
					Bottom	10.4	0.0	267	24.2	24.2	8.2	8.2	32.1	32.1	91.7 91.4	91.6	6.4	6.4	9.8		4			
						10.4	0.0	268	24.2		8.2	-	32.1	_	-		6.4		7.3		4			
					Surface	1.0	0.4	277	25.4	25.4	8.3 8.3	8.3	34.0 34.0	34.0	92.7 92.6	92.7	6.3		3.0	-	3			
						1.0 5.6	0.3	280 246	25.4								6.3	6.3	4.5 4.8		2			
C3	Fine	Moderate	17:19	11.2	Middle	5.6	0.4	246	25.0 25.0	25.0	8.3 8.3	8.3	34.6 34.6	34.6	91.1 91.3	91.2	6.2 6.2		4.8 5.9	4.6	2	3	822131	817786
						10.2	0.4	284	25.0		0.2		34.8				6.3		6.0		3			
					Bottom	10.2	0.4	281	25.0	25.0	8.3	8.3	34.9	34.8	92.9 93.1	93.0	6.3	6.3	3.6		4			
						1.0	0.1	14	24.0		0.0		32.1				6.6		4.0		13			<u> </u>
					Surface	1.0	0.1	8	24.0	24.0	8.2	8.2	32.1	32.1	93.9 93.9	93.9	6.6		4.1		13			
	F 1	Madaaata	40.00		Middle	3.1	0.1	8	23.9	23.9	8.2		32.1	00.4		94.1	6.6	6.6	5.7	6.4	13	40	818373	806438
IM1	Fine	Moderate	16:39	6.2	IVIIdale	3.1	0.1	3	23.9	23.9	8.2	8.2	32.1	32.1	94.0 94.1	94.1	6.6		5.9	6.4	14	13	818373	806438
					Bottom	5.2	0.1	18	23.9	23.9	8.2	8.2	32.1	32.1	95.8 96.1	96.0	6.7	6.7	9.5		14			
					Bottom	5.2	0.1	18	23.9	23.9	8.2	0.2	32.1	32.1	96.1	90.0	6.7	0.7	9.4		12			
					Surface	1.0	0.1	264	24.0	24.0	8.2	8.2	32.1	32.1	92.8 92.7	92.8	6.5		8.0		8			
					Guildoo	1.0	0.1	266	23.9	24.0	8.2	0.2	32.1	02.1		02.0	6.5	6.5	8.4		7			
IM2	Fine	Moderate	16:32	6.8	Middle	3.4	0.1	282	23.9	23.9	8.2	8.2	32.1	32.1	92.8 92.9	92.9	6.5		9.7	9.8	9	8	819180	806215
						3.4	0.2	275	23.9		8.2		32.1				6.5		9.5		8			
					Bottom	5.8	0.1	245	23.9	23.9	8.2	8.2	32.1	32.1	94.2 94.6	94.4	6.6	6.6	11.2		8			
						5.8	0.0	250	23.9		8.2		32.1				6.6		11.9		8			
					Surface	1.0	0.1	259 262	24.2 24.1	24.2	8.2 8.2	8.2	31.9 31.9	31.9	95.0 94.9	95.0	6.6		2.2	-	5			1
						1.0 3.8	0.1	262	24.1 23.9		9.2		31.9 32.0				6.6 6.6	6.6	2.5 4.3		4 5			1
IM7	Fine	Moderate	16:15	7.6	Middle	3.8	0.1	246	23.9	23.9	8.2	8.2	32.0	32.0	93.9 93.9	93.9	6.6		4.3	4.2	5 4	4	821367	806831
						6.6	0.2	241	23.9		9.2		32.0				6.6		4.4 5.9		4			1
					Bottom	6.6	0.2	278	23.8	23.8	8.2	8.2	32.0	32.0	93.9 94.0	94.0	6.6	6.6	6.1		4			
					1	0.6	0.2	219	23.0		0.2		52.0		54.0		0.0		0.1		4			<u> </u>

DA: Depth-Averaged

Water Quality Monitoring Results on 22 October 22 during Mid-Flood Tide

Nater Qual	ity Monit	oring Resu	Its on		22 October 22	during Mid-	Flood Ti	de																
Monitoring	Weather	Sea	Sampling	Water	Sampling Dep	h (m)	Current Speed	Current	Water Te	emperature (°C)	pl	Н	Salin	ity (ppt)	DO S	aturation (%)	Dissol Oxyg		Turbidity	(NTU)	Suspender (mg/		Coordinate HK Grid	Coordinate HK Grid
Station	Condition	Condition	Time	Depth (m)	Sampling Dep		(m/s)	Direction	Value	Average	Value	Average	Value	Average	Value	Average	Value	DA	Value	DA	Value	DA	(Northing)	(Easting)
					Surface	1.0	0.2	253	25.7	25.7	8.3	8.3	33.4	33.4	101.2	101.2	6.8		3.0		<2			
						1.0	0.2	251	25.7		8.3		33.4		101.2		6.8	6.7	4.2		<2			
IM10	Fine	Moderate	15:57	8.9	Middle	4.5	0.2	257	25.4	25.4	8.3	8.3	33.8	33.8	97.6	97.6	6.6		4.2	4.4	2	3	822260	809849
						4.5	0.1	262	25.4		8.3		33.8		97.6		6.6		5.2		3			
					Bottom	7.9 7.9	0.2	255 258	25.4 25.4	25.4	8.3 8.3	8.3	33.9 33.9	33.9	98.0 98.1	98.1	6.6 6.7	6.7	5.1 5.0		4			
						1.0	0.1	236	25.6		8.2		33.4		99.1		6.8		6.1		5			
					Surface	1.0	0.3	273	25.6	25.6	8.2	8.2	33.4	33.4	99.6	99.7	6.7		4.4		3			
	_					4.0	0.3	255	25.4		8.2		33.8		97.7		6.6	6.7	4.5	i	3			
IM11	Fine	Moderate	16:12	8.0	Middle	4.0	0.2	261	25.4	25.4	8.3	8.2	33.8	33.8	97.6	97.7	6.6		4.5	4.5	4	4	821523	810553
					Dettern	7.0	0.3	261	25.4	25.4	8.3	0.0	33.9	22.0	97.3	97.4	6.6	6.6	4.5	1	3			
					Bottom	7.0	0.3	267	25.4	25.4	8.3	8.3	33.9	33.9	97.4	97.4	6.6	0.0	3.0		3			
					Surface	1.0	0.3	276	26.4	26.4	8.2	8.2	31.9	32.0	105.9	105.9	7.1		4.6		3			
					Gunace	1.0	0.3	279	26.3	20.4	8.2	0.2	32.0	52.0	105.9	100.0	7.1	6.9	9.0		2			
IM12	Fine	Moderate	16:24	8.5	Middle	4.3	0.3	281	25.7	25.7	8.2	8.2	32.8	32.8	98.5	98.6	6.7	0.0	8.8	6.1	4	3	821144	811536
						4.3	0.4	285	25.7		8.2		32.8		98.6		6.7		4.0		3	-		
					Bottom	7.5	0.3	260	25.6	25.7	8.2	8.2	32.9	32.9	99.0 99.2	99.1	6.7	6.7	4.1		3			
						7.5	0.3	264	25.7		8.2		32.9				6.7		6.1		2			
					Surface	1.0 1.0	0.1	194 200	25.9 25.9	25.9	8.2 8.2	8.2	32.6 32.6	32.6	103.6 103.7	103.7	7.0 7.0		3.8 4.7		3			
						2.6	0.1	177	- 25.9		- 8.2		32.0		-		-	7.0	4.7		-			
SR1A	Fine	Moderate	17:03	5.2	Middle	2.6	0.0	181	-	-	-	-	-	-	-	-	-			4.7	-	3	819982	812656
						4.2	0.0	180	25.7		8.2		33.1		104.9		7.1		4.8		2			
					Bottom	4.2	0.0	175	25.7	25.7	8.2	8.2	33.1	33.1	105.1	105.0	7.1	7.1	5.6		<2			
					0(1.0	0.2	226	25.9	05.0	8.2		32.6	00.0	103.6	400.7	7.0		3.8		<2			
					Surface	1.0	0.2	220	25.9	25.9	8.2	8.2	32.6	32.6	103.7	103.7	7.0	7.0	4.7		<2			
SR2	Fine	Moderate	17:03	4.6	Middle	-	0.2	243	-	-	-	_	-	_	-	_	-	7.0	-	4.7	-	2	821439	814152
0112	1 110	Woderate	17.05	4.0	Wilddle	-	0.2	250	-		-	_	-		-	-	-		-	4.7	-	2	021400	014132
					Bottom	3.6	0.2	216	25.7	25.7	8.2	8.2	33.1	33.1	104.9	105.0	7.1	7.1	4.8		2			
						3.6	0.1	210	25.7		8.2		33.1		105.1		7.1		5.6		<2			
					Surface	1.0	0.1	258	24.4	24.4	8.2	8.2	32.1	32.0	93.9	93.9	6.5		2.6		3			
						1.0 4.8	0.1	259 275	24.3 23.9		8.2		32.0		93.8		6.5 6.5	6.5	2.8 5.8		2			
SR3	Fine	Moderate	16:08	9.5	Middle	4.8	0.1	275	23.9	23.9	8.2 8.2	8.2	32.1 32.1	32.1	93.1 93.1	93.1	6.5 6.5		5.8 5.9	5.2	4	4	822169	807589
						4.8	0.1	272	23.9		8.2		32.1		93.1		6.6		5.9 6.8		3			
					Bottom	8.5	0.1	273	23.9	23.9	8.2	8.2	32.0	32.0	94.1	94.0	6.6	6.6	7.2		5			
						1.0	0.2	181	23.8		8.2		32.0		94.0		6.6		5.3		13			
					Surface	1.0	0.0	181	23.8	23.8	8.2	8.2	32.0	32.0	94.0	94.0	6.6		5.3		13			
00/1	-		17.05			4.6	0.0	183	23.7		8.2		32.1				6.6	6.6	7.7		15			
SR4A	Fine	Moderate	17:25	9.2	Middle	4.6	0.0	186	23.7	23.7	8.2	8.2	32.1	32.1	92.9 92.9	92.9	6.5	ľ	7.9	7.9	14	15	817187	807827
					Bottom	8.2	0.0	168	23.7	23.7	8.3	8.3	32.1	32.1	93.0	93.1	6.6	6.6	10.6		16			
					DUILUITI	8.2	0.0	170	23.7	23.1	8.3	0.3	32.1	32.1	93.2	93.1	6.6	0.0	10.7	<u> </u>	18			
					Surface	1.0	-	-	26.8	26.8	8.2	8.2	32.7	32.7	104.8	104.8	7.0		8.9		4			
					Guildoo	1.0	-	-	26.8	20.0	8.2	0.2	32.7	02.1	104.8	104.0	7.0	7.0	6.5		4			
SR8	Fine	Moderate	16:29	4.8	Middle	-	-	-	-	-	-	-	-	-	-	-	-		-	6.6	-	3	820393	811603
						-	-	-	-		-		-		-		-		-		-	-		2
					Bottom	3.8	-	-	25.7	25.7	8.2	8.2	33.0	33.0	102.0	102.2	6.9	6.9	6.3	l	<2			
						3.8	-	-	25.7		8.2		33.0		102.3		6.9		4.6		<2			

DA: Depth-Averaged

Water Quality Monitoring _

Water Qual	•	•	Its on		25 October 22	during Mid-	<u>Ebb Ti</u> de	1																
Monitoring	Weather	Sea	Sampling	Water	Sampling Dep	th (m)	Current Speed	Current	Water Te	emperature (°C)		pН	Salin	nity (ppt)		aturation (%)	Dissol Oxyg		Turbidity	/(NTU)	Suspende (mg		Coordinate HK Grid	Coordinate HK Grid
Station	Condition	Condition	Time	Depth (m)	Sampling Dep	un (m)	(m/s)	Direction	Value	Average	Value	Average	Value	Average	Value	Average	Value	DA	Value	DA	Value	DA	(Northing)	(Easting)
					Surface	8.0	0.4	204	25.0	25.0	8.2	8.2	35.2	35.2	96.1 96.1	96.1	6.5		7.1		7			
					Gunade	8.0	0.4	211	25.0	20.0	8.2	0.2	35.2	00.2		00.1	6.5	6.5	7.2		8			
C1	Fine	Moderate	12:08	8.0	Middle	8.0	0.3	199	25.0	25.0	8.2	8.2	35.2	35.2	95.2	95.2	6.4		7.7	9.9	8	8	815605	804225
						8.0	0.3	206	25.0		8.2		35.2		95.1		6.4		7.7	-	7			
					Bottom	8.0 8.0	0.3	218 223	24.9 24.9	24.9	8.2 8.2	8.2	35.2 35.2	35.2	96.6 96.8	96.7	6.5 6.6	6.6	14.9 14.7	_	7			
						8.0	0.3	168	24.9 25.1										2.7		8			
					Surface	11.2	0.1	175	25.1	25.1	8.2 8.2	8.2	33.6 33.6	33.6	98.3 98.3	98.3	6.7 6.7		2.7	-	6			
						11.2	0.1	186	25.0				33.7		97.7		6.7	6.7	3.3	-	5			
C2	Fine	Moderate	11:10	11.2	Middle	11.2	0.1	191	25.0	25.0	8.2 8.2	8.2	33.7	33.7	97.6	97.7	6.7		3.3	6.4	6	6	825693	806955
					_	11.2	0.2	149	24.9		8.2		33.9		97.1		6.6		13.7		7			
					Bottom	11.2	0.2	141	25.0	25.0	8.2	8.2	33.9	33.9	97.2	97.2	6.6	6.6	13.1		6			
					0	8.2	0.4	66	25.0	05.0	8.2		32.2	00.0	91.6	04.0	6.3		1.3		5			
					Surface	8.2	0.3	72	25.0	25.0	8.2	8.2	32.2	32.2	92.1	91.9	6.3	6.5	1.4		4			
C3	Fine	Moderate	12:16	8.2	Middle	8.2	0.3	94	25.0	25.0	8.2	8.2	32.2	32.2	95.8	96.1	6.6	0.5	2.4	2.4	5	4	822100	817786
03	Fille	Moderate	12.10	0.2	IVIIGUIE	8.2	0.3	89	25.0	25.0	8.2	0.2	32.2	32.2	96.4	90.1	6.6		2.5	2.4	4	4	022100	01//00
					Bottom	8.2	0.3	78	25.0	25.0	8.2 8.3	8.2	32.2	32.2	98.0 99.4	98.7	6.8	6.8	3.3		4			
					Dottom	8.2	0.3	84	25.0	25.0	8.3	0.2	32.2	52.2		30.7	6.8	0.0	3.2		4			
					Surface	7.4	0.2	188	25.0	25.0	8.2	8.2	34.7	34.7	97.1 96.9	97.0	6.6		6.2		4			
						7.4	0.1	191	25.0		8.2		34.7	•			6.6	6.6	6.4	-	4			
IM1	Fine	Moderate	11:56	7.4	Middle	7.4	0.2	200	25.0	25.0	8.2 8.2	8.2	34.9	34.9	95.7 95.7	95.7	6.5 6.5		11.5	11.2	6	6	818333	806460
						7.4	0.2	194	25.0				34.9						11.9	-	8			
					Bottom	7.4	0.2	204 204	25.0 25.0	25.0	8.2 8.2	8.2	35.0 35.0	35.0	96.9 97.0	97.0	6.6 6.6	6.6	15.5 15.6	-	8			
						8.2	0.1	182	25.0								6.6		4.6		8			
					Surface	8.2	0.1	184	25.0	25.0	8.3 8.3	8.3	34.7 34.7	34.7	97.5 97.4	97.5	6.6		4.6	-	7			
						8.2	0.2	163	24.9		8.3		34.8		96.2		6.5	6.6	12.1	-	8			
IM2	Fine	Moderate	11:51	8.2	Middle	8.2	0.1	163	24.9	24.9	8.3	8.3	34.8	34.8	96.3	96.3	6.5		11.6	8.4	8	8	819197	806220
						8.2	0.1	188	24.9		8.2		34.7		97.0		6.6		8.7		7			
					Bottom	8.2	0.2	187	24.9	24.9	8.2	8.2	34.7	34.7	97.2	97.1	6.6	6.6	9.0	-	9			
					Curtaan	7.8	0.2	106	25.0	25.0	8.2	0.0	33.8	22.0	99.1	00.0	6.8		2.3		8			
					Surface	7.8	0.2	103	25.0	25.0	8.2	8.2	33.9	33.9	98.9	99.0	6.7	6.7	2.3	1	8			
IM7	Fine	Moderate	11:32	7.8	Middle	7.8	0.2	114	24.9	24.9	8.2	8.2	34.0	34.1	97.1	97.0	6.6	0.7	3.6	4.7	5	6	821372	806848
111/17	FILIE	wouerate	11.32	1.0	WILCOLE	7.8	0.2	109	24.9	24.9	8.2	0.2	34.1	34.1	96.9	97.0	6.6		3.9	4.7	4	U	021312	000048
					Bottom	7.8	0.2	108	24.9	24.9	8.2	8.2	34.4	34.4	95.4	95.5	6.5	6.5	8.1		6			
					Dottom	7.8	0.2	111	24.9	27.3	8.2	0.2	34.4	57.4	95.5	33.3	6.5	0.5	8.3		6			

DA: Depth-Averaged

Water Quality Monitoring

Water Quality Monitoring Results on 25 October 22 during Mid-Ebb Tide DO Saturation Current Dissolved Suspended Solids Water Temperature (°C) pН Salinity (ppt) Turbiditv(NTU) Coordinate Coordinate Weather Sea Sampling Water Monitoring Speed Current (%) Oxygen (mg/L) Sampling Depth (m) HK Grid HK Grid Station Direction DA Average Value DA DA Condition Condition Time Depth (m) (m/s) Value Average Value Value Average Average Value Value Value (Northing) (Easting) 0.2 7.8 75 24.6 8.3 31.3 100.6 7.0 1.6 5 8.3 31.3 100.6 Surface 24.6 7.8 0.2 70 24.6 8.3 31.3 100.5 7.0 1.6 7 7.0 7.8 2.4 5 0.2 92 24.6 8.3 31.3 100.6 7.0 IM10 Fine Moderate 11:11 7.8 Middle 24.6 8.3 31.3 100.7 2.1 6 822247 809834 8.3 31.3 100.8 7.8 0.3 88 24.6 7.0 2.5 7 7.8 0.3 31.3 101.3 2.4 5 81 24.6 8.3 7.1 7.1 8.3 31.3 101.4 Bottom 24.6 7.1 31.4 101.5 7.8 8.4 0.3 77 24.6 2.4 4 8.6 0.3 82 24.7 8.3 31.7 100.0 6.9 1.1 5 31.7 24.7 8.3 100.1 Surface 8.6 0.3 75 24.7 8.3 31.7 100.1 7.0 1.1 6 7.0 8.6 0.2 83 24.7 8.3 31.7 100.5 7.0 1.6 5 IM11 Fine Moderate 11:18 8.6 Middle 24.7 8.3 31.7 100.6 1.8 5 821481 810554 100.7 8.6 0.3 90 24.7 8.3 31.7 7.0 1.5 5 8.6 0.3 82 24.6 8.3 31.7 101.2 7.0 2.8 4 7.1 Bottom 24.6 8.3 31.7 101.5 8.6 0.3 83 24.6 8.3 31.7 101.8 7.1 2.8 4 7.8 0.3 91 24.7 8.2 31.7 100.2 7.0 1.1 6 31.7 100.3 8.2 Surface 24.7 7.8 8.2 31.7 100.4 7.0 4 0.4 90 24.7 1.1 7.0 7.8 0.3 106 24.7 8.2 31.7 100.8 7.0 2.1 6 IM12 Fine Moderate 11:23 7.8 Middle 24.7 8.2 31.7 100.9 1.8 6 821150 811535 7.8 0.4 107 24.7 8.2 31.7 101.0 7.0 2.1 6 7.8 0.3 88 24.7 8.2 31.6 101.8 7.1 2.3 5 24.7 8.2 31.6 102.1 7.1 Bottom 8.2 31.6 102.4 7.1 2.3 7 7.8 0.4 85 24.7 4.8 0.1 8.2 31.6 96.7 26 24.6 6.7 2.5 4 8.2 31.6 24.6 96.8 Surface 96.9 4.8 0.1 8.2 31.6 6.7 25 24.6 2.6 4 6.7 4.8 0.0 31 -------SR1A Fine 11:45 4.8 Middle -2.8 4 819981 812655 Moderate ---4.8 0.0 37 -------4.8 0.0 31.6 37 24.6 8.2 97.1 6.8 3.1 4 Bottom 24.6 8.2 31.6 97.3 6.8 4.8 82 31.6 97.5 6.8 0.0 35 24.6 3.1 5 5.0 0.3 67 24.8 8.2 31.6 101.1 7.0 1.6 6 8.2 31.6 101.3 24.8 Surface 101.5 31.6 5.0 0.3 74 24.8 8.2 7.0 1.6 6 7.0 0.3 54 -------SR2 2.2 6 821455 814160 Fine 11:58 5.0 Middle --Moderate -0.3 52 --5.0 0.3 71 24.7 8.2 31.7 102.4 7.1 2.9 5 7.2 Bottom 24.7 8.2 31.6 102.7 5.0 0.3 76 24.7 8.2 31.6 102.9 7.2 2.8 6 9.4 0.2 143 25.1 8.2 33.6 99.6 6.8 2.4 6 8.2 33.6 99.6 Surface 25.1 9.4 0.2 25.1 8.2 33.6 99.5 6.8 2.4 144 6 6.7 9.4 0.2 139 25.0 8.2 33.9 97.4 6.6 6.4 5 SR3 11:26 9.4 Middle 8.2 33.9 97.4 7.2 6 822161 807563 Fine Moderate 25.0 8.2 33.9 97.3 9.4 0.2 137 25.0 6.6 6.7 6 9.4 0.1 133 25.0 8.3 34.2 97.8 6.7 12.4 5 25.0 8.3 34.2 97.9 6.7 Bottom 94 01 129 25.0 83 34.2 97.9 67 127 6 9.2 0.0 83 25.0 8.3 34.8 96.6 6.6 5.5 9 25.0 8.3 34.8 96.6 Surface 9.2 0.1 80 25.0 8.3 34.8 96.6 6.6 5.6 9 6.6 9.2 0.1 95 25.0 8.3 10 34.8 95.9 6.5 7.2 SR4A 12:26 9.2 Middle 25.0 8.3 34.8 95.9 7.0 9 817181 807812 Moderate Fine 9.2 0.1 93 25.0 8.3 34.8 95.9 6.5 7.4 8 9.2 0.0 99 25.0 8.3 34.8 97.3 6.6 8.3 10 6.6 25.0 8.3 34.8 97.4 Bottom 9.2 0.0 102 25.0 8.3 34.8 97.4 6.6 8.3 8 4.6 -24.7 8.2 31.5 101.4 7.1 2.4 5 31.5 Surface 24.7 8.2 101.6 4.6 -8.2 31.5 7.1 24.6 101.8 2.3 5 7.1 ----SR8 11:28 4.6 3.1 5 820374 811630 Fine Moderate Middle --4.6 -24.6 8.2 31.5 102.3 7.1 3.8 6 -102.7 24.6 8.2 31.4 7.2 Bottom 4.6 24.6 8.2 31.4 103.0 7.2 3.9 4

DA: Depth-Averaged

Calm: Small or no wave; Moderate: Between calm and rough; Rough : White capped or rougher

Water Quality Monitoring

Water Quality Monitoring Results on 25 October 22 during Mid-Flood Tide DO Saturation Current Dissolved Suspended Solids Water Temperature (°C) pН Salinity (ppt) Turbidity(NTU) Coordinate Coordinate Weather Sea Sampling Water Monitoring Speed Current (%) Oxygen (mg/L) Sampling Depth (m) HK Grid HK Grid Station Direction Value DA DA (m/s) Value Average DA (Easting) Condition Condition Time Depth (m) Value Average Value Average Average Value Value Value (Northing) 0.4 25.0 8.0 28 8.2 35.2 93.8 6.4 10.9 11 Surface 25.0 8.2 35.2 93.8 8.0 0.4 21 25.0 8.2 35.2 93.8 6.4 10.8 11 6.4 8.0 0.4 19 24.9 8.2 35.2 93.9 6.4 11.1 12 8.2 35.2 12.2 C1 8.0 94.0 12 815630 804256 Fine Moderate 06:45 Middle 24.9 8.2 35.2 94.0 8.0 0.4 19 24.9 6.4 11.3 12 0.4 35.2 14.9 12 8.0 43 24.9 8.2 95.0 6.4 8.2 35.2 6.5 Bottom 24.9 95.1 35.2 95.2 8.0 0.4 39 24.9 8.2 6.5 14.3 12 10.6 0.5 4 25.1 8.2 33.6 98.2 6.7 2.9 6 8.2 33.6 98.2 Surface 25.1 98.2 10.6 0.5 7 25.1 8.2 33.6 6.7 3.0 6 6.7 10.6 0.4 6 25.0 8.2 33.8 97.2 6.6 4.2 7 8.2 33.8 97.2 C2 07:51 10.6 25.0 7.5 6 825679 806934 Fine Moderate Middle 10.6 0.5 2 25.0 8.2 33.8 97.1 6.6 4.3 6 10.6 0.4 2 24.9 8.2 33.9 96.9 6.6 15.2 5 8.2 33.9 97.0 6.6 Bottom 24.9 10.6 0.5 357 24.9 8.2 33.9 97.0 6.6 15.7 5 8.8 0.5 1.0 267 25.0 8.0 31.9 84.7 5.8 6 25.0 8.0 31.9 84.7 Surface 8.8 0.4 270 25.0 8.0 31.9 84.7 5.8 1.0 5 5.9 8.8 0.4 270 25.0 8.0 31.9 85.0 5.9 2.9 6 8.0 85.1 C3 Fine Moderate 07:22 8.8 Middle 25.0 31.8 2.6 5 822104 817802 8.8 0.4 277 25.0 8.0 31.8 85.1 5.9 3.0 4 8.8 0.4 276 25.0 8.0 31.8 86.0 5.9 4.0 6 8.0 31.8 86.3 6.0 Bottom 25.0 31.8 86.5 6.0 8.8 0.5 282 25.0 8.0 3.8 5 6.8 0.3 25.0 8.2 6.5 7.6 11 8 34.6 95.5 Surface 25.0 8.2 34.6 95.5 6.8 0.3 14 25.0 8.2 34.6 95.4 6.5 7.6 9 6.5 6.8 0.2 33 25.0 8.2 34.6 95.3 6.5 8.2 8 8.2 34.6 95.3 IM1 Fine Moderate 07:00 6.8 Middle 25.0 9.3 9 818354 806478 6.8 0.3 8.2 34.6 95.3 6.5 26 25.0 8.3 9 6.8 0.2 24.9 8.2 34.7 96.0 6.5 9 11.9 8 6.5 8.2 34.7 96.1 24.9 Bottom 8.2 34.7 96.1 6.5 6.8 0.2 3 24.9 12.3 8 7.7 0.3 8 24.9 8.2 34.6 96.6 6.6 5.2 14 8.2 34.6 96.6 Surface 24.9 7.7 0.3 15 24.9 8.2 34.6 96.6 6.6 5.2 12 6.6 7.7 0.2 16 24.9 8.2 34.7 96.9 6.6 5.1 12 7.7 8.2 34.7 96.9 5.2 806238 IM2 Fine Moderate 07:05 Middle 24.9 11 819161 7.7 0.3 10 24.9 8.2 34.7 96.9 6.6 5.1 13 7.7 0.3 31 24.8 8.2 34.7 97.7 6.7 5.5 8 34.7 97.8 6.7 Bottom 24.8 8.2 7.7 0.3 37 24.8 8.2 34.7 97.9 6.7 5.5 9 8.2 8.3 2.2 0.3 6 25.0 33.7 98.4 6.7 8 33.7 98.3 Surface 25.0 8.3 8.2 0.3 10 25.0 8.3 33.8 98.2 6.7 2.2 10 6.6 8.2 0.3 347 24.9 8.3 34.3 96.0 6.5 4.6 6 IM7 Fine Moderate 07:28 8.2 Middle 24.9 8.3 34.3 96.0 4.4 7 821343 806825 8.2 350 24.9 8.3 34.3 95.9 6.5 4.7 0.2 6 8.2 0.2 13 24.9 8.3 34.4 96.1 6.6 6.3 6 34.4 24.9 8.3 96.2 6.6 Bottom 8.3 34.4 96.3 6.6 6.2 8.2 0.2 8 24.9 8

DA: Depth-Averaged

Calm: Small or no wave; Moderate: Between calm and rough; Rough : White capped or rougher

Water Quality Monitoring

Water Quality Monitoring Results on 25 October 22 during Mid-Flood Tide DO Saturation Dissolved Suspended Solids Current Water Temperature (°C) pН Salinity (ppt) Turbidity(NTU) Coordinate Coordinate Weather Sea Sampling Water Monitoring Speed Current (%) Oxygen (mg/L) Sampling Depth (m) HK Grid HK Grid Station Direction DA Value DA DA Condition Condition Time Depth (m) (m/s) Value Average Value Average Value Average Average Value Value Value (Northing) (Easting) 0.4 295 8.0 24.6 8.2 31.6 99.2 6.9 1.0 5 8.2 31.6 99.3 Surface 24.6 8.0 0.4 292 24.6 8.2 31.6 99.4 6.9 1.0 6 7.0 0.4 100.1 1.9 5 8.0 307 24.6 8.2 31.6 7.0 IM10 Fine Moderate 08:25 8.0 Middle 24.6 8.2 31.6 100.3 1.8 5 822235 809829 8.2 100.5 8.0 0.4 301 24.6 31.6 7.0 1.9 4 101.6 2.3 5 8.0 0.4 313 24.6 8.3 31.6 7.1 7.2 8.3 31.6 102.1 Bottom 24.6 102.6 7.2 8.3 31.6 7 8.0 0.4 305 24.6 2.4 8.4 293 2.1 0.5 24.7 8.3 31.6 97.5 6.8 5 31.6 24.7 8.3 97.6 Surface 8.4 0.5 297 24.7 8.3 31.5 97.7 6.8 2.1 4 6.8 8.4 0.4 266 24.7 8.3 31.5 98.2 6.8 3.2 7 IM11 Fine Moderate 08:19 8.4 Middle 24.7 8.3 31.5 98.4 3.1 5 821510 810557 8.4 0.5 272 24.7 8.3 31.5 98.5 6.8 3.1 5 8.4 0.4 288 24.7 8.3 31.5 99.5 6.9 4.0 5 31.4 7.0 Bottom 24.7 8.3 99.8 8.4 0.4 293 24.7 8.3 31.4 100.1 7.0 4.0 4 7.8 0.4 287 1.3 24.6 8.2 31.6 97.9 6.8 5 8.2 31.6 98.0 Surface 24.6 7.8 289 8.2 31.6 98.0 6.8 4 0.5 24.6 1.3 6.9 7.8 0.5 279 24.6 8.2 31.6 98.6 6.9 2.3 5 IM12 Fine Moderate 08:13 7.8 Middle 24.6 8.2 31.6 98.8 2.2 5 821184 811528 7.8 0.5 283 24.6 8.2 31.6 99.0 6.9 2.4 5 7.8 0.4 281 24.6 8.2 31.5 100.0 7.0 3.0 5 24.6 8.2 31.5 100.5 7.0 Bottom 8.2 31.5 100.9 7.0 7.8 0.4 282 24.6 3.1 6 4.4 0.0 210 24.4 8.2 31.6 99.6 7.0 5.8 6 8.2 31.6 24.4 100.0 Surface 100.3 4.4 8.2 31.6 7.0 0.1 215 24.4 5.7 4 7.0 4.4 0.0 222 -------SR1A 07:52 4.4 Middle -5.9 5 819970 812665 Fine Moderate ---4.4 0.1 218 -------4.4 31.6 100.7 -209 24.3 8.2 7.0 6.0 4 Bottom 24.4 8.2 31.6 100.8 7.1 82 31.5 100.9 7.1 4.4 0.0 211 24.4 6.0 4 5.8 0.1 241 24.7 8.2 31.6 94.7 6.6 1.7 4 8.2 31.6 94.7 24.7 Surface 94.7 31.6 5.8 0.1 234 24.7 8.2 6.6 1.7 3 6.6 0.1 240 -------SR2 5.8 2.1 4 821456 814167 Fine 07:41 Middle --Moderate -0.1 243 --5.8 0.0 219 24.7 8.2 31.6 94.8 6.6 2.6 5 6.6 Bottom 24.7 8.2 31.6 94.9 5.8 0.1 211 24.7 8.2 31.6 94.9 6.6 2.6 4 9.2 0.4 346 25.1 8.2 33.6 98.9 6.7 3.0 4 8.2 33.6 98.8 Surface 25.1 9.2 0.4 344 25.1 8.2 33.6 98.7 6.7 3.2 5 6.7 9.2 0.4 333 25.0 8.2 34.1 96.7 6.6 10.3 5 SR3 07:35 9.2 Middle 8.2 34.1 96.7 9.0 5 822153 807585 Fine Moderate 25.0 9.2 8.2 34.1 0.4 329 25.0 96.7 6.6 10.9 4 9.2 0.4 5 329 24.9 8.2 34.2 97.3 6.6 13.3 24.9 8.2 34.2 97.4 6.6 Bottom 92 0.5 328 24.9 82 34.2 97 4 66 13.2 5 9.0 0.0 197 25.0 8.1 34.8 95.2 6.5 8.2 14 25.0 8.1 34.8 95.2 Surface 9.0 0.1 200 25.0 8.1 34.8 95.2 6.5 8.2 14 6.5 9.0 0.0 230 25.0 14 8.0 34.9 95.0 6.5 10.2 SR4A 06:27 9.0 Middle 25.0 8.0 34.9 95.0 10.0 15 817175 807821 Moderate Fine 9.0 0.0 234 24.9 8.0 34.9 95.0 6.4 10.4 14 9.0 0.0 193 15 24.9 8.0 34.9 95.0 6.4 11.7 6.5 24.9 8.0 34.9 95.0 Bottom 9.0 0.1 187 24.9 8.0 34.9 95.0 6.5 11.6 16 4.2 -24.7 8.3 31.4 101.4 7.1 2.4 6 31.4 Surface 24.7 8.3 101.6 4.2 -24.7 8.3 31.4 7.1 101.7 2.4 5 7.1 ----SR8 4.2 3.1 5 820372 811605 Fine Moderate 08:08 Middle --4.2 -24.6 8.3 31.4 102.1 7.1 3.7 4 -24.6 8.3 31.4 102.4 7.2 Bottom 4.2 24.6 8.3 31.4 102.7 7.2 3.7 4

DA: Depth-Averaged

Calm: Small or no wave; Moderate: Between calm and rough; Rough : White capped or rougher

Water Quality Monitoring Water Quality Monitoring Results on

sults on 27 October 22 during Mid-Ebb Tide

Water Qual	ity Monite	oring Resu	lts on		27 October 22	during Mid-	Ebb lide																	
Monitoring	Weather	Sea	Sampling	Water	Sampling Dep	th (m)	Current Speed	Current	Water Te	emperature (°C)	P	н	Salin	ity (ppt)		aturation (%)	Disso Oxy		Turbidity	(NTU)	Suspende (mg		Coordinate HK Grid	Coordinate HK Grid
Station	Condition	Condition	Time	Depth (m)	Sampling Dep		(m/s)	Direction	Value	Average	Value	Average	Value	Average	Value	Average	Value	DA	Value	DA	Value	DA	(Northing)	(Easting)
					Surface	1.0	0.3	196	25.3	25.3	8.3	8.3	33.7	33.7	102.9	102.9	7.0		2.3		7			
					Sunace	1.0	0.2	189	25.2	20.0	8.3 8.3	0.5	33.7	55.7	102.8	102.9	7.0 7.0	6.8	2.4		6			
C1	Fine	Moderate	13:40	8.4	Middle	4.2	0.2	207	24.7	24.7	8.3	8.3	34.6	34.6	96.1	96.1	6.6	0.0	7.8	7.6	8	7	815632	804246
01	1 1110	Woderate	13.40	0.4	Widdle	4.2	0.2	207	24.7	27.7	8.3	0.5	34.6	04.0	96.0	30.1	6.6		8.2	7.0	7	'	013032	004240
					Bottom	7.4	0.3	199	24.7	24.7	8.2 8.2	8.2	34.7	34.7	96.4	96.6	6.6	6.6	12.5		7			
					Bottom	7.4	0.2	200	24.7			0.2	34.7	0	96.8	00.0	6.6	0.0	12.6		8			
					Surface	1.0	0.0	166	25.2	25.2	8.3 8.3	8.3	32.9	32.9	97.3	97.2	6.6 6.6		4.8		4			
						1.0	0.1	167	25.2				33.0		97.1			6.6	5.1	_	6			
C2	Fine	Moderate	12:41	11.1	Middle	5.6	0.0	153	25.0	25.0	8.3	8.3	33.4	33.5	95.9	95.9	6.6		9.1	8.4	8	9	825704	806965
-						5.6	0.0	150	25.0		8.3		33.5		95.9		6.6		9.5	_	9	-		
					Bottom	10.1	0.0	149	25.0	25.0	8.3	8.3	33.7	33.7	95.9	96.0	6.6	6.6	11.0	-	12			
						10.1	0.0	151	25.0		8.3		33.7		96.0		6.6		10.8		13			
					Surface	1.0	0.2	81	25.1	25.1	8.3 8.3	8.3	31.9	31.9	96.4	96.4	6.6 6.6		2.7	-	6			
						1.0	0.2	77	25.1				31.9		96.4		6.6	6.6	2.7	-	7			
C3	Fine	Moderate	13:32	8.2	Middle	4.1	0.2	56	25.2	25.2	8.3	8.3	31.9	31.9	96.4	96.5	6.6		3.1	3.3	7	8	822101	817824
						4.1	0.2	61	25.2		8.3		31.9		96.5		6.6		3.2	-	8			
					Bottom	7.2	0.2	64 59	25.5 25.6	25.6	8.3 8.3	8.3	31.7 31.6	31.7	97.2 97.6	97.4	6.7 6.7	6.7	4.1	-	10			
																			4.1	1	9			
					Surface	1.0	0.1	171 174	25.4 25.4	25.4	8.3 8.3	8.3	34.3 34.3	34.3	101.6 101.5	101.6	6.9 6.9		4.2	-	8			
						3.3	0.1	174	23.4				34.5		95.5		6.5	6.7	7.7	-	8			
IM1	Fine	Moderate	13:27	6.5	Middle	3.3	0.1	168	24.7	24.7	8.3 8.3	8.3	34.5	34.5	95.3	95.4	6.5		7.7	7.6	8	9	818338	806457
						5.5	0.2	100	24.7		8.3		34.5		94.4		6.5		10.8	-	9			
					Bottom	5.5	0.1	187	24.7	24.7	8.3	8.3	34.5	34.5	94.4	94.4	6.4	6.5	10.8	-	10			
						1.0	0.1	179	25.3				34.2		100.8				4.6		8			
					Surface	1.0	0.1	173	25.3	25.3	8.3 8.3	8.3	34.2	34.2	100.7	100.8	6.8 6.8		4.7	-	9			
						3.7	0.1	158	24.7		8.3		34.4		96.2		6.6	6.7	8.1	-	7			
IM2	Fine	Moderate	13:22	7.4	Middle	3.7	0.1	156	24.7	24.7	8.3	8.3	34.4	34.4	96.2	96.2	6.6		8.1	6.6	8	8	819181	806253
						6.4	0.1	173	24.7				34.5		96.6		6.6		7.0		8			
					Bottom	6.4	0.1	166	24.7	24.7	8.3 8.3	8.3	34.5	34.5	96.7	96.7	6.6	6.6	7.0		7			
	i i				0(1.0	0.2	75	25.3	05.0			33.0	00.0	101.2	404.0	6.9		1.3	Ì	8			
					Surface	1.0	0.2	78	25.3	25.3	8.3 8.3	8.3	33.0	33.0	101.2	101.2	6.9	~ ~	1.4	1	8	1		
18.47	Fine	Madaxat-	12:05	0.4	Middle	4.2	0.1	103	24.8	24.0	8.2	0.0	34.1	24.4	96.2	00.0	6.6	6.8	2.9	1	9		004005	000000
IM7	Fine	Moderate	13:05	8.4	Middle	4.2	0.1	106	24.8	24.8	8.2	8.2	34.1	34.1	96.2	96.2	6.6		3.0	4.4	9	9	821365	806823
					Battam	7.4	0.1	99	24.7	24.7	8.2	0.0	34.3	24.2	96.6	96.7	6.6	6.6	9.0	1	9	1		
					Bottom	7.4	0.1	102	24.7	24.7	8.2	8.2	34.3	34.3	96.7	90.7	6.6	6.6	8.7	1	9	1		

DA: Depth-Averaged

Calm: Small or no wave; Moderate: Between calm and rough; Rough : White capped or rougher

Water Quality Monitoring

Water Quality Monitoring Results on 27 October 22 during Mid-Ebb Tide DO Saturation Suspended Solids Dissolved Curren Sampling Water Temperature (°C) рH Salinity (ppt) Turbidity(NTU) Coordinate Coordinate Weather Sea Water Monitoring Speed Current (%) Oxygen (mg/L) Sampling Depth (m) HK Grid HK Grid Station Direction DA DA DA Condition Condition Time Depth (m) (m/s) Value Average Value Average Value Average Value Average Value Value Value (Northing) (Easting) 0.1 1.0 62 24.7 8.3 30.7 99.1 6.9 1.1 6 30.7 Surface 24.7 8.3 99.1 1.0 0.2 65 24.6 8.3 30.8 99.0 6.9 1.1 7 6.9 3.9 0.1 2.5 64 24.6 8.3 30.9 6.9 7 99.0 IM10 Fine Moderate 12:30 7.8 Middle 24.6 8.3 30.9 99.1 2.2 7 822257 809820 99.2 2.4 3.9 0.1 70 24.6 8.3 30.9 6.9 6 7 6.8 0.2 88 24.6 8.3 30.9 99.8 7.0 3.1 7.0 8.3 30.9 99.9 Bottom 24.6 30.9 100.0 8 6.8 0.2 94 24.6 8.3 7.0 3.1 0.1 1.3 1.0 92 24.6 8.3 31.3 100.5 7.0 8 31.3 Surface 24.6 8.3 100.5 1.0 0.1 98 24.6 8.3 31.3 100.4 7.0 1.3 9 7.0 4.1 0.2 67 24.6 8.3 31.4 100.3 7.0 2.6 8 IM11 Fine Moderate 12:39 8.2 Middle 24.6 8.3 31.4 100.3 2.5 8 821495 810529 4.1 0.2 63 24.6 8.3 31.4 100.3 7.0 2.5 7 7.2 0.2 108 24.6 8.3 31.5 100.5 7.0 3.5 7 31.4 Bottom 24.6 8.3 100.6 7.0 7.2 0.1 111 24.6 8.3 31.4 100.7 7.0 3.4 7 1.0 0.2 1.6 9 82 24.6 8.3 31.5 100.6 7.0 31.5 8.3 100.5 Surface 24.6 1.0 8.3 31.5 100.4 7.0 1.6 0.2 80 24.6 8 7.0 3.6 0.1 82 24.6 8.3 31.5 100.3 7.0 2.5 8 IM12 Fine Moderate 12:43 7.2 Middle 24.6 8.3 31.5 100.3 2.6 8 821157 811528 3.6 0.1 75 24.6 8.3 31.5 100.3 7.0 2.6 8 6.2 0.2 108 24.6 8.3 31.5 100.8 7.0 3.7 7 8.3 31.5 100.9 7.0 Bottom 24.6 8.3 31.5 100.9 7.0 3.6 6.2 0.2 108 24.6 7 1.0 0.0 24.5 8.3 31.6 100.7 3.2 15 7.0 7 31.6 24.5 8.3 100.7 Surface 31.6 1.0 8.3 100.6 7.0 15 24.5 3.3 7 -7.0 2.1 0.0 354 -------SR1A Fine 13:03 4.2 Middle -3.9 8 819973 812655 Moderate ---2.1 0.1 357 -------3.2 8.3 -2 24.4 31.6 100.6 7.0 4.5 8 Bottom 24.5 8.3 31.6 100.6 7.0 83 31.6 100.6 7.0 3.2 0.0 8 24.5 4.6 9 1.0 0.2 45 24.8 8.3 31.6 101.2 7.0 2.7 7 8.3 31.6 24.8 101.2 Surface 8.3 31.6 101.1 1.0 0.2 38 24.8 7.0 2.8 6 7.0 0.1 63 -------SR2 5.0 29 7 821445 814146 Fine 13:15 Middle -Moderate --0.1 64 -4.0 0.2 48 24.8 8.3 31.6 100.9 7.0 3.0 6 7.0 Bottom 24.8 8.3 31.5 100.9 4.0 0.2 42 24.8 8.3 31.5 100.8 7.0 3.0 7 1.0 0.1 124 25.1 8.3 32.6 100.0 6.9 2.3 8 8.3 32.6 99.9 Surface 25.1 1.0 0.1 25.1 8.3 32.7 99.8 6.8 2.4 127 7 6.8 4.5 0.1 132 25.0 8.3 33.2 98.3 6.7 4.1 6 SR3 12:59 8.9 Middle 8.3 33.2 98.3 5.1 7 822139 807556 Fine Moderate 25.0 33.2 98.2 4.5 0.1 129 25.0 8.3 6.7 3.9 6 7.9 6 0.1 97 24.9 8.3 34.0 98.3 6.7 9.0 24.9 8.3 34.0 98.3 6.7 Bottom 79 01 94 24.9 83 34.0 98.3 67 90 6 1.0 0.1 53 25.2 8.4 34.3 101.7 6.9 4.0 7 25.2 8.4 34.3 101.7 Surface 1.0 0.1 58 25.2 8.4 34.3 101.6 6.9 4.0 7 6.9 4.4 0.0 51 25.1 8.4 34.4 100.9 6.9 3.8 8 SR4A 13:55 8.8 Middle 25.1 8.4 34.4 100.9 4.0 8 817171 807833 Fine Moderate 4.4 0.0 54 25.1 8.4 34.4 100.8 6.8 3.8 7 7.8 0.0 37 25.0 8.4 34.5 99.9 6.8 4.1 8 6.8 25.0 8.4 34.5 99.9 Bottom 7.8 0.0 41 25.0 8.4 34.5 99.8 6.8 4.1 8 1.0 -24.7 8.3 31.5 101.5 7.1 3.0 6 31.5 Surface 24.7 8.3 101.5 1.0 -24.7 8.3 31.5 101.5 7.1 3.1 7 7.1 --SR8 12:48 3.6 7 820387 811615 Fine Moderate 4.6 Middle ---3.6 -24.7 8.3 31.5 101.5 7.1 4.1 7 24.7 8.3 31.5 101.6 Bottom 7.1 3.6 24.7 8.3 31.5 101.6 7.1 4.1 7

DA: Depth-Averaged

Calm: Small or no wave; Moderate: Between calm and rough; Rough : White capped or rougher

Water Quality Monitoring

Water Quality Monitoring Results on 27 October 22 during Mid-Flood Tide DO Saturation Suspended Solids Dissolved Curren Water Temperature (°C) pН Salinity (ppt) Turbiditv(NTU) Coordinate Coordinate Weather Sea Sampling Water Monitoring Speed Current (%) Oxygen (mg/L) Sampling Depth (m) HK Grid HK Grid Station Direction DA DA Value Value Average Value DA (Northing) Condition Condition Time Depth (m) (m/s) Value Average Value Average Average Value Value (Easting) 0.5 24.7 1.0 35 8.2 34.5 95.3 6.5 9.7 8 Surface 24.7 8.2 34.5 95.3 1.0 0.5 24.7 8.2 34.5 95.2 6.5 9.9 34 9 6.5 3.9 0.5 48 24.6 8.2 34.9 93.5 6.4 10.2 8 34.9 C1 7.8 8.2 93.5 10.9 8 815603 804265 Fine Moderate 08:35 Middle 24.6 8.2 34.9 93.5 6.4 3.9 0.5 43 24.6 10.3 8 6.8 0.5 32 24.6 8.2 35.0 95.0 6.5 12.8 8 35.0 6.5 Bottom 24.6 8.2 95.1 6.8 0.5 24.6 8.2 35.0 95.2 6.5 12.3 8 38 1.0 0.6 352 25.1 8.3 32.9 99.0 6.8 2.6 5 8.3 32.9 99.0 Surface 25.1 98.9 1.0 0.5 344 25.1 8.3 32.9 6.8 2.7 5 6.7 5.5 0.6 340 25.1 8.3 33.2 97.3 6.7 4.3 5 C2 11.0 25.1 8.3 33.2 97.3 5.8 5 825685 806966 Fine Moderate 09:36 Middle 5.5 0.5 344 25.1 8.3 33.2 97.2 6.6 4.2 5 10.0 0.6 3 24.8 8.3 34.0 94.7 6.5 10.4 5 8.3 34.0 6.5 Bottom 24.8 94.7 10.0 0.6 357 24.8 8.3 34.0 94.7 6.5 10.3 4 1.0 0.5 245 24.5 8.3 31.4 97.2 6.8 5.1 9 24.5 8.3 31.4 97.2 Surface 1.0 0.6 247 24.5 8.3 31.4 97.2 6.8 5.1 8 6.8 4.5 0.5 242 24.5 8.3 31.4 97.5 6.8 6.5 8 31.4 C3 Fine Moderate 08:59 9.0 Middle 24.5 8.3 97.6 6.2 8 822107 817786 4.5 0.4 244 24.5 8.3 31.4 97.6 6.8 6.6 9 8.0 0.5 236 24.5 8.3 31.4 97.9 6.8 7.0 8 31.4 6.8 Bottom 24.5 8.3 98.0 31.4 98.1 8.0 0.5 238 24.5 8.3 6.8 7.0 8 1.0 0.3 20 25.0 8.2 34.2 6.7 5.8 9 99.0 Surface 25.0 8.2 34.2 98.9 1.0 0.3 12 25.0 8.2 34.2 98.7 6.7 6.0 9 6.7 3.4 0.3 8.2 34.3 6.6 9.4 24 24.8 96.0 8 08:47 8.2 34.3 IM1 Fine Moderate 6.8 Middle 24.8 96.0 9.2 8 818340 806454 3.4 0.3 8.2 34.3 22 24.8 96.0 6.6 9.5 7 5.8 0.3 24.7 8.2 34.3 12.1 7 33 96.0 6.6 8.2 34.3 96.1 6.6 24.7 Bottom 8.2 34.3 96.1 5.8 0.2 28 24.7 6.6 12.4 6 1.0 0.3 26 24.9 8.2 34.2 97.5 6.7 6.4 8 34.2 97.4 Surface 24.9 8.2 1.0 0.4 32 24.9 8.2 34.2 97.2 6.6 6.8 8 6.6 0.4 6.5 3.8 24.7 8.2 34.3 95.1 10.0 8 6 7.5 8.2 34.3 95.1 8.9 806231 IM2 Fine Moderate 08:53 Middle 24.7 8 819190 3.8 0.3 8 24.7 8.2 34.3 95.1 6.5 9.9 8 6.5 0.3 16 24.6 8.2 34.5 94.7 6.5 10.5 8 34.5 6.5 Bottom 24.6 8.2 94.8 6.5 0.3 17 24.6 8.2 34.5 94.9 6.5 10.1 7 1.0 0.3 8.2 7.0 1.3 3 25.3 32.3 101.7 11 32.3 8.2 101.7 Surface 25.3 1.0 0.3 357 25.3 8.2 32.3 101.6 7.0 1.3 11 6.7 4.2 0.3 27 24.7 8.2 34.2 94.0 6.4 4.5 11 IM7 Fine Moderate 09:09 8.4 Middle 24.7 8.2 34.2 93.9 4.0 10 821344 806829 4.2 0.3 22 8.2 34.3 93.8 6.4 4.7 10 24.7 7.4 0.3 33 24.7 8.2 34.5 93.5 6.4 6.1 8 34.5 24.7 8.2 93.6 6.4 Bottom 8.2 34.5 93.7 6.4 6.1 7.4 0.3 37 24.7 8

DA: Depth-Averaged

Calm: Small or no wave; Moderate: Between calm and rough; Rough : White capped or rougher

Water Quality Monitoring

Water Quality Monitoring Results on 27 October 22 during Mid-Flood Tide

Water Qua	ity Monite	oring Resu	Its on		27 October 22	during Mid-	Flood Ti	de																
Monitoring	Weather	Sea	Sampling	Water	Sampling De	oth (m)	Current Speed	Current	Water Te	emperature (°C)		рН	Salir	nity (ppt)		aturation (%)	Disso Oxy		Turbidity	(NTU)	Suspend (m	ed Solids g/L)	Coordinate HK Grid	Coordinate HK Grid
Station	Condition	Condition	Time	Depth (m)	Sampling De	pur (iii)	(m/s)	Direction	Value	Average	Value	Average	Value	Average	Value	Average	Value	DA	Value	DA	Value	DA	(Northing)	(Easting)
					Surface	1.0	0.4	313	24.4	24.4	8.3	8.3	31.6	31.6	95.8	95.9	6.7		6.6		8			
					Canado	1.0	0.4	319	24.4	2	8.3	0.0	31.6	00	95.9	00.0	6.7	6.7	6.8	_	9	_		
IM10	Fine	Moderate	10:03	8.6	Middle	4.3	0.4	289	24.4	24.4	8.2	8.2	31.6	31.6	96.5	96.7	6.7		7.2	7.4	9	9	822257	809833
						4.3	0.4	289	24.4		8.2		31.6		96.9		6.8		7.2	-	8	_		
					Bottom	7.6	0.4	318	24.2 24.1	24.2	8.2 8.2	8.2	31.7 31.7	31.7	99.0 99.5	99.3	6.9 7.0	7.0	8.2 8.2	-	9 10			
						1.0	0.4	318 296	24.1		8.2				99.5 98.3		6.9		3.7		8			
					Surface	1.0	0.4	288	24.4	24.4	8.2	8.2	31.4 31.5	31.4	98.8	98.6	6.9		3.6		8	-		
						4.3	0.4	288	24.2		8.2		31.6		99.5		7.0	7.0	4.1		9			
IM11	Fine	Moderate	09:57	8.6	Middle	4.3	0.4	291	24.2	24.2	8.2	8.2	31.6	31.6	99.8	99.7	7.0		4.1	4.4	8	8	821494	810551
					D. //	7.6	0.4	298	24.1		8.2		31.7	o	100.3	100 5	7.0		5.5		8			
					Bottom	7.6	0.4	296	24.0	24.1	8.2	8.2	31.7	31.7	100.6	100.5	7.1	7.1	5.6		9			
					Surface	1.0	0.4	293	24.4	24.4	8.2	8.2	31.5	31.5	97.9	98.1	6.8		6.3		10			
					Sunace	1.0	0.5	285	24.4	24.4	8.2	0.2	31.5	31.5	98.3	90.1	6.9	6.9	6.2		9			
IM12	Fine	Moderate	09:52	7.4	Middle	3.7	0.4	273	24.2	24.2	8.2	8.2	31.6	31.6	99.3	99.5	7.0	0.5	7.6	7.3	11	11	821184	811507
10112	1 110	Moderate	00.02	7.4	Middle	3.7	0.4	278	24.2	24.2	8.2	0.2	31.6	01.0	99.7	00.0	7.0		7.7	7.0	10		021104	011007
					Bottom	6.4	0.5	300	24.1	24.1	8.2	8.2	31.7	31.7	100.4	100.6	7.0	7.1	8.1		12	_		
						6.4	0.5	307	24.1		8.2	-	31.7	_	100.7		7.1		8.1		13			
					Surface	1.0	0.0	218	24.2	24.2	8.3	8.3	31.6	31.6	97.3	97.4	6.8		3.1		9	-		
						1.0	- 0.0	215 230	24.2		8.3		31.6		97.5		6.8	6.8	3.1	-	10	_		
SR1A	Fine	Moderate	09:31	4.4	Middle	2.2	0.0	230	-	-	-	-	-	-	-	-	-		-	3.6	-	10	819972	812658
						3.4	0.0	220	24.2		8.3		31.6		98.3		6.9		4.0	-	- 11	-		
					Bottom	3.4	-	204	24.2	24.2	8.3	8.3	31.6	31.6	98.8	98.6	6.9	6.9	4.1	-	10			
					<u> </u>	1.0	0.1	223	24.5		8.2		31.4		96.3		6.7		5.7		9			
					Surface	1.0	0.2	217	24.5	24.5	8.2	8.2	31.4	31.4	96.3	96.3	6.7	07	5.6		9			
SR2	Fine	Moderate	09:19	4.8	Middle	-	0.2	228	-	-	-		-		-		-	6.7	-	6.2	-	10	821457	814165
382	Fille	Moderate	09.19	4.0	Middle	-	0.2	235	-	-	-	-	-	-	-	-	-		-	0.2	-	10	021437	014105
					Bottom	3.8	0.1	202	24.5	24.5	8.2	8.2	31.4	31.4	96.5	96.6	6.7	6.7	6.7		10			
					Bottom	3.8	0.1	196	24.5	24.0	8.2	0.2	31.4	01.4	96.6	00.0	6.7	0.7	6.7		10			
					Surface	1.0	0.4	353	25.2	25.2	8.2	8.2	32.6	32.6	101.0	101.0	6.9		1.6		8	_		
						1.0	0.4	355	25.2		8.2	-	32.6		100.9		6.9	6.8	1.7		7			
SR3	Fine	Moderate	09:17	9.3	Middle	4.7	0.4	331	24.9	24.9	8.2 8.2	8.2	33.5	33.6	97.1	97.0	6.6		6.5	7.4	6	6	822130	807558
						4.7 8.3	0.4	324 331	24.9 24.8				33.6		96.9 95.6		6.6 6.5		7.0 13.8	-	7			
					Bottom	8.3	0.4	331	24.8	24.8	8.2 8.2	8.2	34.1 34.1	34.1	95.6	95.7	6.5 6.5	6.5	13.8	-	6	-		
			1			1.0	0.4	205	24.0		8.4		34.4		95.5		6.5		10.4	Ì	7			
					Surface	1.0	0.0	203	24.7	24.7	8.4	8.4	34.4	34.4	95.4	95.5	6.5	_	10.4	1	7	1		
05.11						4.6	0.0	198	24.7	a: -	8.5	a -	34.5	a · -	95.1	a	6.5	6.5	12.5	1	7	1_		
SR4A	Fine	Moderate	08:17	9.1	Middle	4.6	0.0	196	24.7	24.7	8.5	8.5	34.5	34.5	95.1	95.1	6.5		12.6	11.9	8	8	817210	807800
					Bottom	8.1	0.1	187	24.7	24.7	8.5	8.5	34.5	34.5	95.2	95.2	6.5	6.5	13.1	1	8	1		
					Bottom	8.1	0.1	189	24.7	24.1	8.5	0.5	34.5	34.5	95.2	90.2	6.5	0.0	12.4	1	8	1		
					Surface	1.0	-	-	24.3	24.3	8.2	8.2	31.6	31.6	100.1	100.2	7.0		4.0		9			
					Guilage	1.0	-	-	24.2	27.5	8.2	0.2	31.6	51.0	100.3	100.2	7.0	7.0	3.9	1	9			
SR8	Fine	Moderate	09:48	4.0	Middle	-	-	-	-	-	-	-	-	-	-	-	-	1.0	-	4.2	-	9	820379	811634
						-	-	-	-		-		-		-		-		-	-	-	-		
					Bottom	3.0	-	-	24.1	24.1	8.2	8.2	31.7	31.7	100.9	101.1	7.1	7.1	4.5	4	10	4		
						3.0	-	-	24.1		8.2		31.7		101.2		7.1		4.5	1	9	1		

DA: Depth-Averaged Calm: Small or no wave; Moderate: Between calm and rough; Rough : White capped or rougher Value exceeding Action Level is underlined; Value exceeding Limit Level is bolded and underlined

Water Quality Monitoring Water Quality Monitoring Results on

29 October 22 during Mid-Ebb Tide

Water Qua	ity wonite	oring Resu	its on		29 October 22	during Mid-		;																
Monitoring	Weather	Sea	Sampling	Water	Sampling Dep	sth (m)	Current Speed	Current	Water Te	emperature (°C)		pН	Salir	nity (ppt)	DO S	aturation (%)	Disso Oxy		Turbidity	(NTU)	Suspende (mg/		Coordinate HK Grid	Coordinate HK Grid
Station	Condition	Condition	Time	Depth (m)	Sampling Dep	un (m)	(m/s)	Direction	Value	Average	Value	Average	Value	Average	Value	Average	Value	DA	Value	DA	Value	DA	(Northing)	(Easting)
					Surface	1.0	0.1	204	24.7	24.7	8.3	8.3	31.1	31.1	95.0	94.9	6.6		4.7		5			
					Sunace	1.0	0.2	197	24.6	24.7	8.3	8.3	31.1	31.1	94.7	94.9	6.6	6.6	4.8		6			
C1	Fine	Moderate	15:07	8.4	Middle	4.2	0.0	196	24.5	24.6	8.3	8.3	31.2	31.2	94.0	93.9	6.6	6.6	5.1	8.2	5	6	815618	804245
CI	Fille	Moderate	15.07	0.4	IVIIdule	4.2	0.0	195	24.6	24.0	8.3	0.3	31.2	31.2	93.7	93.9	6.5		5.8	0.2	6	0	010010	004245
					Bottom	7.4	0.1	198	24.5	24.5	8.3	8.3	31.3	31.3	93.6	94.1	6.5	6.6	15.3		6			
					Dottom	7.4	0.1	202	24.4	24.5	8.3	0.5	31.3	51.5	94.6	54.1	6.6	0.0	13.3		6			
					Surface	1.0	0.2	351	24.9	24.9	8.8	8.8	30.6	30.6	94.8	94.8	6.6		7.2		6			
					Sunace	1.0	0.3	344	24.9	24.9	8.8	0.0	30.6	30.0	94.7	94.0	6.6	6.6	7.4		6			
C2	Fine	Moderate	14:00	9.0	Middle	4.5	0.1	345	24.9	24.9	8.8	8.8	30.7	30.7	94.5	94.5	6.6	0.0	7.5	7.6	6	7	825691	806955
02	1 1116	Moderate	14.00	5.0	IMIQUIE	4.5	0.2	349	24.9	24.5	8.8	0.0	30.7	30.7	94.5	54.5	6.6		7.6	7.0	6	'	023091	000955
					Bottom	8.0	0.2	344	24.9	24.9	8.7	8.7	30.8	30.8	94.3	94.2	6.6	6.6	8.0		8			
					Bollom	8.0	0.2	350	24.9	24.9	8.7	0.7	30.8	30.0	94.1	94.2	6.5	0.0	7.9		8			
					Surface	1.0	0.2	78	25.3	25.3	8.2	8.2	34.4	34.4	95.8 95.8	95.8	6.5		1.3		6			
					Sunace	1.0	0.2	84	25.3	20.0	8.2	0.2	34.4	34.4	95.8	55.0	6.5	6.5	1.2		7			
C3	Fine	Moderate	15:10	11.0	Middle	5.5	0.1	76	25.2	25.2	8.2	8.2	34.4	34.4	93.8	93.8	6.4	0.5	1.9	4.4	6	6	822105	817786
03	1 1116	Moderate	13.10	11.0	IMIQUIE	5.5	0.2	80	25.2	23.2	8.2	0.2	34.4	34.4	93.8	55.0	6.4		2.0	4.4	7	0	022105	017700
					Bottom	10.0	0.1	75	25.2	25.3	8.2	8.2	34.3	34.3	94.2	94.3	6.4	6.4	10.1		6			
					Bottom	10.0	0.1	73	25.3	20.0	8.2	0.2	34.2	54.5	94.3	94.5	6.4	0.4	10.1		6			
					Surface	1.0	0.0	126	24.7	24.7	8.3	8.3	31.1	31.1	95.4 95.7	95.6	6.6		6.5		6			
					Guilace	1.0	0.0	118	24.7	24.1	8.3	0.5	31.2	31.1	95.7	35.0	6.7	6.7	6.7		7			
IM1	Fine	Moderate	14:55	6.6	Middle	3.3	0.0	116	24.6	24.6	8.3	8.3	31.2	31.2	96.5	96.7	6.7	0.7	6.9	7.1	8	7	818339	806455
	1 1110	moderate	14.00	0.0	Middle	3.3	-	108	24.6	24.0	8.3	0.0	31.3	01.2	96.9	00.1	6.8		7.2	7.1	7	,	010000	000400
					Bottom	5.6	0.0	144	24.4	24.4	8.3	8.3	31.4	31.4	97.8	98.0	6.8	6.9	7.8		8			
					Dottoin	5.6	0.0	143	24.4	24.4	8.3	0.0	31.5	01.4	98.1	00.0	6.9	0.0	7.7		8			
					Surface	1.0	0.0	46	24.7	24.7	8.3	8.3	31.3	31.4	97.5	97.6	6.8		5.2		8			
					Guildee	1.0	0.1	45	24.7	24.7	8.3	0.0	31.4	01.4	97.6	01.0	6.8	6.8	5.0		9			
IM2	Fine	Moderate	14:47	7.2	Middle	3.6	0.1	34	24.6	24.6	8.3	8.3	31.5	31.5	97.4	97.4	6.8	0.0	4.7	5.4	8	10	819200	806212
11112	1 1110	moderate	14.47	1.2	Middle	3.6	0.1	31	24.6	24.0	8.4	0.0	31.5	01.0	97.3	01.4	6.8		4.9	0.4	10	10	010200	000212
					Bottom	6.2	0.1	67	24.6	24.6	8.4	8.4	31.5	31.5	97.2 97.3	97.3	6.8	6.8	6.0		12			
					Dottoin	6.2	0.1	71	24.6	24.0	8.4	0.4	31.5	01.0	97.3	01.0	6.8	0.0	6.4		12			
					Surface	1.0	0.2	59	24.9	24.9	8.3	8.3	30.4	30.5	97.1	97.1	6.8		4.2		5			
					Guildoo	1.0	0.2	58	24.8	24.0	8.3	0.0	30.6	00.0	97.1	07.1	6.8	6.8	4.5		4		1	
IM7	Fine	Moderate	14:25	7.6	Middle	3.8	0.1	74	24.8	24.8	8.3	8.3	30.7	30.8	97.0	97.0	6.8	0.0	5.0	5.2	5	5	821329	806825
	1	moderate	17.20	1.0		3.8	0.1	68	24.8	24.0	8.3	0.0	30.8	00.0	97.0	07.0	6.8		5.4	0.2	4	0	021023	000020
					Bottom	6.6	0.1	71	24.7	24.8	8.3	8.3	31.0	30.9	97.5 97.9	97.7	6.8	6.8	6.0		5		1	
					Dottom	6.6	0.1	73	24.8	24.0	8.3	0.0	30.9	50.9	97.9	31.1	6.8	0.0	5.8		6			

DA: Depth-Averaged

Calm: Small or no wave; Moderate: Between calm and rough; Rough : White capped or rougher

Water Quality Monitoring Water Quality Monitoring Results on

29 October 22 durina Mid-Ebb Tide

Water Qua	lity Monit	oring Resu	Its on		29 October 22	during Mid-	Ebb lide	;																
Monitoring	Weather	Sea	Sampling	Water	Sampling Dep	th (m)	Current Speed	Current	Water Te	mperature (°C)		pН	Salin	nity (ppt)		aturation (%)	Disso Oxy	olved /gen	Turbidity	(NTU)	Suspende (mg		Coordinate HK Grid	Coordinate HK Grid
Station	Condition	Condition	Time	Depth (m)	Sampling Dep	ui (iii)	(m/s)	Direction	Value	Average	Value	Average	Value	Average	Value	Average	Value	DA	Value	DA	Value	DA	(Northing)	(Easting)
					Surface	1.0 1.0	0.0	327 332	25.4 25.4	25.4	8.3 8.3	8.3	32.1 32.2	32.2	99.5 99.4	99.5	6.8 6.8	-	2.7	_	7			
IM10	Fine	Moderate	14:00	8.0	Middle	4.0	0.0	338	25.4	25.4	8.3	8.3	32.8	32.8	98.6	98.6	6.7	6.8	2.8	2.8	7	8	822243	809840
						4.0 7.0	0.1	343 355	25.4 25.1		8.3 8.3		32.8 33.5		98.5 97.1		6.7 6.6		2.8 3.1		8	-		
					Bottom	7.0	0.1	358	25.1	25.1	8.3	8.3	33.5	33.5	97.1	97.3	6.6	6.6	3.1		9			
					Surface	1.0	0.0	322	25.1	25.1	8.3 8.3	8.3	33.6 33.6	33.6	97.6	97.6	6.7		3.8	_	7			
IM11	Fine	Madanata	14:08	8.5	Middle	1.0 4.3	0.0	328 350	25.1 25.1	25.1	8.3	8.3	33.6	33.6	97.5 97.2	97.2	6.7 6.6	6.7	4.0 4.5	4.2	6 6	7	821495	810537
	Fine	Moderate	14:08	8.5	IVIIdale	4.3	0.1	352	25.1	25.1	8.3	8.3	33.6	33.0	97.2	97.2	6.6		4.5	4.2	7		821495	810537
					Bottom	7.5 7.5	0.0	356 0	25.1 25.1	25.1	8.3 8.3	8.3	33.6 33.6	33.6	97.0 97.0	97.0	6.6 6.6	6.6	4.3	-	8			
					Surface	1.0	0.0	319	25.3	25.3	8.3	8.3	33.7	33.7	98.9	98.9	6.7		3.2		6			
					Sunace	1.0	0.0	325	25.2	23.3	8.3	0.5	33.7	33.7	98.8	30.9	6.7	6.7	3.4		6			
IM12	Fine	Moderate	14:13	8.8	Middle	4.4	0.0	311 312	25.1 25.1	25.1	8.3 8.3	8.3	33.7 33.7	33.7	97.7 97.6	97.7	6.7 6.6	-	6.5 6.8	7.5	6	6	821157	811497
					Bottom	7.8	0.0	335	25.1	25.1	8.3	8.2	33.6	33.6	97.1	97.1	6.6	6.6	12.1		7			
					Dottom	7.8	0.1	331 36	25.1 25.4	20.1	8.2	0.2	33.6 33.7	00.0	97.1	57.1	6.6	0.0	13.3 1.8		7			
					Surface	1.0	0.0	30	25.4	25.4	8.3 8.3	8.3	33.7	33.7	101.6 101.5	101.6	6.9 6.9		1.8		5			
SR1A	Fine	Moderate	14:39	5.4	Middle	2.7	0.0	45	-	-	-	-	-	-	-	-	-	6.9	-	1.9	-	7	819979	812655
						2.7 4.4	0.1	45 41	- 25.2		- 8.3		- 33.8		- 100.0		- 6.8		- 2.0		- 7			
					Bottom	4.4	-	36	25.2	25.2	8.3	8.3	33.8	33.8	100.0	100.0	6.8	6.8	2.0		8			
					Surface	1.0	0.1	54 59	25.3 25.3	25.3	8.3 8.3	8.3	33.7 33.7	33.7	99.9 99.5	99.7	6.8 6.8		2.7 2.8		7			
SR2	E.e.	Ma	44.50	5.0	N 41 d all a	-	0.1	59	- 20.3		- -		- 33.7		99.5		- 0.8	6.8	- 2.8		-	-	004.440	044404
SR2	Fine	Moderate	14:52	5.0	Middle	-	0.1	49	-	-	-	-	-	-	-	-	-		-	3.2	-	7	821443	814181
					Bottom	4.0	0.1	32 36	25.1 25.1	25.1	8.2 8.2	8.2	33.7 33.7	33.7	98.2 98.2	98.2	6.7 6.7	6.7	3.7 3.7		8			
					Surface	1.0	0.2	33	24.9	24.9	8.6	8.6	30.0	30.0	96.9	96.8	6.8		4.7		3			
					Sunace	1.0	0.2	27	24.9	24.9	8.6	0.0	30.0	30.0	96.7	90.0	6.8	6.8	4.8		3			
SR3	Fine	Moderate	14:19	8.6	Middle	4.3 4.3	0.1	32 31	24.9 24.9	24.9	8.6 8.6	8.6	30.1 30.1	30.1	96.5 96.4	96.5	6.7 6.7	-	6.2 10.7	8.3	3	4	822161	807570
					Bottom	7.6	0.1	31	25.3	25.4	8.6	8.6	29.9	29.9	96.2	96.2	6.7	6.7	11.7		5			
					Dottom	7.6	0.1	<u>26</u> 94	25.4 24.8	20.4	8.6	0.0	29.8 31.1	20.0	96.2	00.2	6.7	0.7	11.9 6.9		6			
					Surface	1.0	0.0	94 94	24.8	24.8	8.3 8.3	8.3	31.1	31.1	96.8 96.9	96.9	6.7 6.7	6.8	7.0		9			
SR4A	Fine	Moderate	15:21	8.8	Middle	4.4	0.0	64	24.8	24.8	8.3	8.3	31.2	31.2	97.1	97.2	6.8	0.8	7.2	7.1	8	8	817165	807802
	-					4.4 7.8	0.0	66 70	24.8 24.7		8.3 8.3		31.2 31.2		97.2 97.7		6.8 6.8		7.2 7.3	-	8			
					Bottom	7.8	0.0	70	24.7	24.7	8.3	8.3	31.2	31.2	98.1	97.9	6.8	6.8	7.2		8			
					Surface	1.0	-	-	25.3 25.3	25.3	8.3 8.3	8.3	33.6 33.6	33.6	100.3 100.2	100.3	6.8 6.8		2.5 2.6	-	5 6			
600	Fina	Modorata	14.17	E 7	Middle	-	-	-	- 25.3		-		-		-		-	6.8	- 2.0	4.5	-	6	820200	911600
SR8	Fine	Moderate	14:17	5.7	Middle	-	-	-	-	-	-	-	-	-	-	-	-	1	-	4.5	-	6	820399	811600
					Bottom	4.7	-	-	25.0 25.1	25.1	8.2 8.2	8.2	33.6 33.6	33.6	97.7 97.8	97.8	6.7 6.7	6.7	6.4 6.6	-	7			
			1			4.7	-	-	23.1		0.2		55.0		31.0		0.7	I	0.0	1	1			

DA: Depth-Averaged

Calm: Small or no wave; Moderate: Between calm and rough; Rough : White capped or rougher Value exceeding Action Level is underlined; Value exceeding Limit Level is bolded and underlined

Water Quality Monitoring

Water Quality Monitoring Results on 29 October 22 during Mid-Flood Tide

Water Qual	ity Monito	oring Resu	its on		29 October 22	during Mid-	F1000 11	ae																
Monitoring	Weather	Sea	Sampling	Water	Sampling Dep	th (m)	Current Speed	Current	Water Te	emperature (°C)		pН	Salir	nity (ppt)	DO S	aturation (%)	Dissol Oxyg		Turbidity	(NTU)	Suspende (mg		Coordinate HK Grid	Coordinate HK Grid
Station	Condition	Condition	Time	Depth (m)	Sampling Dep	ui (iii)	(m/s)	Direction	Value	Average	Value	Average	Value	Average	Value	Average	Value	DA	Value	DA	Value	DA	(Northing)	(Easting)
					0(1.0	0.4	24	24.5	04.5	8.4	0.4	31.0	01.0	95.1	05.4	6.7		6.8		9			
					Surface	1.0	0.4	29	24.5	24.5	8.4	8.4	31.0	31.0	95.0	95.1	6.6		6.8		10			
01	F 1		10.15		Middle	4.2	0.4	49	24.4	24.4	8.4		31.3		94.5	94.6	6.6	6.6	7.7	7.5	9		045500	004000
C1	Fine	Moderate	10:45	8.4	widdie	4.2	0.4	52	24.4	24.4	8.4	8.4	31.4	31.4	94.6	94.6	6.6		7.7	7.5	8	8	815596	804236
					Dettern	7.4	0.4	41	24.3	24.3	8.4	8.4	31.4	31.4	94.9	95.0	6.6	6.7	8.0		7			
					Bottom	7.4	0.4	43	24.3	24.3	8.4	8.4	31.4	31.4	95.1	95.0	6.7	6.7	8.0		7			
					Surface	1.0	0.4	358	24.7	24.7	8.2	8.2	29.8	29.8	96.2	96.4	6.7		6.6		6			
					Sunace	1.0	0.4	355	24.7	24.7	8.2	0.2	29.9	29.0	96.6	90.4	6.8	6.8	6.6		7			
C2	Fine	Moderate	12:02	9.4	Middle	4.7	0.4	353	24.7	24.7	8.2	8.2	29.9	29.9	97.1	97.2	6.8	0.0	7.7	7.5	5	5	825665	806946
02	1 110	Moderate	12.02	0.4	Wilddie	4.7	0.4	350	24.7	24.7	8.2	0.2	30.0	20.0	97.3	07.2	6.8		7.8	7.0	5	Ū	020000	000040
					Bottom	8.4	0.4	5	24.7	24.7	8.2 8.2	8.2	30.1	30.0	98.2 99.1	98.7	6.9	6.9	8.1	_	5			
						8.4	0.3	358	24.7				30.0				6.9		8.1		4			
					Surface	1.0	0.4	259	25.1	25.1	8.1	8.1	33.7	33.7	95.9 95.8	95.9	6.5	_	3.0	_	9			
						1.0	0.4	262	25.1		8.1		33.7				6.5	6.5	3.0	-	8			
C3	Fine	Moderate	08:41	12.5	Middle	6.3 6.3	0.4	270 271	25.1 25.1	25.1	8.1 8.1	8.1	33.8 33.8	33.8	94.7 94.7	94.7	6.5 6.4	-	3.7 3.8	4.1	7	7	822092	817783
						11.5	0.4	271	25.1		8.1		33.8			-	6.3		5.5	-	6			
					Bottom	11.5	0.4	232	25.1	25.1	8.1	8.1	33.9	33.9	93.1 93.1	93.1	6.3	6.3	5.7	-	6			
						1.0	0.4	16	24.5				31.1				6.5		4.3	1	12			
					Surface	1.0	0.3	22	24.4	24.5	8.3 8.3	8.3	31.1	31.1	92.7 92.7	92.7	6.5	-	4.3	-	12			
	-					3.1	0.3	34	24.4		8.3		31.1		93.0		6.5	6.5	5.6		12			000450
IM1	Fine	Moderate	11:02	6.2	Middle	3.1	0.3	33	24.4	24.4	8.3	8.3	31.1	31.1	93.1	93.1	6.5	-	5.5	5.6	12	12	818365	806459
					Bottom	5.2	0.3	33	24.4	24.4	8.3	8.3	31.1	31.1	93.4	93.5	6.5	6.6	6.9		11			
					Bollom	5.2	0.3	35	24.4	24.4	8.3	0.3	31.1	31.1	93.6	93.5	6.6	0.0	6.9		11			
					Surface	1.0	0.3	18	24.5	24.5	8.2	8.2	31.1	31.1	94.1	94.1	6.6		7.4		9			
					Gunace	1.0	0.3	18	24.5	24.5	8.2	0.2	31.1	51.1	94.1	34.1	6.6	6.6	7.5		10			
IM2	Fine	Moderate	11:10	7.0	Middle	3.5	0.3	17	24.4	24.4	8.2	8.2	31.2	31.2	94.6	94.9	6.6	0.0	8.0	8.4	9	9	819172	806217
	1 110	moderate			madio	3.5	0.4	14	24.4		8.3	0.2	31.2	02	95.2	0	6.7		8.1	0.1	10	0	010112	000211
					Bottom	6.0	0.3	3	24.4	24.5	8.3	8.3	31.2	31.2	96.7	97.0	6.8	6.8	9.8	_	9			
						6.0	0.3	2	24.5		8.3		31.1		97.2		6.8		9.8		9			
					Surface	1.0	0.3	20	24.8	24.8	8.3 8.3	8.3	29.8	29.8	97.0 97.2	97.1	6.8	-	1.6	-	6			
						1.0	0.3	20	24.7				29.9			├ ──	6.8	6.8	1.5	4	7			
IM7	Fine	Moderate	11:31	8.2	Middle	4.1	0.2	9 8	24.7 24.7	24.7	8.3 8.3	8.3	30.0 30.1	30.1	97.3 97.4	97.4	6.8 6.8	-	2.4 2.4	2.5	5 5	5	821364	806842
						7.2	0.2	345	24.7										3.6	-	5 4			
					Bottom	7.2	0.2	345	24.6	24.6	8.3 8.3	8.3	30.4 30.3	30.3	98.2 98.7	98.5	6.9 6.9	6.9	3.6	-	4			
						1.2	0.2	301	24.0		0.3		30.3		90.7	1	0.9		3.0	1	5			

DA: Depth-Averaged

Calm: Small or no wave; Moderate: Between calm and rough; Rough : White capped or rougher

Water Quality Monitoring

Water Quality Monitoring Results on 29 October 22 during Mid-Flood Tide

$\frac{Monitoring}{Station} \xrightarrow{Weather} Sea Sampling Vater Condition rime bepth (m) = 0 + 0 + 0 + 0 + 0 + 0 + 0 + 0 + 0 + 0$	spended Solids (mg/L) 'alue DA 7 6 7 6 7	Coordinate Coordir HK Grid HK G (Northing) (Eastin	Grid
$\begin{array}{ c c c c c c c c c c c c c c c c c c c$	7 6 7 7		
Surface 1.0 0.4 271 25.0 25.0 8.2 33.7 97.2 97.3 6.6 6.6 5.2 6	7 7		sting)
	7 7		
		822258 8098	9822
	7		
	7		
	7		
Sunace 10 04 280 250 23.0 82 0.2 337 33.7 957 83.7 65 51 51	8		
1441 Fine Moderate 00.52 8.0 Nidella 4.0 0.5 286 25.0 25.0 8.2 8.2 8.2 33.7 23.7 95.7 05.7 6.5 5.2 6.6 7	7 7	821514 8105	0546
4.0 0.4 288 25.0 8.2 33.7 95.7 6.5 5.3 7	7 '	621314 61034	J540
	6		
	6		
	5		
1.0 0.5 279 25.0 8.2 33.7 94.3 6.4 6.0 6	6		
M12 Fine Moderate 00:45 87 Middle 82 337 04.2	7 6 6	821148 8115	1538
77 05 281 249 82 337 942 64 113	7		
	6		
	9		
Surface 10 0.1 192 250 25.0 82 8.2 337 33.7 958 95.8 65 104 5	8		
SR1A Fine Moderate 09:15 5.9 Middle 3.0 0.0 200 - <t< td=""><td>- 8</td><td>819982 8126</td><td>2657</td></t<>	- 8	819982 8126	2657
3.0 0.0 195	- 0	019902 0120	2037
	7		
	8		
	8		
	9		
SR2 Fine Moderate 09:00 43 Middle 89	- 9	821454 8141	4167
	10		
	9		
	4		
	4		
SP3 Fine Middle 11:41 7.6 Middle 3.8 0.3 359 24.6 24.6 8.2 8.2 8.2 29.8 20.8 96.5 06.7 6.8 6.6 6.7 4	4 5	822145 8075	7592
3.8 0.3 354 24.6 8.2 29.8 96.8 6.8 6.5 5	5	022143 0073	1303
	5		
6.6 0.4 329 24.6 8.2 29.9 98.5 6.9 7.8 6	6		
	9		
	9		
	10 11 10	817188 8078	7823
	11		
	12		
	7		
Sunace 10 - 251 23.1 82 8.2 33.2 98.2 90.2 66 37 5	7		
	- 7	820368 8116	1618
	-	020300 8110	1010
	8		
Algebra Algebra <t< td=""><td>7</td><td></td><td></td></t<>	7		

DA: Depth-Averaged

Calm: Small or no wave; Moderate: Between calm and rough; Rough : White capped or rougher Value exceeding Action Level is underlined; Value exceeding Limit Level is bolded and underlined

Mott MacDonald | Expansion of Hong Kong International Airport into a Three-Runway System

Chinese White Dolphin Monitoring Results

Survey Effort Data

DATE	AREA	BEAU	KM SEARCHED	SEASON	VESSEL	TYPE	P/S
02-Aug-22	SWL	1	1.000	SUMMER	32166	3RS ET	Р
02-Aug-22	SWL	2	49.360	SUMMER	32166	3RS ET	Р
02-Aug-22	SWL	1	0.900	SUMMER	32166	3RS ET	S
02-Aug-22	SWL	2	13.830	SUMMER	32166	3RS ET	S
03-Aug-22	SWL	2	37.908	SUMMER	32166	3RS ET	Р
03-Aug-22	SWL	3	16.069	SUMMER	32166	3RS ET	Р
03-Aug-22	SWL	2	13.392	SUMMER	32166	3RS ET	S
03-Aug-22	SWL	3	2.121	SUMMER	32166	3RS ET	S
05-Aug-22	NEL	2	32.840	SUMMER	32166	3RS ET	Р
05-Aug-22	NEL	3	4.400	SUMMER	32166	3RS ET	Р
05-Aug-22	NEL	2	9.760	SUMMER	32166	3RS ET	S
11-Aug-22	NEL	2	25.380	SUMMER	32166	3RS ET	Р
11-Aug-22	NEL	3	11.030	SUMMER	32166	3RS ET	Р
11-Aug-22	NEL	2	5.090	SUMMER	32166	3RS ET	S
11-Aug-22	NEL	3	5.300	SUMMER	32166	3RS ET	S
12-Aug-22	NWL	2	59.600	SUMMER	32166	3RS ET	Р
12-Aug-22	NWL	3	4.100	SUMMER	32166	3RS ET	Р
12-Aug-22	NWL	2	12.200	SUMMER	32166	3RS ET	S
16-Aug-22	NWL	1	2.500	SUMMER	32166	3RS ET	Р
16-Aug-22	NWL	2	61.700	SUMMER	32166	3RS ET	Р
16-Aug-22	NWL	1	1.000	SUMMER	32166	3RS ET	S
16-Aug-22	NWL	2	10.600	SUMMER	32166	3RS ET	S
22-Aug-22	AW	2	4.640	SUMMER	32166	3RS ET	Р
22-Aug-22	WL	2	14.811	SUMMER	32166	3RS ET	Р
22-Aug-22	WL	3	3.683	SUMMER	32166	3RS ET	Р
22-Aug-22	WL	2	9.049	SUMMER	32166	3RS ET	S
22-Aug-22	WL	3	0.380	SUMMER	32166	3RS ET	S
23-Aug-22	WL	2	15.132	SUMMER	32166	3RS ET	Р
23-Aug-22	WL	3	2.753	SUMMER	32166	3RS ET	Р
23-Aug-22	WL	2	8.498	SUMMER	32166	3RS ET	S
23-Aug-22	WL	3	1.397	SUMMER	32166	3RS ET	s
23-Aug-22	AW	2	4.810	SUMMER	32166	3RS ET	Р
05-Sep-22	NWL	2	4.260	AUTUMN	32166	3RS ET	Р
05-Sep-22	NWL	3	59.410	AUTUMN	32166	3RS ET	Р
05-Sep-22	NWL	3	11.830	AUTUMN	32166	3RS ET	S
06-Sep-22	SWL	2	32.266	AUTUMN	32166	3RS ET	Р
06-Sep-22	SWL	3	14.290	AUTUMN	32166	3RS ET	Р
06-Sep-22	SWL	4	4.930	AUTUMN	32166	3RS ET	Р
06-Sep-22	SWL	2	9.989	AUTUMN	32166	3RS ET	S
06-Sep-22	SWL	3	3.100	AUTUMN	32166	3RS ET	S
06-Sep-22	SWL	4	1.060	AUTUMN	32166	3RS ET	S
08-Sep-22	NEL	2	37.420	AUTUMN	32166	3RS ET	Р
08-Sep-22	NEL	2	9.580	AUTUMN	32166	3RS ET	S
09-Sep-22	NWL	2	60.720	AUTUMN	32166	3RS ET	Р
09-Sep-22	NWL	2	12.700	AUTUMN	32166	3RS ET	S

DATE	AREA	BEAU	KM SEARCHED	SEASON	VESSEL	TYPE	P/S
14-Sep-22	SWL	2	39.365	AUTUMN	32166	3RS ET	Р
14-Sep-22	SWL	3	14.270	AUTUMN	32166	3RS ET	Р
14-Sep-22	SWL	2	8.365	AUTUMN	32166	3RS ET	S
14-Sep-22	SWL	3	7.270	AUTUMN	32166	3RS ET	S
19-Sep-22	AW	2	4.810	AUTUMN	32166	3RS ET	Р
19-Sep-22	WL	2	15.142	AUTUMN	32166	3RS ET	Р
19-Sep-22	WL	3	4.527	AUTUMN	32166	3RS ET	Р
19-Sep-22	WL	2	7.648	AUTUMN	32166	3RS ET	S
19-Sep-22	WL	3	1.973	AUTUMN	32166	3RS ET	S
20-Sep-22	AW	3	4.890	AUTUMN	32166	3RS ET	Р
20-Sep-22	WL	2	9.992	AUTUMN	32166	3RS ET	Р
20-Sep-22	WL	3	7.720	AUTUMN	32166	3RS ET	Р
20-Sep-22	WL	4	2.060	AUTUMN	32166	3RS ET	Р
20-Sep-22	WL	2	7.128	AUTUMN	32166	3RS ET	s
20-Sep-22	WL	3	3.000	AUTUMN	32166	3RS ET	S
20-Sep-22	WL	4	1.100	AUTUMN	32166	3RS ET	S
21-Sep-22	NEL	2	1.300	AUTUMN	32166	3RS ET	Р
21-Sep-22	NEL	3	29.290	AUTUMN	32166	3RS ET	Р
21-Sep-22	NEL	4	7.080	AUTUMN	32166	3RS ET	Р
21-Sep-22	NEL	3	8.100	AUTUMN	32166	3RS ET	S
21-Sep-22	NEL	4	0.930	AUTUMN	32166	3RS ET	S
03-Oct-22	AW	2	4.950	AUTUMN	32166	3RS ET	Р
03-Oct-22	WL	2	13.331	AUTUMN	32166	3RS ET	Р
03-Oct-22	WL	3	6.143	AUTUMN	32166	3RS ET	Р
03-Oct-22	WL	2	6.235	AUTUMN	32166	3RS ET	S
03-Oct-22	WL	3	2.682	AUTUMN	32166	3RS ET	s
07-Oct-22	NEL	2	7.950	AUTUMN	32166	3RS ET	Р
07-Oct-22	NEL	3	28.710	AUTUMN	32166	3RS ET	Р
07-Oct-22	NEL	2	5.340	AUTUMN	32166	3RS ET	s
07-Oct-22	NEL	3	5.400	AUTUMN	32166	3RS ET	s
11-Oct-22	NWL	3	51.620	AUTUMN	32166	3RS ET	Р
11-Oct-22	NWL	4	12.480	AUTUMN	32166	3RS ET	Р
11-Oct-22	NWL	3	11.700	AUTUMN	32166	3RS ET	S
17-Oct-22	NEL	2	3.700	AUTUMN	32166	3RS ET	Р
17-Oct-22	NEL	3	29.010	AUTUMN	32166	3RS ET	Р
17-Oct-22	NEL	4	4.400	AUTUMN	32166	3RS ET	Р
17-Oct-22	NEL	2	2.000	AUTUMN	32166	3RS ET	S
17-Oct-22	NEL	3	5.990	AUTUMN	32166	3RS ET	S
17-Oct-22	NEL	4	1.900	AUTUMN	32166	3RS ET	S
19-Oct-22	NWL	2	3.000	AUTUMN	32166	3RS ET	Р
19-Oct-22	NWL	3	55.820	AUTUMN	32166	3RS ET	Р
19-Oct-22	NWL	4	4.880	AUTUMN	32166	3RS ET	Р
19-Oct-22	NWL	2	1.900	AUTUMN	32166	3RS ET	S
19-Oct-22	NWL	3	9.600	AUTUMN	32166	3RS ET	S
20-Oct-22	WL	2	2.923	AUTUMN	32166	3RS ET	Р
20-Oct-22	WL	3	17.160	AUTUMN	32166	3RS ET	Р
20-Oct-22	WL	2	2.614	AUTUMN	32166	3RS ET	S
20-Oct-22	WL	3	7.390	AUTUMN	32166	3RS ET	S
20-Oct-22	AW	3	4.870	AUTUMN	32166	3RS ET	P

DATE	AREA	BEAU	KM SEARCHED	SEASON	VESSEL	TYPE	P/S
24-Oct-22	SWL	4	39.360	AUTUMN	32166	3RS ET	Р
24-Oct-22	SWL	5	14.879	AUTUMN	32166	3RS ET	Р
24-Oct-22	SWL	3	1.400	AUTUMN	32166	3RS ET	S
24-Oct-22	SWL	4	6.610	AUTUMN	32166	3RS ET	S
24-Oct-22	SWL	5	6.751	AUTUMN	32166	3RS ET	S
27-Oct-22	SWL	3	41.851	AUTUMN	32166	3RS ET	Р
27-Oct-22	SWL	4	11.520	AUTUMN	32166	3RS ET	Р
27-Oct-22	SWL	3	13.879	AUTUMN	32166	3RS ET	S
27-Oct-22	SWL	4	2.000	AUTUMN	32166	3RS ET	S

Notes: CWD monitoring survey data of the two preceding survey months are presented for reference only.

CWD Small Vessel Line-transect Survey

06-Sep-22

15

1309

CWD

6

SWL

2

741

ON

3RS ET

22.1637

113.9039

AUTUMN

NONE

S

DATE	STG #	TIME	CWD/FP	GP SZ	AREA	BEAU	PSD	EFFORT	TYPE	DEC LAT	DEC LON	SEASON	BOAT ASSOC.	P/S
02-Aug-22	1	1432	CWD	2	SWL	2	59	ON	3RS ET	22.1841	113.8680	SUMMER	NONE	Р
02-Aug-22	2	1507	CWD	15	SWL	2	80	ON	3RS ET	22.1795	113.8497	SUMMER	PURSE SEINER	Р
03-Aug-22	1	1311	FP	1	SWL	3	61	ON	3RS ET	22.1528	113.8974	SUMMER	NONE	Р
03-Aug-22	2	1433	CWD	4	SWL	2	194	ON	3RS ET	22.1988	113.8683	SUMMER	NONE	Р
03-Aug-22	3	1522	CWD	1	SWL	2	21	ON	3RS ET	22.1893	113.8493	SUMMER	NONE	Р
22-Aug-22	1	1039	CWD	1	WL	2	42	ON	3RS ET	22.2615	113.8551	SUMMER	NONE	S
22-Aug-22	2	1125	CWD	3	WL	2	345	ON	3RS ET	22.2418	113.8320	SUMMER	NONE	Р
22-Aug-22	3	1136	CWD	1	WL	2	10	ON	3RS ET	22.2418	113.8295	SUMMER	NONE	Р
22-Aug-22	4	1212	CWD	4	WL	2	19	ON	3RS ET	22.2144	113.8309	SUMMER	NONE	Р
22-Aug-22	5	1246	CWD	3	WL	2	313	ON	3RS ET	22.2007	113.8245	SUMMER	NONE	S
22-Aug-22	6	1312	CWD	1	WL	3	11	ON	3RS ET	22.1869	113.8327	SUMMER	NONE	Р
23-Aug-22	1	1118	CWD	3	WL	2	98	ON	3RS ET	22.2326	113.8360	SUMMER	NONE	Р
23-Aug-22	2	1141	CWD	8	WL	2	416	ON	3RS ET	22.2226	113.8353	SUMMER	NONE	Р
23-Aug-22	3	1206	CWD	1	WL	2	40	ON	3RS ET	22.2141	113.8262	SUMMER	NONE	Р
23-Aug-22	4	1226	CWD	1	WL	2	1368	ON	3RS ET	22.2059	113.8236	SUMMER	NONE	Р
23-Aug-22	5	1242	CWD	9	WL	2	363	ON	3RS ET	22.1956	113.8350	SUMMER	NONE	Р
23-Aug-22	6	1317	CWD	9	WL	3	251	ON	3RS ET	22.1873	113.8356	SUMMER	NONE	Р
06-Sep-22	1	1028	FP	3	SWL	2	143	ON	3RS ET	22.2171	113.9358	AUTUMN	NONE	Р
06-Sep-22	2	1036	FP	2	SWL	2	275	ON	3RS ET	22.2029	113.9361	AUTUMN	NONE	Р
06-Sep-22	3	1039	FP	5	SWL	2	370	ON	3RS ET	22.1981	113.9363	AUTUMN	NONE	Р
06-Sep-22	4	1046	FP	14	SWL	2	235	ON	3RS ET	22.1842	113.9364	AUTUMN	NONE	Р
06-Sep-22	5	1048	FP	5	SWL	2	157	ON	3RS ET	22.1828	113.9364	AUTUMN	NONE	Р
06-Sep-22	6	1056	FP	1	SWL	2	147	ON	3RS ET	22.1686	113.9358	AUTUMN	NONE	Р
06-Sep-22	7	1100	FP	2	SWL	2	137	ON	3RS ET	22.1624	113.9360	AUTUMN	NONE	Р
06-Sep-22	8	1103	FP	3	SWL	2	22	ON	3RS ET	22.1594	113.9357	AUTUMN	NONE	Р
06-Sep-22	9	1120	CWD	2	SWL	2	113	ON	3RS ET	22.1563	113.9275	AUTUMN	NONE	Р
06-Sep-22	10	1135	FP	9	SWL	2	32	ON	3RS ET	22.1707	113.9277	AUTUMN	NONE	Р
06-Sep-22	11	1137	FP	12	SWL	2	551	ON	3RS ET	22.1725	113.9287	AUTUMN	NONE	Р
06-Sep-22	12	1158	CWD	4	SWL	2	1022	ON	3RS ET	22.2000	113.9173	AUTUMN	NONE	Р
06-Sep-22	13	1225	FP	1	SWL	2	72	ON	3RS ET	22.1715	113.9190	AUTUMN	NONE	Р
06-Sep-22	14	1248	FP	3	SWL	2	127	ON	3RS ET	22.1508	113.9081	AUTUMN	NONE	Р

DATE	STG #	TIME	CWD/FP	GP SZ	AREA	BEAU	PSD	EFFORT	TYPE	DEC LAT	DEC LON	SEASON	BOAT ASSOC.	P/S
06-Sep-22	16	1431	CWD	1	SWL	2	114	ON	3RS ET	22.1980	113.8879	AUTUMN	NONE	Р
09-Sep-22	1	0952	CWD	1	NWL	2	569	ON	3RS ET	22.3771	113.8701	AUTUMN	NONE	Р
09-Sep-22	2	1205	CWD	2	NWL	2	1048	ON	3RS ET	22.3862	113.8881	AUTUMN	NONE	Р
14-Sep-22	1	1056	FP	5	SWL	2	270	ON	3RS ET	22.1846	113.9354	AUTUMN	NONE	Р
14-Sep-22	2	1110	FP	2	SWL	2	179	ON	3RS ET	22.1548	113.9356	AUTUMN	NONE	Р
14-Sep-22	3	1126	FP	1	SWL	2	125	ON	3RS ET	22.1641	113.9281	AUTUMN	NONE	Р
14-Sep-22	4	1152	FP	2	SWL	2	111	ON	3RS ET	22.1946	113.9177	AUTUMN	NONE	Р
14-Sep-22	5	1227	FP	3	SWL	3	5	ON	3RS ET	22.1541	113.9063	AUTUMN	NONE	Р
19-Sep-22	1	1043	CWD	4	WL	2	233	ON	3RS ET	22.2606	113.8419	AUTUMN	NONE	Р
19-Sep-22	2	1157	CWD	5	WL	3	386	ON	3RS ET	22.2045	113.8357	AUTUMN	NONE	Р
19-Sep-22	3	1230	CWD	5	WL	3	308	ON	3RS ET	22.1957	113.8343	AUTUMN	NONE	Р
20-Sep-22	1	1054	CWD	2	WL	2	505	ON	3RS ET	22.2502	113.8471	AUTUMN	NONE	Р
03-Oct-22	1	1052	CWD	1	WL	2	1260	ON	3RS ET	22.2556	113.8359	AUTUMN	NONE	S
03-Oct-22	2	1114	CWD	2	WL	2	1016	ON	3RS ET	22.2418	113.8335	AUTUMN	NONE	Р
03-Oct-22	3	1125	CWD	3	WL	2	91	ON	3RS ET	22.2374	113.8260	AUTUMN	NONE	S
03-Oct-22	4	1130	CWD	5	WL	2	497	ON	3RS ET	22.2356	113.8262	AUTUMN	NONE	S
03-Oct-22	5	1210	CWD	3	WL	3	16	ON	3RS ET	22.2214	113.8202	AUTUMN	NONE	S
03-Oct-22	6	1236	CWD	6	WL	2	838	ON	3RS ET	22.2058	113.8297	AUTUMN	NONE	Р
03-Oct-22	7	1300	CWD	4	WL	3	98	ON	3RS ET	22.2036	113.8226	AUTUMN	NONE	S
03-Oct-22	8	1323	CWD	2	WL	3	450	ON	3RS ET	22.1879	113.8359	AUTUMN	NONE	Р
20-Oct-22	1	1054	CWD	2	WL	3	210	ON	3RS ET	22.2417	113.8383	AUTUMN	NONE	Р
20-Oct-22	2	1124	CWD	5	WL	3	411	ON	3RS ET	22.2326	113.8370	AUTUMN	NONE	Р
20-Oct-22	3	1200	CWD	3	WL	2	266	ON	3RS ET	22.2263	113.8373	AUTUMN	NONE	S
24-Oct-22	1	1150	FP	1	SWL	5	172	ON	3RS ET	22.1787	113.9215	AUTUMN	NONE	S
27-Oct-22	1	1151	FP	2	SWL	3	137	ON	3RS ET	22.1780	113.9211	AUTUMN	NONE	S
27-Oct-22	2	1210	FP	1	SWL	3	427	ON	3RS ET	22.1428	113.9146	AUTUMN	NONE	S
27-Oct-22	3	1403	CWD	1	SWL	3	7	ON	3RS ET	22.1909	113.8781	AUTUMN	NONE	Р

Abbreviations: STG# = Sighting Number; GP SZ = Group Size; BEAU = Beaufort Sea State; PSD = Perpendicular Distance (in metres); N/A = Not Applicable; DEC LAT = Latitude (WGS84 in Decimal), DEC LON = Longitude (WGS84 in Decimal); BOAT ASSOC. = Fishing Boat Association; P/S = Primary Transect / Secondary Transect

Notes:

CWD monitoring survey data of the two preceding survey months are presented for reference only. No relevant figure or text will be mentioned in this monthly EM&A report.

Sighting data of finless porpoise (FP) are presented for reference only. No relevant figure or text will be mentioned in the monthly EM&A report. All FP sightings are excluded in calculation.

Calculation of the encounter rates STG and ANI in the whole survey area (NEL, NWL, AW, WL, SWL):

A total of 347.168 km of survey effort was collected under Beaufort Sea State 3 or below with favourable visibility; total no. of 12 on-effort sightings and total number of 37 dolphins from on-effort sightings were collected under such condition. Calculation of the encounter rates in October 2022 are shown as below:

Encounter Rate by Number of Dolphin Sightings (STG) in October 2022

$$STG = \frac{12}{347.168} \times 100 = 3.46$$

Encounter Rate by Number of Dolphins (ANI) in October 2022 $ANI = \frac{37}{347.168} \times 100 = 10.66$

Calculation of the running quarterly STG and ANI in the whole survey area (NEL, NWL, AW, WL, SWL):

A total of 1223.656 km of survey effort was collected under Beaufort Sea State 3 or below with favourable visibility; total no. of 38 on-effort sightings and total number of 135 dolphins from on-effort sightings were collected under such condition. Calculation of the running quarterly encounter rates are shown as below:

Running Quarterly Encounter Rate by Number of Dolphin Sightings (STG)


$$STG = \frac{38}{1223.656} \times 100 = 3.11$$

Running Quarterly Encounter Rate by Number of Dolphins (ANI)


$$ANI = \frac{135}{1223.656} \times 100 = 11.03$$

CWD Small Vessel Line-transect Survey

Photo Identification







CWD Land-based Theodolite Tracking Survey

CWD Groups by Survey Date

Date	Station	Start Time	End Time	Duration	Beaufort Range	Visibility	No. of Focal Follow Dolphin Groups Tracked	Dolphin Group Size Range
17/Oct/22	Lung Kwu Chau	9:01	15:01	6:00	3	3	0	NA
27/Oct/22	Sha Chau	10:41	16:41	6:00	2	3	0	NA

Visibility: 1=Excellent, 2=Good, 3=Fair, 4=Poor

Appendix D. Calibration Certificates



Sun Creation Engineering Limited

Calibration & Testing Laboratory

Certificate of Calibration 校正證書

Certificate No. : C225999 證書編號

ITEM TESTED / 送檢	項目	(Job No. / 序引編號	: IC22-2029)	Date of Receipt / 收件日期:	30 Sej	ptember 2022
Description / 儀器名稱	:	Sound Level Meter				
Manufacturer / 製造商	:	Rion				
Model No. / 型號	:	NL-52				
Serial No. / 編號	:	01287679				
Supplied By / 委託者	:	Mott MacDonald Hon	g Kong Limited			
		3/F., Manulife Place, 3	348 Kwun Tong	Road, Kwun Tong,		
		Kowloon, Hong Kong				
TEST CONDITIONS /	測記	、條件				
Temperature / 溫度 :	(23	3 ± 2)°C		Relative Humidity / 相對濕肉	乏 :	(50 ± 25)%
Line Voltage / 電壓 :						

TEST SPECIFICATIONS / 測試規範

Calibration check

DATE OF TEST / 測試日期 : 10 October 2022

TEST RESULTS / 測試結果

The results apply to the particular unit-under-test only. The results do not exceed manufacturer's specification. The results are detailed in the subsequent page(s).

The test equipment used for calibration are traceable to National Standards via :

- The Government of The Hong Kong Special Administrative Region Standard & Calibration Laboratory

- Agilent Technologies / Keysight Technologies
- Fluke Everett Service Center, USA

Tested By 測試

AKLO

C K Lo Project Engineer

> K Q Lee Engineer

Certified By 核證 Date of Issue 簽發日期

:

13 October 2022

The test equipment used for calibration is traceable to the National Standards as specified in this certificate. This certificate shall not be reproduced except in full, without the prior written approval of this laboratory.

本證書所載按正用之測試器材均可溯源至國際標準。局部復印本證書需先獲本實驗所書面批准。



Sun Creation Engineering Limited

Calibration & Testing Laboratory

Certificate of Calibration 校正證書

Certificate No.: C225999 證書編號

- 1. The unit-under-test (UUT) was allowed to stabilize in the laboratory for over 12 hours, and switched on to warm up for over 10 minutes before the commencement of the test.
- 2. Self-calibration was performed before the test.
- 3. The results presented are the mean of 3 measurements at each calibration point.
- 4. Test equipment :

Equipment ID	Description	Certificate No.
CL280	40 MHz Arbitrary Waveform Generator	C220381
CL281	Multifunction Acoustic Calibrator	AV210017

- 5. Test procedure : MA101N.
- 6. Results :
- 6.1 Sound Pressure Level
- 6.1.1 Reference Sound Pressure Level

	UUT Setting			Applied	d Value	UUT	IEC 61672
Range	Function	Frequency	Time	Level	Freq.	Reading	Class 1 Spec.
(dB)		Weighting	Weighting	(dB)	(kHz)	(dB)	(dB)
30 - 130	LA	Α	Fast	94.00	1	94.4	± 1.1

6.1.2 Linearity

· · · · · ·	UU	Γ Setting		Applie	d Value	UUT
Range (dB)	Function	Frequency Weighting	Time Weighting	Level (dB)	Freq. (kHz)	Reading (dB)
30 - 130	LA	A	Fast	94.00	1	94.4 (Ref.)
				104.00		104.4
				114.00	Ĩ	114.4

IEC 61672 Class 1 Spec. : \pm 0.6 dB per 10 dB step and \pm 1.1 dB for overall different.

6.2 Time Weighting

	UUT Setting			Applied Value		UUT	IEC 61672
Range	Function	Frequency	Time	Level	Freq.	Reading	Class 1 Spec.
(dB)		Weighting	Weighting	(dB)	(kHz)	(dB)	(dB)
30 - 130	L _A	A	Fast	94.00	1	94.4	Ref.
			Slow			94.4	± 0.3

本證書所載校正用之測試器材均可溯源至國際標準。局部複印本證書需先獲本實驗所書面批准。

The test equipment used for calibration is traceable to the National Standards as specified in this certificate. This certificate shall not be reproduced except in full, without the prior written approval of this laboratory.



Sun Creation Engineering Limited

Calibration & Testing Laboratory

Certificate of Calibration 校正證書

Certificate No. : C225999 證書編號

6.3 Frequency Weighting

6.3.1 A-Weighting

UUT Setting		Applied Value		UUT	IEC 61672		
Range	Function	Frequency	Time	Level	Freq.	Reading	Class 1 Spec.
(dB)		Weighting	Weighting	(dB)		(dB)	(dB)
30 - 130	L _A	A	Fast	94.00	63 Hz	68.2	-26.2 ± 1.5
					125 Hz	78.2	-16.1 ± 1.5
					250 Hz	85.7	-8.6 ± 1.4
					500 Hz	91.2	-3.2 ± 1.4
					1 kHz	94.4	Ref.
					2 kHz	95.7	$+1.2 \pm 1.6$
					4 kHz	95.5	$+1.0 \pm 1.6$
					8 kHz	93.4	-1.1 (+2.1 ; -3.1)
					16 kHz	86.5	-6.6 (+3.5 ; -17.0)

6.3.2 C-Weighting

	UUT Setting			Applied Value		UUT	IEC 61672
Range	Function	Frequency	Time	Level	Freq.	Reading	Class 1 Spec.
(dB)		Weighting	Weighting	(dB)		(dB)	(dB)
30 - 130	L _C	С	Fast	94.00	63 Hz	93.6	-0.8 ± 1.5
					125 Hz	94.3	-0.2 ± 1.5
					250 Hz	94.4	0.0 ± 1.4
					500 Hz	94.5	0.0 ± 1.4
					l kHz	94.4	Ref.
					2 kHz	94.3	-0.2 ± 1.6
					4 kHz	93.6	-0.8 ± 1.6
					8 kHz	91.5	-3.0 (+2.1 ; -3.1)
					16 kHz	84.5	-8.5 (+3.5 ; -17.0)

The test equipment used for calibration is traceable to the National Standards as specified in this certificate. This certificate shall not be reproduced except in full, without the prior written approval of this laboratory.

本證書所載校正用之測試器材均可溯源至國際標準。局部復印本證書需先後本實驗所書面批准・



Sun Creation Engineering Limited

Calibration & Testing Laboratory

Certificate of Calibration 校正證書

Certificate No.: C225999 證書編號

Remarks : - UUT Microphone Model No. : UC-59 & S/N : 22018

- Mfr's Spec. : IEC 61672 Class 1

16 kHz : 104 dB : 1 kHz :	± 0.30 dB ± 0.20 dB ± 0.35 dB ± 0.45 dB ± 0.70 dB ± 0.10 dB (Ref. 94 dB) ± 0.10 dB (Ref. 94 dB)
------------------------------	---

- The uncertainties are for a confidence probability of not less than 95 %.

Note :

Only the original copy or the laboratory's certified true copy is valid.

The values given in this Certificate only relate to the values measured at the time of the test and any uncertainties quoted will not include allowance for the equipment long term drift, variations with environment changes, vibration and shock during transportation, overloading, mis-handling, or the capability of any other laboratory to repeat the measurement. Sun Creation Engineering Limited shall not be liable for any loss or damage resulting from the use of the equipment.

本證書所載校正用之測試器材均可溯源至國際標準。局部複印本證書需先獲本實驗所書面批准。

The test equipment used for calibration is traceable to the National Standards as specified in this certificate. This certificate shall not be reproduced except in full, without the prior written approval of this laboratory.

Appendix E. Status of Environmental Permits and Licenses

	Description	Permit/ Reference No.	Status	
EIAO	Environmental Permit	EP-489/2014	Approved on 7 Nov 2014	

Contract No.	Description	Location	Permit/ Reference No.	Status
3206	Notification of Construction Work under APCO	Works area of 3206	409237	Receipt acknowledged by EPD on 25 Oct 2016
	Registration as Chemical	Site office of 3206	WPN 5213- 951-Z4035-01	Completion of Registration on 18 Nov 2016
	Waste Producer	Works area of 3206	WPN 5213- 951-Z4035-02	Completion of Registration on 18 Nov 2016
Noise P (Genera	Construction Noise Permit (General Works)	Works Area of 3206	GW-RS0683- 22	Valid from 13 Aug 2022 to 30 Jan 2023
	Bill Account for disposal	Works area of 3206	A/C 7026398	Approval granted from EPD on 16 Nov 2016
Construc	Notification of Construction	Works area of 3302	484487	Receipt acknowledged by EPD on 20 Sep 2022
	Work under APCO	Staging area of 3302	479482	Receipt acknowledged by EPD on 6 May 2022
			485105	Receipt acknowledged by EPD on 7 Oct 2022
			479481	Receipt acknowledged by EPD on 6 May 2022
	Registration as Chemical Waste Producer	Works area of 3302	5296-951- C4331-01	Completion of Registration on 4 Jan 2019
	Discharge License under	Works area of 3302	WT00034539- 2019	Valid from 11 Mar 2020 to 31 Mar 2025
	WPCO	Works area of 3302	WT00034541- 2019	Valid from 14 Oct 2019 to 31 Oct 2024
	Bill Account for disposal	Works area of 3302	A/C 7032881	Approval granted from EPD on 8 Jan 2019
	Construction Noise Permit	Works area of 3302	GW-RS0242-22	Valid from 20 Apr 2022 to 19 Oct 2022
	(General Works)		GW-RS0841-22	Valid from 20 Oct 2022 to 19 Apr 2023
			GW-RS0427-22	Valid from 3 Jun 2022 to 2 Nov 2022
3303	Notification of Construction Work under APCO	Works area of 3303	483049	Receipt acknowledged by EPD on 11 Aug 2022
	Registration as Chemical Waste Producer	Works area of 3303	5213-951- S4174-01	Completion of Registration on 17 Jun 2019

Contract No.	Description	Location	Permit/ Reference No.	Status
	Discharge License under	Works area of 3303	WT00035689- 2020	Valid from 11 May 2020 to 31 May 2025
	WPCO	Works area of 3303	WT00036734- 2020	Valid from 1 Dec 2020 to 31 Dec 2025
	Bill Account for disposal	Works area of 3303	A/C 7034272	Approval granted from EPD on 10 Jun 2019
	Construction Noise Permit (General Works)	Works area of 3303 (Existing airport)	GW-RS0291-22	Valid from 16 May 2022 to 14 Nov 2022
			GW-RS0458-22	Valid from 8 Jun 2022 to 5 Dec 2022
		Works area of 3303 (Reclamation area)	GW-RS0805-22	Valid from 24 Sep 2022 to 19 Mar 2023
3305	Notification of Construction Work under APCO	Works area of 3305	460857	Receipt acknowledged by EPD on 12 Oct 2020
	Registration as Chemical Waste Producer	Works area of 3305	5213-951- A3024-01	Completion of Registration on 13 Nov 2020
	Bill Account for disposal	Works area of 3305	A/C 7035360	Approval granted from EPD on 9 Oct 2019
3306	Registration as Chemical Waste Producer	Works area of 3306	8335-951- C4434-01	Completion of Registration on 1 Apr 2020
	Bill Account for disposal	Works area of 3306	A/C 7035868	Approval granted from EPD on 27 Nov 2019
3307	Notification of Construction Work under APCO	Works area of 3307	454964	Receipt acknowledged by EPD on 6 Apr 2020
	Registration as Chemical Waste Producer	Works area of 3307	5211-951- P3379-01	Completion of Registration on 8 Jun 2020
	Discharge License under WPCO	Works area of 3307	WT00036926- 2020	Valid from 31 Dec 2020 to 31 Dec 2025
	Bill Account for disposal	Works area of 3307	A/C 7037129	Approval granted from EPD on 5 May 2020
	Construction Noise Permit (General Works)	Works area of 3307	GW-RS0586-22	Valid from 6 Aug 2022 to 5 Feb 2023
3308	Bill Account for disposal	Works area of 3308	A/C 7038988	Approval granted from EPD on 24 Nov 2020
3310	Notification of Construction Work under APCO	Works area of 3310	485057	Receipt acknowledged by EPD on 10 Dec 2021
	Registration as Chemical Waste Producer	Works area of 3310	5213-951- C4682-01	Completion of Registration on 21 Dec 2021
	Discharge License under WPCO	Works area of 3310	WT00039654- 2021	Valid from 31 Dec 2021 to 31 Dec 2026
	Bill Account for disposal	Works area of 3310	A/C 7042793	Approval granted from EPD on 4 Jan 2022

Contract No.	Description	Location	Permit/ Reference No.	Status
	Construction Noise Permit (General Works)	Works area of 3310 (Existing airport)	GW-RS0612-22	Valid from 29 Jul 2022 to 26 Jan 2023
		Works area of 3310 (Reclamation area)	GW-RS0731-22	Valid from 1 Sep 2022 to 28 Feb 2023
	Construction Noise Permit (Percussive Piling)	Works area of 3310 (Reclamation area)	PP-RS0017-22	Valid from 1 Oct 2022 to 31 Mar 2023
3402	Bill Account for disposal	Works area of 3402	A/C 7032577	Approval granted from EPD on 27 Nov 2018
3403	Notification of Construction	Works area of 3403	485039	Receipt acknowledged by EPD on 06 Oct 2022
	Work under APCO	Works area of 3403 (with Area 17 and Area 15)	475369	Receipt acknowledged by EPD on 28 Dec 2021
	Registration as Chemical Waste Producer	Works area of 3403	WPN 5213-951- S4218-01	Completion of Registration on 9 Jan 2020
	Discharge License under WPCO	Works area of 3403	WT00035841- 2020	Valid from 5 Jun 2020 to 30 Jun 2025 Approved variation on 9 Jun 2022
	Bill Account for disposal	Works area of 3403	A/C 7035267	Approval granted from EPD on 30 Sep 2019
	Construction Noise Permit (General Works)	Works area of 3403	GW-RS0655-22	Valid from 1 Sep 2022 to 28 Feb 2023
	Construction Noise Permit (Special Case)	Works area of 3403	GW-RS0659-22	Valid from 15 Aug 2022 to 30 Nov 2022
	Construction Noise Permit (Special Case)	Works area of 3403	GW-RS0801-22	Valid from 8 Oct 2022 to 30 Oct 2022
3404	Bill Account for disposal	Works area of 3404	A/C 7035158	Approval granted from EPD on 12 Sep 2019
3405	Notification of Construction Work under APCO	Works area of 3405	484926	Receipt acknowledged by EPD on 30 Sep 2022
	Registration as Chemical Waste Producer	Works area of 3405	WPN 5218-951- C4431-01	Completion of Registration on 12 Mar 2020
	Discharge License under WPCO	Works area of 3405	WT00037084- 2020	Valid from 17 Mar 2021 to 31 Mar 2026
	Bill Account for disposal	Works area of 3405	A/C 7036796	Approval granted from EPD on 20 Mar 2020
	Construction Noise Permit (General Works)	Works area of 3405	GW-RS0788-22	Valid from 24 Sep 2022 to 19 Mar 2023
3408	Notification of Construction Work under APCO	Works area of 3408	461958	Receipt acknowledged by EPD on 17 Nov 2020
	Registration as Chemical Waste Producer	Works area of 3408	WPN 5218-951- B2621-01	Completion of Registration on 16 Jul 2021

Contract No.	Description	Location	Permit/ Reference No.	Status
	Discharge License under WPCO	Works area of 3408	WT00038836- 2021	Valid from 27 Sep 2021 to 30 Sep 2026
	Bill Account for disposal	Works area of 3408	A/C 7039063	Approval granted from EPD on 2 Dec 2020
	Construction Noise Permit (General Works)	Works area of 3408	GW-RS0790-22	Valid from 24 Sep 2022 to 19 Mar 2023
3508	Notification of Construction	Works area of 3508	459017	Receipt acknowledged by EPD on 19 Aug 2020
	Work under APCO		459469	Receipt acknowledged by EPD on 4 Sep 2020
		Works area of 3508 (Area J)	467132	Receipt acknowledged by EPD on 3 May 2021
	Registration as Chemical Waste Producer	Works area of 3508	WPN-5218-951- G2898-01	Completion of Registration on 28 Sep 2020
	Discharge License under	Works area of 3508	WT00037209- 2020	Valid from 28 Jan 2022 to 31 Mar 2026
	WPCO		WT00037523- 2021	Valid from 24 Aug 2022 to 30 Apr 2026
			WT00037225- 2020	Valid from 11 Jan 2022 to 30 Apr 2026
			WT00037549- 2021	Valid from 1 Apr 2021 to 30 Apr 2026
	Bill Account for disposal	Works area of 3508	7038224	Approval granted from EPD on 8 Sep 2020
	Construction Noise Permit	Works area of 3508	GW-RS0525-22	Valid from 8 Jul 2022 to 5 Jan 2023
	(General Works)	Works area of 3508	GW-RS0759-22	Valid from 17 Sep 2022 to 16 Mar 2023
		Works area of 3508	GW-RS0527-22	Valid from 8 Jul 2022 to 1 Jan 2023
	Construction Noise Permit	Works area of 3508	GW-RS0486-22	Valid from 23 Jun 2022 to 5 Oct 2022
	(Special Case)	Works area of 3508	GW-RS0824-22	Valid from 2 Oct 2022 to 27 Nov 2022
		Works area of 3508	GW-RS0831-22	Valid from 12 Oct 2022 to 9 Apr 2023
		Works area of 3508	GW-RS0844-22	Valid from 14 Oct 2022 to 31 Mar 2023
3601	Notification of Construction Work under APCO	Works area of 3601	451762	Receipt acknowledged by EPD on 10 Dec 2019
	Registration as Chemical Waste Producer	Works area of 3601	WPN 7119-951- C4421-01	Completion of Registration on 9 Jan 2020
	Bill Account for disposal	Works area of 3601	A/C 7029991	Approval granted from EPD on 1 Feb 2018
	Construction Noise Permit (General Works)	Works area of 3601	GW-RS0370-22	Valid from 1 Jun 2022 to 30 Nov 2022
3602	Notification of Construction	Works area of 3602	421278	Receipt acknowledged by EPD on 18 Sep 2017

Contract No.	Description	Location	Permit/ Reference No.	Status
	Work under APCO			
	Registration as Chemical Waste	Works area of 3602	WPN 5296-951- N2673-01	Completion of Registration on 9 Oct 2017
	Producer	Site office of 3602	WPN 5296-951- N2673-02	Completion of Registration on 11 Dec 2017
	Bill Account for disposal	Works area of 3602	A/C 7028942	Approval granted from EPD on 6 Oc 2017
	Construction Noise Permit (General Works)	Works area of 3602	GW-RS0766-22	Valid from 28 Sep 2022 to 27 Mar 2023
3603	Notification of Construction Work under APCO	Site office of 3603	433604	Receipt acknowledged by EPD on 16 May 2018
	Registration as Chemical Waste	Site office of 3603	5296-951- S4069-01	Completion of Registration on 22 Jar 2018
	Producer	Test Loop Site of 3603	8334-512- S4273-01	Completion of Registration on 17 Sep 2020
	Bill Account for disposal	Works area of 3603	A/C 7030002	Approval granted from EPD on 1 Fel 2018
	Construction Noise Permit (General Works)	Works area of 3603	GW-RS0335-22	Valid from 24 May 2022 to 23 Nov 2022
3721	Notification of Construction Work under APCO	Works area of 3721	448657	Receipt acknowledged by EPD on 0: Sep 2019
	Registration as Chemical Waste Producer	Works area of 3721	WPN 5218-951- C4412-01	Completion of Registration on 9 De 2019
	Bill Account for disposal	Works area of 3721	A/C 7035234	Approval granted from EPD on 25 Sep 2019
	Construction	Works area of	GW-RS0436-22	Valid from 10 Jun 2022 to 10 Nov 2022
	Noise Permit (General Works)	3721	GW-RS0877-22	Valid from 23 Oct 2022 to 21 Feb 2023
3723	Notification of Construction	3723A	464440	Receipt acknowledged by EPD on 9 Fel 2021
	Work under APCO	3723B	464444	Receipt acknowledged by EPD on 9 Fel 2021
	Registration as Chemical Waste Producer	3723A	WPN 5218-951- T3920-01	Completion of Registration on 9 Feb 202
		3723B	WPN 5218-951- T3921-01	Completion of Registration on 9 Feb 202
	Discharge License under WPCO	Works area of 3723A & 3723B	WT00039451- 2021	Valid from 28 Oct 2021 to 31 Oct 2023
	Bill Account for disposal	Works area of 3723A	A/C 7039755	Approval granted from EPD on 24 Fel 2021
		Works area of 3723B	A/C 7039754	Approval granted from EPD on 24 Fel 2021
3728	Registration as Chemical Waste Producer	Works area of 3728	WPN 5111-951- S3467-03	Completion of Registration on 7 May 2021
	Discharge License under WPCO	Works area of 3728	WT00037809- 2021	Valid from 27 Jul 2021 to 31 Jul 2026

Contract No.	Description	Location	Permit/ Reference No.	Status
	Bill Account for disposal	Works area of 3728	A/C 7039409	Approval granted from EPD on 22 Jar 2021
3733	Notification of Construction Work under APCO	Works area of 3733	472772	Receipt acknowledged by EPD on 18 Oct 2021
	Registration as Chemical Waste Producer	Works area of 3733	474728	Receipt acknowledged by EPD on 9 Dec 2021
	Bill Account for disposal	Works area of 3733	7041945	Approval granted from EPD on 21 Oc 2021
	Construction Noise Permit (General Works)	Works area of 3733	GW-RS0440-22	Valid from 10 Jun 2022 to 9 Dec 2022
3801	Notification of Construction	Works area of 3801	451991	Receipt acknowledged by EPD on 18 Dec 2019
	Work under APCO		477839	Receipt acknowledged by EPD on 21 Mai 2022
		Stockpiling area of 3801	454269	Receipt acknowledged by EPD on 12 Mar 2020
	Registration as Chemical Waste Producer	Works area of 3801	WPN 5296-951- C1169-53	Completion of Registration on 14 Aug 2018
	Discharge License under	Works area of 3801	WT00041429- 2022	Valid from 16 Aug 2022 to 31 Aug 2027
	WPCO	Stockpiling area of 3801	WT00037354- 2021	Valid from 8 Mar 2021 to 31 Mar 2026
	Bill Account for disposal	Works area of 3801	A/C 7028254	Approval granted from EPD on 3 Jul 2017
	Construction Noise Permit (General Works)	Works area of 3801	GW-RS0744-22	Valid from 4 Sep 2022 to 28 Feb 2023
3802	Notification of Construction Work under APCO	Works area of 3802	458122	Receipt acknowledged by EPD on 14 Ju 2020
	Registration as Chemical Waste	Works area of 3802	WPN 5218-951- G2895-01	Completion of Registration on 28 Aug 2020
	Producer	Works area of 3802 (Existing Airport)	WPN 5218-951- G2945-01	Completion of Registration on 29 Sep 2020
	Discharge License under	Works area of 3802	WT00037032- 2020	Valid from 25 May 2021 to 31 May 2026
	WPCO	Works area of 3802 (Existing	WT00039092- 2021	Valid from 30 Nov 2021 to 31 Nov 2026
		Airport)	WT00041807- 2022	Valid from 3 Oct 2022 to 31 Oct 2027
	Bill Account for disposal	Works area of 3802	A/C 7037575	Approval granted from EPD on 15 Jur 2020
	Construction Noise Permit	Works area of 3802	GW-RS0778-22	Valid from 24 Sep 2022 to 19 Mar 2023
	(General Works)	Works area of 3802 (Ventilation Building)	GW-RS0587-22	Valid from 18 Jul 2022 to 17 Jan 2023
		Works area of 3802	GW-RS0592-22	Valid from 21 Jul 2022 to 17 Jan 2023
3901A	Notification of Construction	Works area of 3901A	466883	Receipt acknowledged by EPD on 26 Ap 2021

Contract No.	Description	Location	Permit/ Reference No.	Status
	Work under APCO			
	Air Pollution Control (Furnaces, Ovens and Chimneys) (Installation and Alteration) Regulations	Works area of 3901A	EP/RS/0000443 053	Approval granted on 11 Dec 2020
	Specified Process license under APCO	Works area of 3901A	L-3-261(1)	Valid from 14 Sep 2020 to 13 Sep 2024
	Landfill Disposal of Waste Concrete from Batching Plant	Works area of 3901A	EP195/01/18	Valid from 20 June 2022 to 19 March 2023
	Registration as Chemical Waste Producer	Works area of 3901A	WPN 5218-951- K3400-01	Completion of Registration on 17 Jul 2020
	Bill Account for disposal	Works area of 3901A	A/C 7037889	Approval granted from EPD on 20 Jul 2020
	Construction Noise Permit (General Works)	Works area of 3901A	GW-RS0517-22	Valid from 5 Aug 2022 to 4 Feb 2023
3901B	Notification of Construction Work under APCO	Works area of 3901B	466885	Receipt acknowledged by EPD on 26 Apr 2021
	Air Pollution Control (Furnaces, Ovens and Chimneys) (Installation and Alteration) Regulations	Works area of 3901B	EP/RS/0000438 488	Approval granted on 26 Jun 2020
	Specified Process license under APCO	Works area of 3901B	L-3-262(1)	Valid from 17 Nov 2020 to 16 Nov 2024
	Registration as Chemical Waste Producer	Works area of 3901B	WPN 5218-951- G2880-01	Completion of Registration on 17 Jan 2020
	Bill Account for disposal	Works area of 3901B	A/C 7032417	Approval granted from EPD on 13 Nov 2018
	Construction Noise Permit (General Works)	Works area of 3901B	GW-RS0552-22	Valid from 5 Aug 2022 to 4 Feb 2023
3913	Specified Process license under APCO	Works area of 3913	a of L-15-040 (1) Valid from 29 Mar 2021 to 2	Valid from 29 Mar 2021 to 28 Mar 2025
	Registration as Chemical Waste Producer	Works area of 3913	5213-951- S4405-01	Completion of Registration on 22 Jul 2022
	Bill Account for disposal	Works area of 3913	A/C 7044632	Approval granted from EPD on 18 Aug 2022
	Construction Noise Permit (General Works)	Works area of 3913	GW-RS0799-22	Valid from 24 Sep 2022 to 19 Mar 2023

Appendix F. Cumulative Statistics on Exceedances, Environmental Complaints, Notification of Summons and Status of Prosecutions

Statistics for Exceedances for 1-hour TSP, Noise, Water, Waste, CWD Monitoring

		Total no. recorded in the reporting period	Total no. recorded since the project commenced
1-hr TSP	Action	0	0
	Limit	0	0
Noise	Action	0	0
	Limit	0	0
Water	Action	0	0
	Limit	0	0
Waste	Action	0	1
	Limit	0	0
CWD	Action	0	0
	Limit	0	0

Remark: Exceedances, which are not project related, are not shown in this table.

Statistics for Complaints, Notifications of Summons and Prosecutions

Reporting Period	Cumulative Statistics			
	Complaints	Notifications of Summons	Prosecutions	
This reporting period	1	0	0	
From 28 December 2015 to end of the reporting period	56	2	2	